REPUBLIC OF KENYA



THE INDEPENDENT ELECTORAL AND BOUNDARIES COMMISSION

PRELIMINARY REPORT ON THE FIRST

REVIEW RELATING TO THE

DELIMITATION OF BOUNDARIES OF

CONSTITUENCIES AND WARDS

9TH JANUARY 2012

CHAPTER	RONE	8
BACKGRO	OUND INFORMATION	8
1.1.	Introduction	8
1.2.	System and Criteria in Delimitation	9
1.3.	Objective	9
1.4.	Procedure	9
1.5.	Boundary Delimitation In Kenya: Historical Perspective1	1
1.5.1 A	An Overview of Boundary Delimitation in Kenya1	1
CHAPTER	R TWO	4
LEGAL FF	AMEWORK FOR THE DELIMITATION OF BOUNDARIES1	4
2.1	Introduction1	4
2.3	The Constitution of Kenya, 20101	5
2.4	Article 89 of the Constitution1	5
2.5	The Fifth Schedule of the IEBC Act, 20111	6
2.6	Review of IEBC Boundaries Report1	7
2.7	Public Sensitization1	7
CHAPTER	3 THREE	9
REVIEW	OF INTERIM INDEPENDENT BOUNDARIES REVIEW COMMISSION REPORT1	9
3.1	Introduction1	9
3.2	Consultations with Stakeholders and the Public1	9
3.3	Determination of Population Quota by the IIBRC2	0
3.4	Data for Population for Constituencies as stipulated by IIBRC2	5
3.5	Protected Constituencies under Article 262 Section, 27(4) of the Constitution	7
CHAPTER	? FOUR	9
	RESENTATIONS, IIBRC PROPOSALS ON DELIMITATION OF CONSTITUENCIES AND EMERGING	9
4.1	Introduction	9
4.2	General Views on the IIBRC Report	9
4.3	Public Views, IIBRC Proposals on Constituency Boundaries and Emerging Issues	
4.3.1	Nairobi County	
4.3.2	, Mombasa County	
	·	

CONTENTS

4.3.3	Kwale County	40
4.3.4	Kilifi County	41
4.3.5	Tana River County	45
4.3.6	Lamu County	47
4.3.7	Taita Taveta County	
4.3.8	Garissa County	51
4.3.9	Wajir County	55
4.3.10	Mandera County	59
4.3.11	Marsabit County	62
4.3.12	Isiolo County	65
4.3.13	Meru County	67
4.3.14	Tharaka Nithi	72
4.3.15	Embu County	74
4.3.16	Kitui County	76
4.3.17	Machakos County	79
4.3.18	Makueni County	81
4.3.19	Nyandarua County	
4.3.20	Nyeri County	87
4.3.21	Kirinyaga County	90
4.3.22	Murang'a County	93
4.3.23	Kiambu County	97
4.3.24	Turkana County	
4.3.25	West Pokot County	
4.3.26	Samburu County	
4.3.27	Trans Nzoia County	
4.3.28	Uasin Gishu County	110
4.3.29	Elgeyo Marakwet County	112
4.3.30	Nandi County	114
4.3.31	Baringo County	117
4.3.32	Laikipia County	
4.3.33	Nakuru County	
4.3.34	Narok County	

4.3.35	Kajiado County	132
4.3.36	Bomet County	135
4.3.37	Kericho County	137
4.3.38	Kakamega County	139
4.3.39	Vihiga County	144
4.3.40	Bungoma County	146
4.3.41	Busia County	150
4.3.45	Migori County	163
4.3.46	Kisii County	167
4.3.47	Nyamira County	171
CHAPTER	FIVE	175
PROPOSA	LS ON DELIMTATIONS OF COUNTY ASSEMBLYWARDS	175
5.1	Introduction	175
CHAPTER	SIX	326
PROPOSA	ILS & WAYFORWARD	326
6.1	Introduction	326
6.2	Methodology and criteria for boundary delimitation	326
6.3	Applicable Framework	326
6.4	Work Plan	327
6.5	Communications to the public	

Foreword

The legal framework for elections requires objective drawing of electoral unit boundaries to achieve the principle of equal weight to each vote. To the greatest degree, this principle is aimed at ensuring effective representation and a translation of the will of the electorate into a representative government. It should be noted that the ideal international standards for delimitation is the equality of voting power for each vote so as to provide effective representation. Thus, boundary delimitation by its very nature is intended to produce the result of effective representation.

Indeed Article 89(1) of the Constitution of Kenya 2010 states clearly the number of constituencies that are supposed to be in place - maximum of two hundred and ninety (290). Further, the Constitution stipulates the criteria and procedures that need to be applied in the delimitation of boundaries and which notably shall be undertaken at intervals of not less than eight years and not more than twelve years. This has to be completed at least twelve months before a general election.

It is therefore worth noting that pursuant to the provisions made in the Constitution of Kenya 2010, the Independent Electoral and Boundaries Commission (IEBC) has been mandated to carry out boundary delimitation of constituencies and wards. But this does not extend into the first review of the boundaries of constituency and wards. It should be acknowledged that the Interim Independent Boundaries Review Commission (IIBRC) did the first review of boundaries. IIBRC did its work and submitted its report to the Parliamentary Committee on Justice and Legal Affairs (JLA) which prepared its report and submitted to Parliament for adoption.

According to the Fifth Schedule of the IEBC Act 2011, IEBC is mandated to 'resolve all issues arising from the first review relating to the delimitation of boundaries of constituencies and wards and publish its final report within a period of four months of the date of its appointment. It is predetermined that the Commission shall, in addressing the issues arising out of the first review:-

- a) Use as its primary reference material, the report of the former boundaries commission on the first review as adopted by Parliament; and
- b) Use as its secondary reference material the report of the Parliamentary committee on the report of the former Boundaries Commission.

The issues arising out of the first review are -

- (a) re-distribution of such wards or administrative units in the affected constituencies as may be appropriate;
- (b) subject to the Constitution, addressing issues of new constituencies falling outside the population quota as provided for by Article 89(6) of the Constitution but at the same time ensuring that such a process shall –
 - take into account the provisions of Article 89(7)(b) of the Constitution that requires progressive efforts and not instant demographic equality of all towards attaining the population quota in each constituency and ward for the purposes of the first review;
 - (ii) not be subject to new definitions of cities, urban areas and sparsely populated areas or to new population figures;
 - (iii) be subject to the use of enumerated national census figures and not projected figures.
- (c) addressing the issue of progressively advancing towards the population quota in protected constituencies in relation to neighboring constituencies where appropriate.

While recognizing the provisions of the Constitution to redefine boundaries to accommodate other interests in the electoral sphere, it is important to note that any

review of constituency boundaries is political in nature and is attached to highly competitive and emotive political issues. This means that it requires clarity and clear criteria and procedure commensurate to the electoral dynamics of the country. There is need for transparency, accuracy, objectivity and patriotism in presentations anticipated towards the process of resolving issues arising from the first review. Similarly, it requires that a middle ground be struck to achieve a win-win-situation.

Thus, in line with the IEBC Act, the Commission has prepared this Preliminary Report outlining the proposed delimitation of constituencies and wards and specific geographical and demographic details and hereby avail it to the general public for a period of twenty-one days and invite representations from the public on the proposals hereto. The public presentations and recommendations will be reviewed within fourteen days after receipt and the Commission will submit a Revised Report to Parliament for deliberation. Consequently, the Commission will consider the resolutions of Parliament and prepare a Final Report for publication in the Kenya Gazette.

We must recognize that achieving the ideal and optimum population quota for our electoral units is not an instant achievement. The First Review and the exercise of addressing issues arising thereof is a process towards addressing gross disparities in the voting populations of different electoral units. It is indeed a step closer towards ensuring that the fundamental principle of the equality of the vote is attained. I therefore urge fellow Kenyans to read and understand the Preliminary Report in order to effectively engage in the process.

Ahmed Issack Hassan, EBS <u>CHAIRMAN</u>

CHAPTER ONE

BACKGROUND INFORMATION

1.1. Introduction

The Constitution of Kenya, 2010, Article 89 gives the Independent Electoral and Boundaries Commission (IEBC) the mandate of creating and delimiting constituencies and wards. This has to be done at intervals of not less than eight and not more than twelve years. Additionally, the Constitution in Article 89 (5) spells out the criteria to be used in boundary delimitation as well as the maximum number of constituencies (Article 89 (1)). The IEBC Act, 2011 limits the IEBC to resolve issues arising from the first review and to use Interim Independet Boundaries Commission (IIBRC) Report as its primary reference material and Parliamentary Committee Report as its secondary reference material.

The delimitation of boundaries of constituencies and wards under the Constitution of Kenya Amendment Act 2008, Section 41C was a mandate of the Interim Independent Boundaries Review Commission IIBRC which was specifically responsible for:

- a) making recommendations to Parliament on delimitation of constituencies and local authority electoral units and optimal number of constituencies on the basis of equality of votes taking into account –
 - i. density of population and in particular the need to ensure adequate represention of urban and sparserly-populated rural areas;
 - ii. population trends;
 - iii. means of communication;
 - iv. geographical features and community of interst; and
 - v. community interests
- b) making recommendations to Parliament on administrative on boundaries, including the fixing, reviewing and variation of boundaries of districts and other units; and
- c) the performance of such other function as may be prescribed by Parliament.

The IIBRC conducted the first review and submitted its report to the Parliamentary Departmental Committee on Justice and Legal Affairs (JLA). Following the presentations of the JLA Report to Parliament, the IIBRC Report was adopted but there were several outstanding issues raised by the Public and Members of Parliament. It is as a result of these issues that the IIBRC mandate was widely perceived as not complete, hence the requirement that IEBC addresses issues and concerns emerging from their Report.

1.2. System and Criteria in Delimitation

An appropriate system and criteria require that internationally accepted standards and procedures be used in the boundary delimitation process. The accepted standards have to take into consideration political, economic, social and other factors within a given country. Notwithstanding this, there is need for openness, accuracy, objectivity and patriotism in presentations anticipated towards the process of boundary delimitation. Based on the legal framework predetermined in the Constitution (2010) and the IEBC Act 2011, the resolution of issues arising from the first review have to be completed in the shortest time possible (120 days according to the statutory timelines). This should include proposals made to the public on the 290 Constituencies provided in the Constitution.

It is important to note that any constituency boundary review process is political in nature and is attached to highly competitive and emotive political issues. This means that, in undertaking to resolve the arising issues, it requires clarity, criteria and procedure commensurate to the electoral dynamics of the country. In the case of IEBC resolution of arising issues, the Constitution and the IEBC Act 2011 provide for the criteria and procedures to be followed. Similarly, it requires that a middle ground be reached through a win-win-situation.

1.3. Objective

The main objective of the *IEBC Preliminary Report On the First Review Relating to the Delimitation of Boundaries of Constitutencies and Wards (hereinafter referred to as The Preliminary Report):* is to provide information to the public on outstanding issues emerging from the IIBRC Report as well as reactions from the Parliamentary Committee on JLA Report. This is aimed at eliciting debate on presentations and proposals contained in the Report. The information gathered will be analyzed and used to delimit the required constituencies as stipulated in the Constitution.

1.4. Procedure

The *Preliminary Report:* is based on the analysis of the outstanding issues derived from the primary and secondary reference materials as provided for in the IEBC Act, 2011. The Primary document reviewed is the IIBRC Report submitted to the Parliamentary Departmental Committee on Justice and Legal Affairs dated 27th November, 2010 while the Secondary reference materials is

the Report of the Departmental Committee on Justice and Legal affairs as presented to the Parliament on 16th December, 2010. The Report included the following annexes:

- Committee minutes (JLA 1);
- Arising Issues (JLA 2);
- Draft Independent Electoral and Boundaries Commission's Bill 2010 (JLA 3);
- Presentation by the Hon. Andrew Ligale in Mombasa (JLA 4);
- Presentation on Constitution Methodology (JLA 5);
- Views of dissenting Commissioners (JLA 6);
- Draft Gazzette Notice and Court Ruling by Justice Musinga JLA 7;
- Written Submissions JLA 9;

Other documents analyzed include:

- The Constitution of Kenya Amendment Act of 2008, that created and mandated IIBRC to carry out the delimitation of constituencies and ward boundaries herein referred as the review;
- The Constitution of Kenya, 2010;
- Presentation to Members of Parliament (6th December, 2010) by Professeur F.W.O Aduol;
- Delimitation of Electoral Units: A critique of the process and product of IIBRC by Sakaja Johnson;
- Independent Electoral Boundaries Commission Act, 2011;
- Delimitation of Electoral Units: Background, Outstanding Issues and Way forward. Presentation made to IEBC 21st November, 2011 by Sakaja Johnson;
- IIBRC Public hearings Verbatim Reports;
- Memoranda presented by the Public to the IIBRC during public hearings and visits.

1.5. Boundary Delimitation In Kenya: Historical Perspective

The delimitation of boundaries of constituencies and wards is not a new phenomenon in the Kenyan history. Delimitation of boundaries was started by colonial authorities in 1962 when the Royal Commission was created to go round the country and carry out an inquiry into electoral and administrative boundaries. The Royal Commission held consultations with leaders at different levels including influential tribal leaders and chiefs.

1.5.1 An Overview of Boundary Delimitation in Kenya

The country's Constitution provided for the delimitation of constituencies so as to facilitate the conduct of elections in independent Kenya (Section 40 of the Constitution of Kenya, 1963). At that time, the determination of electoral units in Kenya started with creation of 117 Constituencies based on a clearly established principle that all constituencies contain as nearly as possible an equal number of inhabitants. The Constitution provided that no constituency was to form part or more than one administrative unit; or of both the Nairobi area and a region.

Towards the delimitation of boundaries, the Commission also took into account the following:

- (a) population density and in particular, the need to ensure adequate representation of urban and sparsely-populated rural areas;
- (b) means of communication;
- (c) geographical features;
- (d) community of interest; and
- (e) boundaries of existing administrative areas.

The Constitutional amendments of 1964 and 1966 resulted in the abolition of the seven regional assemblies and the Senate. The House of Representatives was renamed the National Assembly with 158 Parliamentary Constituencies consisting of the initial 117 plus 41 newly created constituencies following the abolition of the senate. In 1986, Parliament raised the number of constituencies from 158 to 188.

The Electoral Commission of Kenya (ECK) established in 1992, published through a Gazette Order the names and boundaries of these constituencies. In 1996, the ECK reviewed the boundaries and names of constituencies and raised the number from 188 to a maximum of 210 as provided under the previous Constitution. Following the disputed results of the Presidential elections in 2007, a National Accord Implementation Committee (NAIC) was established. NAIC recommended a review of the electoral process in Kenya, which led to the establishment of the Independent Review Commission (IREC), popularly known as the Kriegler Commission. The IREC in turn recommended a review of the entire constitutional and legal framework in line with the political and legal aspirations of Kenyans. A major impact of the IREC recommendations was the amendment of Section 41 of the 1963 Constitution by Parliament in 2008, resulting in the disbandment of the ECK and the creation of the Interim Independent Electoral Commission-IIEC (Section 41A), and the Interim Independent Boundaries Review Commission-IBRC (Section 41B).

The Constitution of Kenya, 2010 provides for the IEBC to assume the mandate of the defunct IIBRC as the successor body.

- (a) In this regard, the IEBC has responsibility for the delimitation of constituencies and wards [Constitution of Kenya, 2010 Article 88 (4)(c)].
- (b) The IEBC Act provides for the IEBC to resolve all issues relating to the delimitation of boundaries of constituencies and wards. It further binds the Commission to employ the Report of the IIBRC as its primary reference material [Paragraphs 1 and 2(1)(a) of the Fifth Schedule of IEBC Act].
- (c) The Act also requires that the Report of the Parliamentary Committee on JLA on the former IIBRC be used by IEBC as secondary reference material in resolving issues relating to delimitation of boundaries.

In the light of the foregoing, the Report of the Parliamentary Committee on JLA sets the Agenda for the IEBC in completing the outstanding work of the IIBRC.

This Report is divided into six chapters –

- (a) Chapter One presents background information and an overview from a historical perspective on boundary delimitation in Kenya;
- (b) Chapter Two outlines the legal framework governing the delimitation of boundaries of Constituencies and wards;

- (c) Chapter Three is a review of the IIBRC boundary delimitation Report;
- (d) Chapter Four presents an analysis of public presentations, IIBRC proposals on delimitation of constituencies and emerging issues;
- (e) Chapter Five covers proposals on delimataion of county assembly wards;
- (f) Chapter Six outlines the framework on public presentations and public consultation forums, within 21 days from the date of publication of this Report.

CHAPTER TWO

LEGAL FRAMEWORK FOR THE DELIMITATION OF BOUNDARIES

2.1 Introduction

Any boundary delimitation process has to be guided by a legal frame work. International standards dictate that such a legal framework should determine how constituencies or the electoral units are defined and drawn. The legal framework regulating drawing of boundaries for electoral units is expected to address:

- a) The frequency of such determination;
- b) The criteria for such determination;
- c) The degree of public participation in the process;
- d) The respective roles of the legislature, judiciary and executive in the process;
- e) The ultimate authority for the final determination of the electoral units.

The 1963 Constitution of Kenya (1963) provided guidance for boundary delimitation. The Constitution of Kenya (Amendment) Act 2008 mandated IIBRC to make recommendations to Parliament on the delimitation of boundaries for constituencies and local authority electoral units. The Constitution of Kenya, 2010 and the Fifth Schedule of the IEBC Act, 2011 provides the criteria for delimitation of constituencies and wards.

2.2 The Constitution of Kenya (Amendment) Act, 2008

The Constitution of Kenya (Amendment Act), 2008 that established IIEC and IIBRC gave the two bodies different mandates. Whereas IIEC was mandated to reform the electoral process, the IIBRC was mandated to:-

- a) make recommendations to Parliament on the delimitation of constituencies and Local authority electoral units and the optimal number of constituencies on the basis of equality of votes;
- b) make recommendations to Parliament on administrative boundaries, including the fixing, reviewing and variation of boundaries of districts and other units; and
- c) perform such functions as may be prescribed by Parliament.

2.3 The Constitution of Kenya, 2010.

The promulgation of the Constitution of Kenya, 2010 provided for the continuation of the functions of IIBRC in accordance with terms of section 41B and 41C of the former Constitution but was restricted from determining the boundaries of counties established under the new Constitution. The Commission was to:-

- a) determine the boundaries of constituencies and wards using the Criteria mentioned in the Constitution (2010);
- b) observe the requirements of Article 89(2) of the Constitution (2010); and
- c) ensure that the first review of constituencies undertaken under the new Constitution (2010) shall not result in the loss of a constituency existing on the effective date.

2.4 Article 89 of the Constitution.

Article 89(1) of the Constitution of Kenya, 2010 sets the maximum number of constituencies at two hundred and ninety (290). Further, the Constitution stipulates the procedures that need to be applied in the delimitation of boundaries and which notably shall be undertaken at intervals of not less than eight years and not more than twelve years. This has to be completed at least twelve months before a general election.

Article 89(5) of the Constitution stipulates the criteria to be applied in the boundary delimitation process. It provides that the "boundaries of each constituency shall be such that the number of inhabitants in the constituency is as nearly as possible equal to the population quota". The Constitution further provides that this number may be greater or lesser than the population quota only by a margin of -

- a) not more than forty per cent (40%) for cities and sparsely populated areas; and
- b) thirty percent (30%) for other areas

In determining the number of inhabitants, IEBC is expected to take into account:

- a) geographical features and urban centres;
- b) community interest, economic and cultural ties; and

c) means of communication.

The Commission shall progressively work towards ensuring that the number of inhabitants in each constituency and ward is as nearly as possible equal to the population quota (and in so doing consult all interested parties.) (Article 89 (7)(b) and Paragrpah 2(c) of the Fifth Schedule of the IEBC Act.

2.5 The Fifth Schedule of the IEBC Act, 2011

The provision regulating the completion by the IEBC of the First Review are set out in the Fifth Schedule of the Act. The IEBC is enjoined by the Act to "*resolve all the issues arising out of the first review relating to the delimitation of boundaries of constituencies and wards and publish its final report within the period of four months from the date of its appointment under this Act.*" The Act lists the issues arising out of the first review as:

- a) re-distribute such wards or administrative units in the affected constituencies as may be appropriate;
- b) subject to the Constitution, addressing issues of new constituencies falling outside the population quota as provided for by Article 89(6) of the Constitution, but at the same time ensure that such a process shall –
 - (i) take into account the privisions of Article 89(7)(b) of the Constitution that requires progressive efforts and not instant demographic equality of all towards attining the population quota in each constituency and ward for the purposes of the first review;
 - (ii) not be subject to definitions of urban areas, cities or sparsely populated areas or to population figures;
 - (iii) be subject to the use of enumerated national census figures and not projected figures.
- c) address the issues of progressively advancing towards population quota in protected constituencies in relation to neighbouring constituencies where appropriate.

In addressing the issues arising out of the first review, IEBC is restricted by the IEBC Act and Paragraph 29(1) of the Fifth Schedule to -

- a) use as its primary reference material, the report of the former boundaries commission (IIBRC) on the first review as adopted by Parliament; and
- b) use as its secondary reference material the report of the Parliamentary committee on the report of the former Boundaries Commission (IIBRC).

Pursuant to the provisions of the IEBC Act the Commission shall:

- a) prepare and publish a preliminary report outlining the proposed delimitation of boundaries of constituencies and wards, outlining specific geographical and demographical details;
- b) avail the report to the general public for a period of twenty-one days and invite representations from the public on the proposals;
- c) review the public representations received within fourteen days after receipt of recommendations;
- d) forward the revised report to Parliament; and
- e) consider views received from the national assembly and revise accordingly before final print for publication in the Kenya Gazette.

2.6 Review of IEBC Boundaries Report

Article 89(10) of the Constitution and paragraph 4 of the Fifth Schedule of the IEBC Act, 2011 provides for any person dissatisfied with the outcome of the Final Report of the Commission on Boundaries Delimitation to apply to the High Court for review of the Commission decision.

"An application for the review of a decision made under this Article (Article 89 of the Constitution) shall be filed within thirty days of the publication of the decision in the Gazette and shall be heard and determined within three months of the date on which it is filed."

2.7 Public Sensitization

The principle of public particiation and involvement is a running thread in the Constitution and the Commission is required by the IEBC Act to observe the principle of public participation and consultation with stakeholders in its processes. Paragraph 6 of the Fifth Schedule of the IEBC Act requires the Commission to conduct public sensitization on the proposed boundaries for a period of thirty days.

CHAPTER THREE

REVIEW OF INTERIM INDEPENDENT BOUNDARIES REVIEW COMMISSION REPORT

3.1 Introduction

The IIBRC presented a report titled "Delimitation of Constituencies and Recommendations on Local Authority Electoral Units and Administrative Boundaries for Districts and other Units" addressed to the President, the Prime Minister and the Speaker of the National Assembly dated 27th November, 2010. After the Report was presented to the Parliamentary Committee on Justice and Legal Affairs and Parliament it elicited intense public debate. Some Kenyans were in support of the Report while others were opposed to some recommendations in the Report. However, not all Kenyans had a chance to read the IIBRC report and make their own views known.

3.2 Consultations with Stakeholders and the Public

From the Report it is evident that IIBRC held consultations and public hearings with stakeholders throughout the country as per its mandate. This was done between 1st February and 14th May, 2010. A total of one hundred and seventy (170) out of two hundred and ten (210) MPs attended the public hearings including the Prime Minister and the two Deputy Prime Ministers. Many Councillors and opinion leaders from all spheres of society also attended the hearings. The hearings were characterized by oral and written submissions. After 14th May 2010, the IIBRC continued to receive memoranda and held hearings with interested parties. All the leaders and senior public officials not only attended the meetings to give their views but also to listened to views of the public on boundaries delimitation. Eight (8) Provincial visits were held during which thousands of people attended. In addition, there were one hundred and six (106) public hearings in which a total of 20,726 members of the public attended. During these hearings, 2,646 persons gave oral submissions to the Commission.

3.3 Determination of Population Quota by the IIBRC

In embarking on the delimitation process IIBRC was guided by the provisions in the Constitution of Kenya 2010, Article 89 and the 2009 Census data. IIBRC calculated the population quota based on a definition provided in Article 89(12) of the Constitution (2010).

National population = 38,610,097

- a) Population Quota = $\frac{38,610,097}{290}$ = 133,138.26
- b) 40% greater than population quota for cities = 186,393.6
- c) 30% greater than population quota for other areas = 173,079.4
- d) 30% less than population quota for other areas = 93,196.6
- e) 40% less than population quota for sparsely populated areas = 79,882.8

I. Nairobi Province Population = 3,138,369

No. of constituencies for Nairobi (40% limit) = 3,138,369 = 16.84 = 17186,393 No. of existing constituencies = 8 No. of additional constituencies = 17 - 8 = 9

Coast Province Population = 3,325,307

II.

No. of constituencies for Coast = 3,325,307 = 24.98 = 25133,138

No. of existing constituencies = 21No. of additional constituencies = 25 - 21 = 4

III. North Eastern Province Population = 2,310,757

No. of constituencies for North Eastern = 2,310,757 = 17.36 = 17133,138 No. of existing constituencies = 11 No. of additional constituencies = 17 - 11 = 6

IV. Eastern Province Population = 5,668,123

No. of constituencies for Eastern = 5,668,123 = 42.57 = 43133,138 No. of existing constituencies = 36 No. of additional constituencies = 43 - 36 = 7

V. Central Province Population = 4,383,743

No. of constituencies for Central = $\frac{4,383,743}{133,138}$ = 32.93 = 33No. of existing constituencies = 29 No. of additional constituencies = 33 - 29 = 4

VI. Rift Valley Province Population = 10,006,805

No. of constituencies for Rift Valley = $\frac{10,006,805}{133,138}$ = 75.16 = 75 No. of existing constituencies = 49 No. of additional constituencies = 75 - 49= 26

VII. Western Province Population = 4,334,282

No. of constituencies for Western = $\frac{4,334,282}{133,138}$ = 32.56 = 33No. of existing constituencies = 24No. of additional constituencies = 33 - 24 = 9

VIII. Nyanza Province Population = 5,442,711

No. of constituencies for Nyanza = $\frac{5,442,711}{133,138}$ = 40.88 = 41 No. of existing constituencies = 32 No. of additional constituencies = 41 - 32= 9

	PROVINCE	CONSTITU	ENCIES	
		Current No.	Additional	Total
1	Nairobi	8	9	17
2	Coast	21	4	25
3	North Eastern	11	6	17
4	Eastern	n 36		43
5	Central	29	4	33
6	Rift Valley	49	26	75
7	Western	Western 24		33
8	Nyanza	32	9	41
	TOTAL	210	74	284

Option 1

Option 1 **

	PROVINCE	CONSTITUENCIES				
		Current No.	Additional	Total		
1	Nairobi	8	9	17		
2	Coast	21	5	26		
3	North Eastern	11	7	18		

	PROVINCE	CONSTITUENCIES			
4	Eastern	36	8	44	
5	Central	29	5	34	
6	Rift Valley	49	27	76	
7	Western	24	9	33	
8	Nyanza	32	10	42	
	TOTAL	210	80	290	

Option 1 above was then subjected to the scientific mathematical formula shown below:

1. Nairobi being the only legal city, the population of Nairobi subjected to its population quota as follows:

 $(40\% \times 133,138) + 133,138) = 186,393$

2. Subjecting the population of Nairobi to the population quota for cities then:

= (3,138,369/186,393) = 17 Constituencies

3. Subtracting the population of Nairobi from the national population:

= (38,610.097 - 3,138,369) = 35,471,728

4. Subtracting the 17 constituencies given to Nairobi from the 290 Constituencies:

$$= (290-17) = 273$$

5. Dividing the remaining population by remaining Constituencies

$$= (35,471,728/273) = 129,933$$

6. Subjecting the remaining provinces to this quota:

= Province Population
$$(X)/129,933$$

7. This gives a total of 291 constituencies. The allocation of constituencies in the Rift Valley was reduced by 1 because of its large number of constituencies.

	Population	Area (Sq. Km)
KENYA	38,610,097	581,315.9
Constituencies	290	581,315.9
Average per Constituency	133,138.27	2,004.54
Average -30%	93,196.79	
Average+30%	173,079.75	
Average -40%	79,882.96	
Average +40%	186,393.57	

- Serial Number	, .	Population 3,138,369	Area in sq km	Population/sq. km	[∞] Total – CurrentConstituencies	Constituencies as calculated	L1 Constituencies as whole number	L Constituencies as adopted	Population/ Constituency	Population 184'010 Population	Population Constituency as	adopted Regional Av	P National Av 0.1 ⁻¹ Deviation wrt Av			Mational Av in %
	KENYA – Nairobi		opulat 5,471,72			rea 80,620.8										
Cons	stituencies	2	73		58	80,620.8										
Av p	er Const	1	29,933.0	7	2,	,126.82										
Serial Number	Province	Population	Area in sq km	-	Population/sq. km	Total – Current Constituencies	Constituencies as calculated	Constituencies as whole	Constituencies as adopted	Population/ Constituency	Population Constituency as whole	Population Constituency as adopted	Regional Av National Av	Deviation wrt Av less Nairobi	Deviation from National Av	Deviation from National Av in %
2	Central	4,383,743		,165.4	333.0	29	33.738	34	34	129,933	128,934	128,934	-999	-0.8%	-4205	-3.2%
3	Coast	3,325,307 5,668,123		,892.8 3,404.2	40.1 36.9	21 36	25.592 43.623	26	26 44	129,933 129,933	127,896 128,821	127,896 128,821	-2037 -1112	-1.6%		-3.9% -3.2%
4 5	Eastern North- Eastern	2,310,757		<u>5,404.2</u> 6,852.4	18.2	11	43.625	44 18	18	129,933	128,821	128,821	-1112	-0.9%		-3.6%
7	Nyanza	5,442,711		,613.0	431.5	32	41.889	42	42	129,933	129,588	129,588	-345	-0.3%		-2.7%
8	Rift Valley Western	10,006,80		3,383.5 309.5	54.6 521.6	49 24	77.015 33.358	77 33	76 33	129,933 129,933	129,959 131,342	131,668	1735 1409	1.3%	-1470 1796	-1.1% -1.4%
	Total - 1	35,471,72	, j	0,620.8	61.1	202	273.00	274	273	129,933	129,459	129,933	0	0.0%	-3205	-2.4%

Scientific Mathematical Formula on which Option 1** is based

Table 3-1: Table on Dela	imitations
--------------------------	------------

Provinces	Population	Constituencies Fraction	Constituencies Rounded	IIBRC Delimitation	Current Constituencies	Additional Constituencies
Nairobi	3,138,369	16.84	17	17	8	9
Coast	3,325,307	25.59	26	26	21	5
Central	4,383,743	33.74	34	34	29	5
N. Eastern	2,310,757	17.78	18	18	11	7
Eastern	5,668,123	43.62	44	44	36	8
R. Valley	10,006,805	77.02	77*	76	49	27
Western	4,334,282	33.36	33	33	24	9
Nyanza	5,442,711	41.89	42	42	32	10
			291	290	210	80

The result and summary of this analysis is captured in option 1** and the above Table of Delimitations.

*All the 290 constituencies being delimited according to this formula strictly meet the requirement of Article 89 (5,6,&7) and Section 6 of the Constitution of Kenya.

3.4 Data for Population for Constituencies as stipulated by IIBRC

The use of the criteria specified in the Constitution by IIBRC resulted into the following different categories of the existing 210 constituencies. These are:-

- i. Constituencies that have a population above the highest limits (186,393.6 for cities);
- ii. Constituencies that have a population below the lowest limit (79,882.8) for sparsely populated areas;
- iii. Constituencies that have a population within the limits of the lowest and highest (79,882.8 to 133,138.26) for sparsely populated areas;
- iv. Constituencies that have a population above the National population quota (133,138.26) for sparsely populated areas;
- v. Constituencies that have a population above the highest limits (173,079.4) for other areas;

- vi. Constituencies that have a population within the limits of the lowest and highest (93,196.6 to 133,138.26) for sparsely populated areas;
- vii. Lastly, constituencies that have a population below the lowest limits (93,196.6) for other areas.

The constituencies under each of these categories are shown in *Table 2* below:

Table 3-2: Analysis of Population Quota Limits in Relation to Populations in the 210	
Constituencies	

Population	Areas	Name of 210 Constituencies
Quota limits		
Above	Cities	Makadara, Kamukunji, Strarehe, West lands, Langata,
186,393.6		Dagoretti, Embakasi.
Below	Sparsely populated	Mwatate, Galole, Lamu East, North Horr, Saku,
79,882.8		Laisamis, Isiolo south, Saburu East
Between	Sparsely Populated	Bura, Garsen, Voi, Fafi, Ijara, Wajir South, Moyale, Isiolo
79,882.8 to 133,138.26		North, Mutito,
Above	Sparsely Populated	Kinango, Dujis, Lagdera, Wajir North, Wajir West, Wajir
133,138.26		East, Mandera, Mandera Central, Mandera, Kitui Central,
		Kitui South, Turkana North, Turkana Central, Turkana
		South, Kacheliba, Kapenguria, Sigor, Saburu West,
		Kajiado Central, Loitokitok.
Above	Other Areas	Changamwe, Kisauni, Likoni, Msambweni, Bahari,
173,079.4		Kaloleni, Malindi, Igembe South, Igembe North, North
		Imenti, South Imenti, Nithi, Mwingi North, Mwingi
		South, Kathiani, Machakos Town, Mbooni, Makueni,
		Kibwezi, Kinangop, Ol-kalou, Mwea, Kiharu, Juja,
		Kiambaa, Kabete, Kwanza, Saboti, Cherangany, Eldoret
		North, Eldoret East, Eldoret South, Engwen, Tinderet,
		Laikipia West, Laikipia East, Naivasha, Nakuru Town,
		Kuresoi, Molo, Subukia, Kilgoris, Narok North, Narok
		South, Kajiado North, Bomet, Sotik, Belgut, Ainamoi,
		Kipkelion, Malaba, Lugari, Mumias, Lurambi, Emuhaya,
		Kimilili, Webuye, Sirisia, Kanduyi, Bumula, Amagoro,
		Nambale, Ugenya, Kisumu Town East, Kasipul
		Kabondo, Karachuonyo, Rongo, Migori, Kuria,
		Bomachoge, Bobasi, Kitutu Chache, Kitutu Masaba,
		North Mugirango Borabu,
Between	Other Areas	Matuga Ganze, Magarini, Tigania West, Tigania East,
93,196.6 to 173,079.4		Central Imenti, Tharaka, Manyatta, Runyenjes, Gachoka,
		Kitui west, Masinga, Yatta, Kangundo, Mwala, Kaiti,
		Kipipiri, Kieni, Mathira, Nyeri Town, Gichugu, Ndia,
		Kirinyaga Central, Kigumo, Maragua, Kandara, Gatanga,
		Gatundu South, Gatundu North, Githunguri, Limuru,
		Lari, Marakwet West, Keiyo South, Mosop, Aldai,
		Baringo East, Baringo North, Baringo Central, Eldama
		Ravine, Rongai, Chepalungu, Konoin, Buret, Funyula,

Population	Areas	Name of 210 Constituencies	
Quota limits			
		Funyula, Matungu, Shinyalu, Ikolomani, Butere,	
		Khwisero, Sabatia, Hamisi, Mt. Elgon, Butula, Gem,	
		Bondo, Rarieda, Kisumu Town West, Kisumu Rural,	
		Nyando, Muhoroni, Kasipul Kabondo, Karachuonyo,	
		Ndhiwa, Uriri, Nyatike, Mbita, Gwasi, Bonchari, South	
		Mugirango, Nyaribari Masaba, Nyaribari Chache, West	
		Mugirango.	
Below	Other Areas	Mvita, , Lamu west, Taveta, Wundanyi, Siakago, Kilome,	
93,196.6		Ndaragwa, Tetu, Othaya, Mukurwe-ini, Kangema,	
		Mathioya, Marakwet East, Keiyo North, Mogotio, Vihiga,	
		Bundalangi.	

(Source: IIBRC Report Table 1: 210 Constituency Populations compared to the Population Quota)

3.5 Protected Constituencies under Article 262 Section, 27(4) of the Constitution

Out of the the 290 constituencies, prescribed by the constitution, a total of 27 constituencies were protected. The protected constituencies were as follows:

Table 3-3: Protected	Constituencies
----------------------	----------------

	27 PRO	FECTED CONTITU	ENCIES	
			Area km. Sq.	Population
NAII	ROBI (NONE)			
COA	ST (9/27)			
1.	Mvita		7	74,735
2.	Galole		9,657	60,866
3.	Bura		12,796	82,545
4.	Lamu East		1,663	18,841
5.	Lamu West		4,504	82,698
6.	Taveta		4,205	67,665
7.	Wundanyi		702	56,021
8.	Mwatate		1,873	71,513
9.	Voi		10,348	89,458
NOR	TH EASTERN (NONE)	·		·
EAST	ΓERN (6/27)			
10.	North Horr		38,953	75,196
11.	Saku		2,078	46,502
12.	Laisamis		20,266	65,669
13.	Isiolo South		9,817	43,118
14.	Siakago		777	89,035
15.	Kilome		630	87,864
CEN	TRAL (6/27)	÷		
16.	Ndaragwa	80	934	92,626

27 PROTECTED CONTITUENCIES				
			Area km. Sq.	Population
17.	Tetu	81	418	78,320
18.	Othaya	84	600	87,374
19.	Mukurweini	85	180	83,932
20.	Kangema	91	260	76,988
21.	Mathioya	92	262	88,219
RIFT	VALLEY (4/27)			
22.	Samburu East	113	10,142	59,094
23.	Marakwet East	120	783	78,749
24.	Keiyo North	122	541	73,715
25.	Mogotio	131	1,364	60,959
WEST	ERN (2/27)			·
26.	Vihiga	166	90	91,616
27.	Budalangi	178	187	66,723
NYAN	NZA (NONE)			

CHAPTER FOUR

PUBLIC PRESENTATIONS, IIBRC PROPOSALS ON DELIMITATION OF CONSTITUENCIES AND EMERGING ISSUES

4.1 Introduction

The methodology of particular emphasis IIBRC employed in the first review relating to the delimitation of boundaries of constituencies and wards - was public hearings. This was like a tool that both facilitated consultation on its mandate and for gathering and compiling relevant information from the general public on matters of concern. The public hearings promoted advocacy, awareness-raising and building consensus on the electoral reform process. In particular, the public hearings afforded the IIBRC unrivalled opportunity on a nation-wide scale to engage in public information, civic education and receiving public views on issues related to its mandate. The objectives, procedures and principles guiding the public hearings were determined and published beforehand.

To ensure maximum benefit of the public hearings to the delivery of its mandate, IIBRC formulated a checklist of documents and materials, provided for rapportuer's briefing notes and terms of reference, and used verbatim audio-visual recordings of all the proceedings. It is through the public hearings that several issues concerning boundary delimitation were presented to IIBRC. Based on such issues and the requirements of the Constitution of Kenya 2010, IIBRC developed a Report - *'Delimitation of Constituencies and Recommendations on Local Authority Electoral Units and Administrative Boundaries for Districts and other Units''*- that had proposals and maps indicating 80 new constituencies. However, the proposals presented in the Report elicited several reactions from county to county.

4.2 General Views on the IIBRC Report

The delimitation process and criteria adopted by IIBRC has been subjected to debate with remarks pitted against the proposed constituencies. Some critics fault the "formula" applied and the resulting inequities. Other critics of the Report have cited lack of adequate consultation between IIBRC and the Kenyan public as the cause of their contest.

A Report from the Parliamentary Departmental Committee on Justice and Legal Affairs that was presented to parliament notably underscored several issues. Some of the issues cited included:

- (i) The determination of boundaries on the basis of three types of population quotas instead of one;
- (ii) The use of regions and provinces as units of analysis (yet not provided in the Constitution);
- (iii) The treatment of Cities and urban areas in a similar way (definition of cities not agreed on);
- (iv) The description of boundaries based on wards or sub-locations;
- (v) Inconsistency in the division of constituencies where some with large population were not split yet others with less population were split;
- (vi) The creation or alteration of boundaries without taking into account geographical features and community interests;
- (vii) There was nullification census results in eight (8) constituencies yet no clarity on their delineation was stipulated; and
- (viii) Lastly, that there was no public participation.

Latently, the argument brought forth was that the proposals on which each scenario that was used or applied in the delimiting of boundaries by IIBRC were never considered.

Some experts on demographic issues have analyzed the IIBRC Report and noted that population limits are too tight to accommodate the wide variations in constituencies. A number of inconsistencies emerge with regard to constituencies /legal limits and interpretation of the legal population limits; variations of constituencies in population and area; special consideration for sparsely populated areas and qualitative factors such as geographical features and socio-economic factors.

In arriving at its review and variation of boundaries, it appeared that the IIBRC had not undertaken consultations as required by the constitution (evidenced by the elicited intense public reaction following the gazettment of the boundaries). However, whether there was public consultation or not, there are several documented evidences that indicate that there were public hearings that took place across the country. Similarly, there are memorandums through which the public presented their suggestions and opinions.

4.3 Public Views, IIBRC Proposals on Constituency Boundaries and Emerging Issues

4.3.1 Nairobi County

Public Presentations and IIBRC Proposals on constituency boundaries

Public Views	IIBRC Proposals
 Proposals Related to Westlands Constituency It was proposed that, the constituency to be split into three constituencies namely: <i>Kilimani</i> constituency which will comprise of the following wards: Kilimani, Lavington, Kileleshwa, Nairobi primary school, Kenyatta market/Madaraka, uppere hill, Kangemi, and Mountain view ward; <i>Highridge/Westlands</i> constituency will comprise of the following wards: -Westlands, Parklands, Highridge, Muthaiga, city park, Karura forest, Pangani/Cemetery area and Safari Park; <i>Kangemi</i> constituency to comprise of the following wards: Kangemi Central, Gichagi, Mountain view ward, Loresho, Kitisuru, Upper parklands, KIA/Spring Valley and Waruku. 	Westlands ConstituencyKangemi Ward, Mountain ViewWard, Kitisuru Ward, ParklandsWard, Kileleshwa Ward andHighridge Ward of NairobiCounty.Kawangware ConstituencyKatina Ward, Kilimani Ward andKawangware Ward of NairobiCounty.
 It was also proposed that Westlands be divided along Waiyaki way and again along ring road Westlands and down to St Xaviers's Catholic Church to yield 3 constituencies. Proposals related to Dagoretti Constituency Proposed that, the constituency be split into two constituencies namely: Dagoreti South Constituency Dagoreti North Constituency 	Dagoretti Constituency Uthiru-Ruthimitu Ward, Mutuini Ward, Ngando Ward, Waithaka Ward and Riruta Ward of Nairobi County
 The proposal was that, the constituency to be split into three constituencies namely: (i) Kenyatta Constituency will comprise of Woodley, Kenyatta and Golf course wards; (ii) Riruta Constituency will comprise of Ngando, Githembe, Kabiro, Kanungaga, Kinyanjui, Gatina, Kawangware and Kamitha Wards; (iii) Waithaka constituency will comprise of Ruthimitu, Uthiru, Mutuini, Kirigu, Waithaka and Kabira Wards. 	
 3. Proposals related to Langata Constituency It was proposed that, the constituency to be split into three constituencies namely: Kibera constituency on the east will comprise of Woodley, Sarango'mbe, Ayany, Lindi, Makina, Laini Saba and golf course wards; and the boundary be defined as running from 	Karen-Langata Constituency Mugumo-ini Ward, Nairobi West Ward, Woodley Ward, Kenyatta Golf Course Ward, Karen Ward and Langata Ward of Nairobi County.

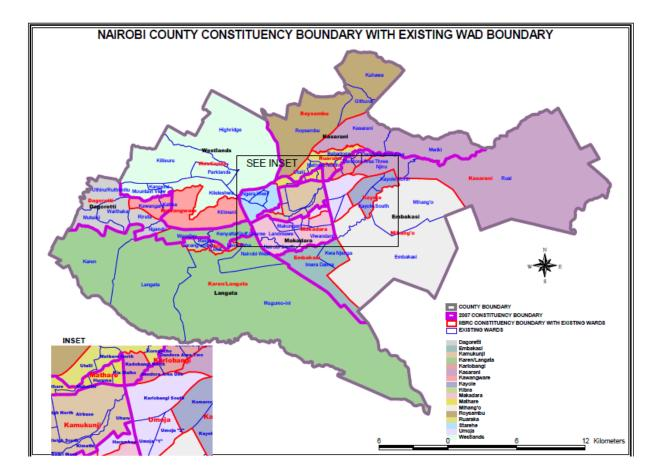
Ρι	iblic Views	IIBRC Proposals
2.	railways bridge off Naivasha road to Nairobi Jamhuri show ground to Ngong river dividing Kibera and Otiende to Nairobi Dam-AP's camp to Nyayo roundabout back to railway bridge off Naivasha road; Langata constituency on the west to comprise of Nairobi west, Mugumoini, Langata, Karen, proposed Bomas and South C wards; and the boundary be defined from Posta Jamhuri-Ngong road-KBC transmission station near Ngong road to institute of primate research linking Mbagathi river to Karen and Hardy estates- national park - Wilson airport Nairobi West - South C; and	<u><i>Kibra Constituency</i></u> Makina Ward, Sarango'mbe Ward, Laini Sabaa, Ward and Lindi Ward of Nairobi County.
	Woodley/Kenyatta- golfcourse constituency and it will comprise of Woodley ward and Kenyatta/golfcourse wards was also proposed that the constituency to be split into two	
but	t with different naming:	
•	Kibra North constituency and the boundary will start from city mortuary roundabout on the north and goes on along Ngong road then pass Uchumi hyper, Adams arcade, impala club, Kenya science teachers college, metrological up to the railway bridge, on the south starts at the railway bridge at the Ngong road then passes along the railway line upto the bridge at the Mbagathi road. From the east starts from Mbagathi railway bridge upto city mortuary roundabout;	
•	Kibra South constituency and the boundary starts from railway bridge at Mbagathi road on the north and goes along railway line upto railway bridge at Ngong road near posta sports club. On the east is from railway bridge at Mbagathi road upto Mbagathi roundabout at Langata road and along Langata road upto to mukinduri road at Langata police station and from the west is from Langata police station along forest edge road, kungu karumba road upto kibera drive at Rowland camp to polo road and Jamuhuri road upto railway bridge at Ngong road; Nubian community as a minority group in Kibera requested	
•	a constituency to be created	
4. •	Proposals related to Kasarani ConstituencyIt was proposed that, the constituency to be sub-dividedinto three constituencies namely:(i)Kasarani constituency;(ii)Mathare constituency; and(iii)Kahawa constituency.	<u><i>Kasarani Constituency</i></u> Njiru Ward, Ruai Ward, Mwiki Ward and KasaraniWard of Nairobi County.

Ρι	iblic Views	IIBRC Proposals
•	 Kasarani constituency to comprise of Kasarani, Mwiki, Lucky Summer, Ngomongo, Babadogo, Kariobangi and wards covering an area of 29.2 km²; Mathare constituency to comprise of Mathare 4A/Utalii, Mathare North, Kariobangi, Kariobangi light industry and Korogocho wards covering an area of 29.6 km²; Kahawa constituency to comprise of Kahawa West, Githurai, Zimmerman, Maziwa, Thome, Roysambu and Garden Estate wards covering an area of 33.8 km²; 	<u>Roysambu Constituency</u> Roysambu Ward, Githurai Ward, Kahawa Ward of Nairobi County.
int	 ondly, it was also proposed that, the constituency be split o two constituencies using Thika road as the boundary right m Muthaiga roundabout up to Githurai roundabout; (i) Githurai constituency; (ii) Githurai constituency to comprise of Kahawa West, Githurai, Zimmerman, Maziwa, Thome, Roysambu and Garden Estate wards; and (iv) Kasarani constituency to comprise of Kasarani, Mwiki, Mathare 4A , Utalii, Mathare North, Babadogo, Kariobangi and Korogocho wards; 	
5.	Proposals related to Starehe Constituency	Starehe Constituency
Pro	posals that starehe constituency be split into two istituencies namely: <i>Starehe</i> Constituency will cover the following wards: Central East, Central West(new), Ngara East, Ngara West, Kariokor and Pangani (new) wards; and the boundary will	Central Ward, Kariokor Ward, Pumwani Ward, Ngara West Ward and Ngara East Ward of Nairobi County.
	run from Muranga road, Pangani road roundabout, forest road, museum hill roundabout, Uhuru highway up to the railway bridge then using railway boundary up to railway station, then HQs, then back to Haile Sellasie avenue, Pumwani road, Digo road, Meru road, Muratina road, Mathare river up to Muranga road;	<u>Ruaraka Constituency</u> Korogocho Ward, Mathare North Ward, Utalii Ward and Babadogo Ward of Nairobi County.
b)	 Mathare Constituency will cover the following wards: Mathare, Hospital(new), Mabatini, Ngei(new), Huruma and Kiamaiko wards; and the boundary will run from Outering road, Gitathuru river up to Kiambu road then Muthaiga roundabout, Muranga road up to Mathare river down to Muratina road up to Juja road and then back to Outering road. It was also proposed that alternatively, starehe be split into three constituencies namely::- (i) Starehe constituency to comprise of ngara east, 	<u>Mathare Constituency</u> Mathare Ward, Huruma Ward, Kia Maiko Ward and Mabatini Ward of Nairobi County.

Ρι	iblic Views	IIBRC Proposals
	 (ii) ngara west, central, pangani and ziwani wards; (iii) <i>Mathare</i> constituency to comprise of mathare, mabatini, huruma, kiamako and mathare north wards; 	
	(iii) Nairobi central constituency	
It v	Proposals related to Embakazi Constituency vas proposed that, the constituency to be split into three instituencies namely: <i>Njiru constituency</i> will cover the vast from Dandora, I - IV wards, Kariobangi South, Njiru and Ruai wards;	<u>Embakasi Constituency</u> Imara Daima and Kwa Njenga Ward of Nairobi County
2.	proposed Mowlem, Saika and Ngondo wards; <i>Kayole</i> constituency will cover Umoja I, Umoja II, Kayole south, Savannah, Kayole North, and Kamarock wards; proposed Soweto, Kayole central wards; <i>Embakasi</i> constituency will cover Kwa Njenga, Imara Daima, Airport and Mihango wards, proposed Mukuru Kwa Reuben, Pipeline, Utawala, Tassia and Kamulu wards;	<u>Kariobangi Constituency</u> Kariobangi North Ward, Dandora Area I Ward, Dandora Area II Ward, Dandora Area III Ward and Dandora Area IV Ward of Nairobi County.
	 ther, it was propsed that, the constituency to be split into ar constituencies namely: <i>Dandora</i> constituency will constitute Dandora 1, Dandora 2, Dandora 3, Dandora 4, Kariobangi south wards; <i>Umoja</i> constituency will constitute Umoja 1, Umoja 2, Savannah, Kayole South and Komarock Wards; 	<i>Kayole Constituency</i> Komarock Ward, Kayole North Ward and Kayole South Ward of Nairobi County.
3. 4.	Njiru constituency will constitute Njiru, Ruai, Kayole North, and Mihango Wards; Embakasi constituency will constitute Embakasi, Kwa Njenga and Imara Daima Wards.	<u>Mihango Constituency</u> Embakasi Ward, Savanna Ward and Mihango Ward of Nairobi County
•	That, the three constituencies have there natural boundaries of Kangundo road for Kayole; Njiru and Ngong river for Kayole and Embakasi; however Njiru and Embakasi shall border by Kangundo road after leaving Kayole at Ngong river after Njiru;	<u>Umoja Constituency</u> Umoja I Ward, Umoja II Ward, Kariobangi South Ward and Harambee Ward of Nairobi County.
7. ●	 Proposals related to Makadara constituency The constituency be split into two constituencies namely:- a) Makadara/Viwandani constituency to comprise of South B, Mbotela, Maringo, Hamza, Lumumba, viwandani and Harambee wards; b) Nairobi South constituency to comprise of Hazina, Nairobi South, Land Mawe, Makongeni and Kaloleni wards; 	<u>Makadara Constituency</u> Nairobi South Ward, Land Mawe Ward, Hamza- Lumumba Ward, Ofafa Ward, Viwandani Ward, Mbotela Ward and Makongeni Ward of Nairobi County.

Public Views	IIBRC Proposals
• The existing boundaries in the administrative units should remain and be used as the boundaries for the proposed sub- divisions of the constituency and Likoni road should be the boundary of the two constituencies.	
8. Proposals related to Kamukunji ConstituencyOption 1	<u>Kamukunji Constituency</u> Eastleigh North Ward, Eastleigh
 Option 1 The constituency be split into three constituencies namely: (i) <i>Eastleigh</i> constituency, (ii) <i>Pumwani</i> constituency and (iii) <i>Kamukunji</i> constituency 	South Ward, Kimathi Ward, Muthurwa-Shauri Moyo, Uhuru Ward and Air Base Ward of Nairobi County.
Option 2	
The constituency be split into two constituencies namely; a) <i>Eastleigh/Pumwani</i> constituency to comprise of the following wards: Pumwani, bondeni, Carlifonia, Eastliegh South, Eastleigh North and Eastleigh Airbase wards;	
b) <i>Kamukunji</i> constituency to comprise Kumukunji, Muthurwa, Shauri Moyo, Uhuru, Kimathi and Bahati wards;	

(ii) IIBRC Proposed Map for Nairobi County



(iii) Emerging Issues (Acording to the JLA Report)

It emerged that the use of the population Quota and other parameters has given this county the appropriate number of constituencies that is, 17. The Community of interest, Historical, Economical and cultural ties were closely scrutinized. More so, the names of some wards and boundaries need to be changed or preserved to upload community wishes.

As concerns Dagoretti Constituency, it emerged that:-

- (i) since Nairobi is highly populated, it is under represented and needs an one more addition of constituency;
- (ii) Not all interested parties were consulted. It was alleged that the residents are opposed to the name 'Kawangware' for the new constituency as it doesn't represent the will of the people and the area's history;
- (iii) Community of interest, Historical, Economical and Cultural Ties were not observed in the drawing the boundaries; and

(iv) That the people also desire to retain Woodley ward in Dagoretti instead of moving it to Kibra Constituency.

In relation to Embakasi constituency, it emerged that:-

The population quota was not well used in the sub-division of the constituency. It also emerged that not all interested parties were consulted. The constituency should have been split into five constituencies using the formula of quota + maximum deviation per constituency; hence giving 186,393 people per constituency, and divide the wards as proposed by the leaders and constituents.

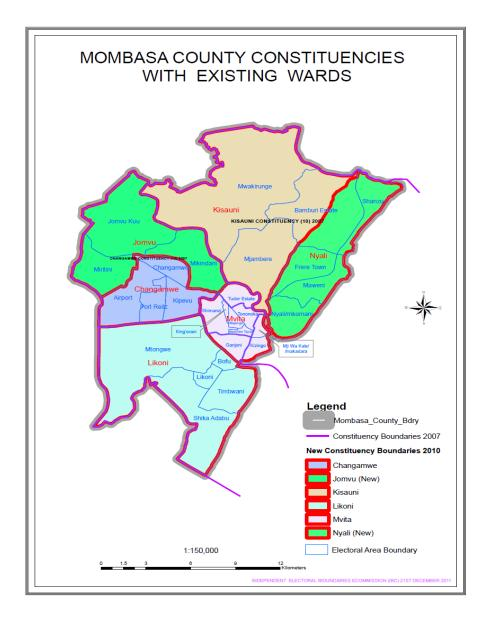
4.3.2 Mombasa County

(i) Public Presentations and IIBRC Proposals on Constituency Boundaries

Public Views	IIBRC Proposals
 1. Proposals related to Changamwe Constituency It was propsed that Changamwe constituency be split into two: Changamwe Constituency (current) - Portreitz Ward, Magongo Ward, Kipevu/chaani Ward, Airport Ward and Changamwe Ward; Jomvu constituency comprising of : Jomvu kuu Ward, 	Changamwe ConstituencyPort Reitz Ward, Kipevu Ward, Airport Ward, and Miritini Ward of Mombasa County.Jomvu Constituency Jomvu Kuu Ward, Changamwe Ward, and Mikindani Ward of
 Iritini Ward, Mikindani Ward and Kwa Shee Ward 2. Proposals related Kisauni Constituency The following 2 proposals were presented, first: Kisauni Constituency (Follow Kisauni Division Boundary); Kongowea Constituency (Follow Kongowea Boundary); Bamburi constituency (Follow Bamburi Division Boundary); 	Mombasa County. <u>Kisauni Constituency</u> Mjambere Ward, Junda Ward, Mwakirunge Ward and Bamburi Ward of Mombasa County
 Secondly, it was proposed that: Mzizima Constituency – Boundary right from the island part of the Makupa causeway starting from Jomo Kenyatta Avenue upto Ronald Ngala Road Junction (77) connecting to Sheikh Abdalla Farsy Avenue to coast and turn right along Kisauni road connecting back with Jomo Kenyatta Avenue going down to Digo road moving straight down Nyerere avenue upto Likoni ferry bus terminus; Kisauni Constituency will comprise of the remaining part of the current Kisauni Constituency. 	<u>Nyali Constituency</u> Shanzu Ward, Frere Town Ward, Maweni Ward, Nyali-Mkomani Ward, Kongowea Ward of Mombasa County.
3. Proposals related to Likoni Constituency	Likoni Constituency Mtongwe Ward, Likoni Ward,

Public Views	IIBRC Proposals
• It was proposed that Likoni Constituency Remain as it is currently.	Bofu Ward, Timbwani Ward and Shika Adabu Ward of Mombasa County.
 4. Proposals related to Mvita constituency The first proposal was to split the constituency (Island) into two as indicated below: Mji Wa Kale constituency Mvita Constituency The second proposal was to plit the constituency into 3 as indicated, though the proposed names were not given; Constituency 1: Kizingo, Old Town, Makadara, Mji wa kale, Constituency 2: Tudor Estate ward, Tudor four ward, Shimanzi ward, King'orani Constituency 3: Bondeni, Mwembe Tayari, Tononoka, Majengo 	<u>Mvita Constituency</u> Tudor Estate Ward, Tudor Four Ward, Shimanzi Ward, Tononoka Ward, Majengo Ward, King"orani Ward, Mwembe Tayari Ward, Bondeni Ward, Mji wa Kale- Makadara Ward, Kizingo Ward and Ganjoni Ward of Mombasa County.
• No specific names of these three constituencies were given.	

(ii) IIBRC Proposed Map for Mombasa County

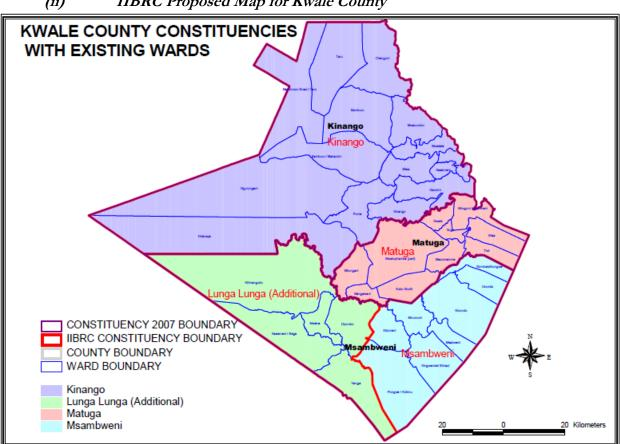


It emerged out that Mombasa County has 939,370 people but only 2 constituencies were created. Thus, the distribution of new constituencies is skewed, with less given to areas with high populations. Mombasa as part of the coast region has been marginalized and needs to be protected.

4.3.3 Kwale County

(i) Public Presentations and IIBRC Proposals

Public Views	IIBRC Proposals
 Prosposals given related to Msambweni Constituency The proposal was to split the Constituency into two as indicated below: Msambweni Constituency (from River Mwachema to River Ramisi)- (it should include Msambweni, Mvumoni, Kinondo, Gombato, Ukunda, Kingwede shirazi wards); Lunga Lunga Constituency (River Ramisi to Tanzania border) – to comprise of Pongwe Kidimu, Kikoneni, Dzombo, Kasemeni, Vanga, Kilimangondo and Mwena wards 	Msambweni ConstituencyGombato-Bongwe Ward, Ukunda Ward,Kinondo Ward, Mivumoni Ward,Kikoneni Ward, Msambweni Ward,Kingwende-Shirazi, Ward and Pongwe-Kidimu Ward of Kwale County.Lunga Lunga ConstituencyVanga Ward, Kasemeni-Sega Ward,Mwena Ward and Kilima-Ngondo Wardand Dzombo Ward of KwaleCounty.
Mackinon Road Ward should remain as part of Kinango District/Constiuency in the county council of Kwale and should NOT be moved to Voi municipality.	
 2. Proposals related to Matunga Constituency Proposed to create two constituencies:- <i>Matuga Constituency</i> starting near Likoni upto Lunga Lunga. <i>Kubo constituency</i> comprising Maluwamba, Mkongani, Mangawani, Lukore, Mwaluvanga and Mashimoni. Mkongani to be division Tiribe, Mkomba and Msangani. Another proposal was that Kubo be divided into Ng'ombeni, Mbuguni, Waa, Tiwi, Simba and Golini to be Matuga Constituency. But if Simba and Golini is taken to Kubo Constituency it won't be fine for the residents. 	<u>Matuga Constituency</u> Mwalupamba Ward, Mkongani Ward, Mangawani Ward, Kubo South Ward, Mazumalume Ward, Mwamgunga Ward, Mbuguni Ng'ombeni Ward, Ngolini- Vyongwani Ward, Ziwani Ward, Waa Ward and Tiwi Ward, Vuga Ward, Kwale Ward of Kwale County
 3. Proposals Related to Kinango Constituency Two proposals given:- Maintain Status quo; or Divide Kinango Constituency into two:- <i>Kinango</i> <i>Constituency and Samburu Constituency.</i> 	<u>Kinango Constituency</u> Mackinnon Ward, Chengoni Ward, Samburu Ward, Vigurungani Ward, Mwavumbo Ward, Kasemeni West Ward, Mtaa Ward, Kinango Ward, Ndavaya Ward, Taru Ward, Makamini Ward, Puma Ward, Gandini Ward, Mwatate Ward and Kasemeni East Ward of Kwale County.



IIBRC Proposed Map for Kwale County (ii)

(ii) Emerging Issues (Acording to the JLA Report)

No major issue was raised against the IIBRC proposals.

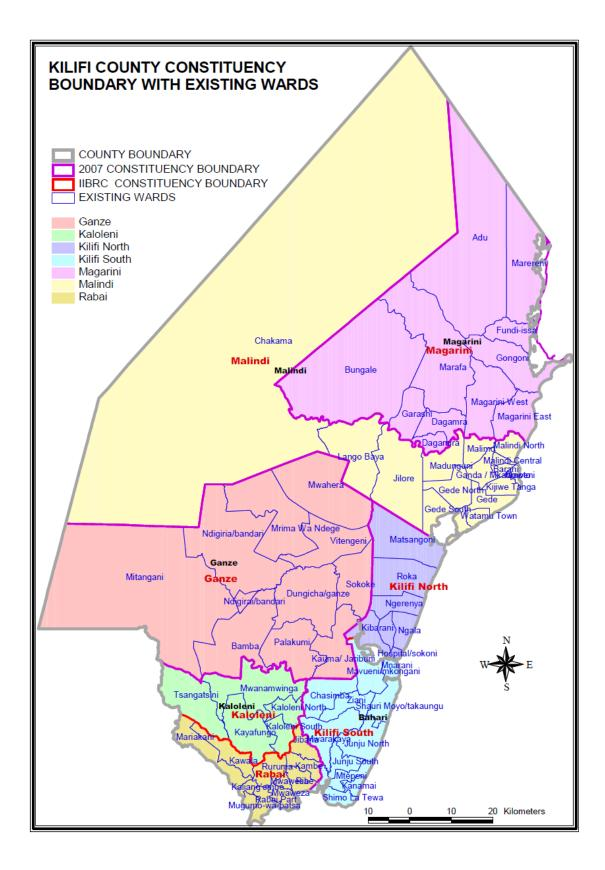
4.3.4 Kilifi County

Public Views	IIBRC Proposals
 Proposals related to Bahari Constituency Six proposals came up from the presentations. Proposal 1: Split Bahari constituency into Bahari and Kikambala/Chonyi constituencies. 	<u>Kilifi Constituency</u> Matsangoni Ward, Roka Ward, Ngerenya Ward, Ngala Ward, Kibarani Ward, Hospital-Sokoni Ward of Kilifi County.
Proposal 2:Bahari - to stretch from Mbogolo River all the way to	<u><i>Kilifi South Constituency</i></u> Mnarani Ward, Mavueni-Mkongani

Public Views	IIBRC Proposals
Matsangoni.	Ward, Chasimba Ward, Shauri
 Kikambala: To include the rest of the of Kikambala 	Moyo-Takaungu Ward, Ziani Ward,
and Chonyi divisions	Mwarakaya Ward, Junju North
Proposal 3:	Ward, Junju South Ward, Mtepeni
1. Bahari - will cover, Kilifi Township, Tezo Location,	Ward, Kanamai Ward, Shimo la
Ngerenya Location, Roka Location, Matsangoni	Tewa Ward of Kilifi County.
Location, Mavueni/Mkongani Locations	
2. Bahari South - will cover Mtwapa, Junju Bandara	
Salama, Mwarakaya, Ziani, Chasimba Locations.	
Proposal 4:	
Split Bahari into;	
1. Kilifi north - will cover Kilifi Town, Mtondia, Tezo,	
Ngerenya, Roka, Matsangoni Locations.	
2. Kilifi south - will cover Mtwapa, Takaungu/Mavueni,	
Manrani;	
3. Kilifi west - will cover Bandara Salama, Chasimba,	
Mwarakaya, Ziani/Ngombeni, Junju, Mtepeni Locations.	
Proposal 5.	
a) Kilifi South - Will Be Based on Kikambala Division	
comprising of the Following Locations; Shimo La	
Tewa, Mtepeni, Kijipwa, Junju South, Junju North	
Locations.	
b) Kilifi Central- will be comprised of Mbogolo Division-	
Takaungu, Pingilikani/Kadzinuni,	
Mavueni/Mkongani, Mnarani Locations; and Chonyi	
Division-Mwarakaya, Mwambe Kati, Chasimba, Ziani,	
Dzitsoni.	
c) Kilifi North - will be made of Kibarani Division;	
Hospital/Sokoni, Ngala, Kibarani/Majaoni, And	
Konjora Loctions and Roka Divisions; Ngerenya,	
Chumani, Roka, Matsangoni locations.	
Proosal 6:	
Split Bahari constituency into	
1) Kilifi North and	
 Kilifi South Constituencies 	
2. Proposals realted to Kaloleni Constituency	Kaloleni Constituency
<i>Kaloleni</i> - would comprise of the following locations namely;	Kaloleni 13 Tsangatsini Ward,
Mwanamwinga, Kaloleni, Jibana, Kambe, Ribe, And	Kaloleni North Ward, Kaloleni
Kayafungo Locations.	South Ward, Kayafungo Ward,
isayarungo Locadons.	Mariakani Ward and Mwanawinga
Mariakani - would comprise of the following locations	Ward of Kilifi County.
namely; Mwanamwinga, Kaloleni, Jibana, Kambe, Ribe, and	ward of Finite County.
Kayafungo Locations.	<u>Rabai Constituency</u>
i sujarango Locatono.	Kawala Ward, Jibana Ward, Kambe
	Ward, Ruruma Ward, Ribe Ward,
	waru, Kuruma waru, Kibe waru,

Public Views	IIBRC Proposals
	Kaliang"ombe Ward, Mugumo-wa- Patsa Ward, Rabai Part Ward and Mwaweza Ward of Kilifi County.
 3. Proposals related to Ganze Constituency The following proposal was presented:- Split the current Ganze constituency into; a) Vitengeni Constituency - will cover the following locations, Mitangoni, Ndigiria, Bandari, Mrima Wa Ndege, Vitengeni, Dungicha, Mwahera, Sokoke and Dida Locations and; b) Ganze constituency - be composed of Kauma, Vyambani, jaribuni, Ganze, Bamba, palakumi, Mtsara wa tsatsu, Mitangoni locations. That the Jaribuni ward, be retained in Ganze Constituency. Solution of disputes in Kauma Jaribuni wards, and in Mwahera location. 	Ganze Constituency Mitanganyi Ward, Dungicha-Ganze Ward, Vitengeni Ward, Sokoke Ward, Mrima wa Ndege Ward, Kauma-Jaribuni Ward, Bamba Ward, Mwahera Ward, Ndigiria- Bandari Ward and Palakumi Ward of Kilifi County.
 4. Proposal related to Malindi Constituency Proposal 1: Proposed to split Malindi constituency into Malindi Constituency and Galana Constituencies; Proposal 2: Merge the Malindi and Magarini constituencies then split them into:- Malindi constituency; Galana Constituency; and Magarini Constituency The residents wanted the constituency split into two; Malindi and Galana constituency. There was however a variation in the naming of the wards. Another option was to merge the existing two constituencies i.e. Malindi and Magarini then split them into three constituencies. 	Malindi Constituency Chakama Ward, Lango Baya Ward, Madunguni Ward, Malimo Ward, Jilore Ward, Gede South Ward, Gede North Ward, Gede Ward, Maweni Ward, Ganda-Mkaomoto Ward, and Watamu Town Ward, Malindi North Ward, Malindi Central Ward, Shella Ward, Kijiwetanga Ward and Barani Ward of Kilifi County.
 5. Proposal related to Magarini Constituency No proposals were presented. 	Magarini Constituency Adu Ward, Bungale Ward, Marafa Ward, Garashi Ward, Dagamra Ward, Fundi-Issa Ward, Gongoni Ward, Magarini West Ward, Magarini East Ward and Marereni Ward of Kilifi County.

(ii) IIBRC Proposed Map for Kilifi County

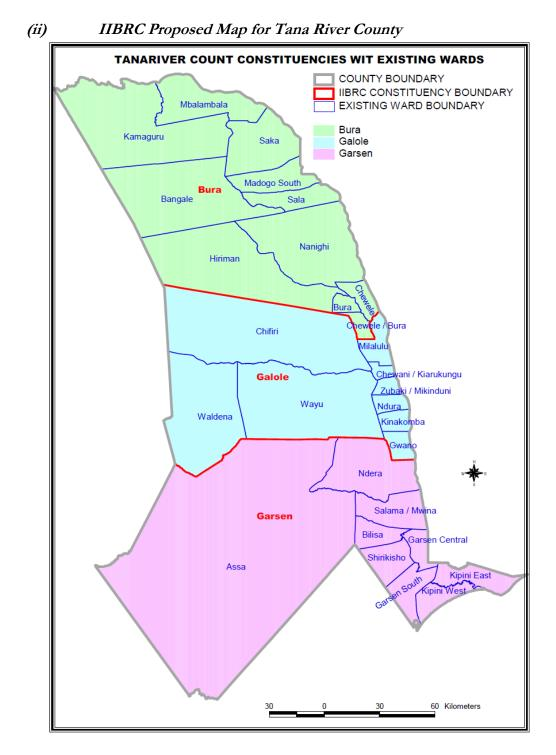


No major emerging issue came as concerns the IIBRC boundary proposals and names for the new constituencies.

4.3.5 Tana River County

(i)

Public Views	IIBRC Proposals
 1.Proposals related to Garsen Constituency It was proposed that Garsen constituency be split to: (1) Chaffa constituency- Comprised of Galiai, Kipao and Kilelengwani; and (2) Garsen constituency All locations to be granted their electoral autonomy 2. Proposals related to Galole Constituency Proposal 1: Hive parts of <i>Galole</i> and <i>Garsen</i> Constituencies to create a new one as indicated below: Proposed Gale Dertu Constituency: (To cover all areas on the western part of Galole and Assa, Waldena, Wayu, Chifiri, kalikacha Locations of Garsen Constituency); 	Garsen Constituency Kipini East Ward,Kipini West Ward, Shirikisho Ward, Assa Ward, Salama- Mwina Ward, Ndera Ward, Salama- Mwina Ward, Ndera Ward, Bilisa Ward, Garsen Central Ward, Garsen South Ward of Tana River County. Galole Constituency Zubaki-Mikinduni Ward, Milalulu Ward, Wayu Ward, Waldena Ward, Chifiri Ward, Chewani-Kiarukungu Ward, Gwano Ward, Ndura Ward, and Kinakomba Ward of Tana River County.
 Proposal 2: Split Galole Constituency to create Wenje Constituency 3. Proposals related to Bura Constituency Split the Constituency into two as indicated below: Proposals 1: Bura (Comprised of Hirimani Divisions) 	<u>Bura Constituency</u> Chewele Ward, Bura Ward, Nanighi Ward, Hirimani Ward, Madogo South Ward, Sala Ward, Saka Ward, Bangale Ward, Kamaguru Ward, and
 Madogo (Comprised of Hinnah Divisions) Madogo (Comprised of Mbalambala and Nanighi Divisions) Proposal 2: Split into two as follows: Duresa (Comprised of Hirimani, Bangale Kamaguru Locations) Bura (Comprised of Bura, Nanighi, Madogo, Mbalambala Locations); Boundary between Bura and Madogo Constituencies to start from Mbalambala to Chwele following the existing divisional and Locational boundaries. Support quest for sisterconstituencies of Garsen and Galole to be split. 	Mbalambala Ward of Tana River District.



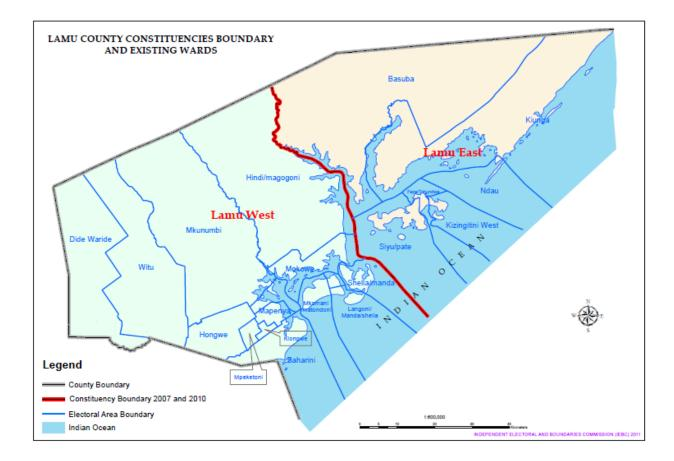
No major issue was raised as concerns the proposed boundaries by IIBRC for the Tana River County.

4.3.6 Lamu County

Public Views	IIBRC Proposals
 Proposals related to Lamu East Constituency It was proposed that two constituencies be created: Lamu East constituency- Include Kisiwa cha Pate, 	Lamu East Constituency Faza-Tchundwa Ward, Ndau Ward, Siyu-Pate Ward, Kizingitini West Ward, Kiunga Ward and Basuba
ndau and Kiwayuu; and ii. Barani constituency - Include Kililana, Magogoni, Kiangwi, Mangai, Baasuba , Barigoni, Milimani, Mkononi, Mvunduni, Rubu, Sendeni, Marereni, Kiunga, Ishakani upto Somali boarder.	Ward of Lamu County.
2. Proposals related to Lamu West Constituency	Lamu West Constituency
 Proposal 1: The status quo be maintained i.e boundaries remain as they are currently. Proposal 2: Split Lamu West constituency into: Lamu Central constituency- Cover Hindu and the proposed Langoni and Mkomani Divisions Lamu west constituency – Cover Witu, Mpeketoni and the proposed Mkunumbi divisions Proposed the creation of a special ward in Lamu Couty council for the marginalized Boni Minority ethnic community. 	Hindi-Magogoni Ward, Kiongwe Ward, Mokowe Ward, Mkomani- Matondoni Ward, Langoni Ward, Mapenya Ward, Hongwe Ward, Shella Manda Ward, Central Ward, Mkunumbi Ward, Baharini Ward, Dide Waride Ward and Witu Ward of Lamu County.
It should include Bargoni, Ndununi. It is proposed Boni ward should be created for BonislBajuni	

(i) Public Presentations and IIBRC Proposals on Constituency Boundaries

(ii) IIBRC Proposed Map for Lamu County



Issues that came up were general in nature referring to all islands in the Indian Ocean and Lake Victoria. It was argued that Geographical features are spread out in large areas separated by water bodies. Secondly that Community of interest, historical, Economic and cultural ties were not considered in the first review and lastly that these areas are difficulty to access.

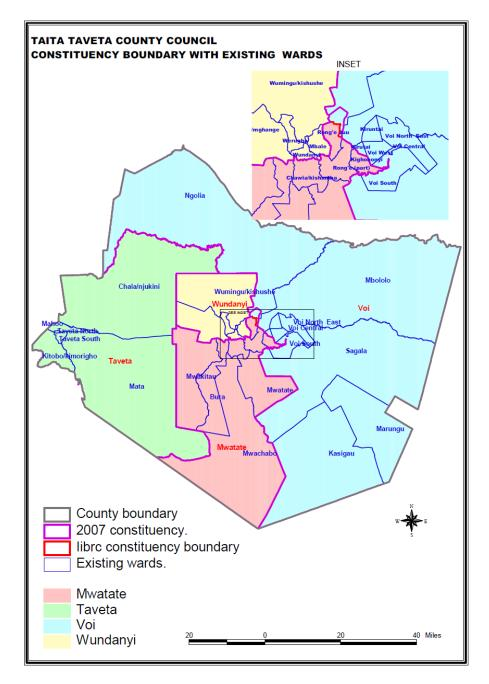
4.3.7 Taita Taveta County

Public Views	IIBRC Proposals
1. Proposals related to Taveta Constituency	<u>Taveta Constituency</u>
• No proposals on the electoral boundaries given	Chala-Njukini Ward, Mboghoni Ward,
	Taveta North Ward, Taveta South Ward,
	Kitobo-Kimorigho Ward, Mahoo Ward

Public Views	IIBRC Proposals
 2. Proposals related to Wundanyi constituency No Proposals submitted 	and Mata Ward of Taita-Taveta County. <u>Wundanyi constituency</u> Wundanyi Ward, Werugha Ward, Wumingu-Kishushe Ward, Mbale Ward, and Mwanda-Mghange Ward of Taita- Taveta County.
 3. Proposals related to Mwatate Constituency The proposal was to split the Constituency into two as indicated below: <i>Ronge</i> (To follow; Mwakishalua, Vigegu kwa Kena ya mwafuali, Ronge Nyika water intake, Zungula Juu, mnyichi Kishamba mbumbunyi, kanisa Morice, Kungu, ngerenyi, Mwafungu S.S, Chawia mruru, Mwatate Stage, Peleleza road, mwatate S. Estate, Mgeno, Nanak quarry, Makajini, Voi River, Kirutai, Ingoja ng'ombe, Voi, kwa mwakishalua; and 	Mwatate Constituency Bura Ward, Mwatate Ward, Kighononyi Ward, Chawia-Kishamba Ward, Ron"ge Kati Ward, Rong"e Juu Ward, Maktau Ward and Mwachabo Ward of Taita- Taveta County.
 <i>ii.</i> Mwatate. 4. Proposals related to voi Constituency Proposal 1. Split Voi constituency to form Voi Town constituency and Voi constituency. <i>Proposal 2</i> Split Voi constituency to form Voi Town constituency- to cover area of Voi municipal jurisdiction including Kirutai, Voi west, Voi central, and Voi North East ward Voi Rural Constituency- Cover Mbololo, Ngalia, Maungu, and Kasiagu. <i>Proposal 3</i> Split Voi constituency to form Voi west constituency to comprise of Mwambirwa and Tausa Divisions and parts of Rong'e Kati proceeding from Mtito Andei based on the 1963 demarcations, going west to Ngulia Safari lodge, Southwards up to Mtwa- Mwagoti following Msau River, through Voi Municipality up to Tsavo National Park at Sala Gate; and 	Voi Constituency Voi Central Ward, Mbololo Ward, Sagala Ward, Ngolia Ward, Kasigau Ward, Voi South Ward, Voi North East Ward, Voi West Ward, Kirutai Ward and Marungu Ward of Taita-Taveta County.
 Voi East Constituency to comprise of Parts of Voi Municipality and Sagalla. <i>Proposal 4</i> Split Voi constituency to: a) Taita central b) Taita East 	

Public Views	IIBRC Proposals
Proposal 5	
 New Tausa constituency to be curved from Tausa and Mwambirwa (from Voi constituency and Mwatete division of Mwatate constituency and Paranga which is in Wundanyi Constituency; <i>Proposal 6</i> 	
• Remain as it is	

(ii) IIBRC Proposed Map for Taita Taveta County



No major issue emerged as a result of the proposals presented by IIBRC in the first review.

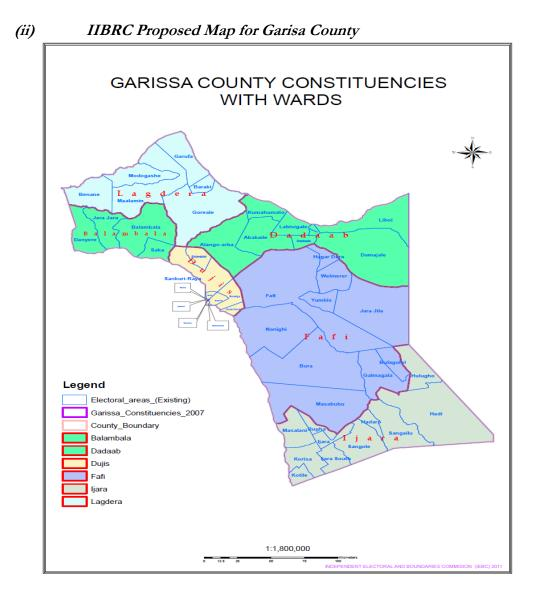
4.3.8 Garissa County

Public Views	IIBRC Proposals
1. Proposals Related to Dujis Constituency	<u>Dujis Constituency</u>

Public Views	IIBRC Proposals
 Four proposals were made as follows: To split the constituency plit into two, Dujis and Garissa Central Constituencies. To split Dujis into Dujis and Garissa North Constituencies To split Dujis into Garissa and Garissa South Constituencies To split Dujis into Garissa Town (or south) and Balambala constituency and for Balambala constituency to be composed of Mbalabala division, Danyere division and the proposed Saka Division; while the former Dujis constituency will be comprised of Central Division which includes Garissa Municipality, Korakora Division and Sankuri Division On the wards, the following proposals were made; Wards for proposed Garissa central constituencies:Biashara Ward, Mashambani, Stadium, Sambul-Garissa Municipal;Garissa County Council-Boralgi, Korkora, Fafi, Yumbis, Hagardera, Welmerer, Jarajilla Wards for Garissa North: Garissa Municipal-Market Ward, Bulla Ward, Jamhuri Ward, Garissa Ndogo, Garissa County Council-Sankuri, Saka Ward, Balambala Ward, Danyere, Shimbireye; Wards for Garisaa South : Garissa Municipal Council; Market Ward, Bulla Ward, Jamhuri Ward, Garissa Ndogo,Garissa County Council; Sankuri Ward, Garisa Ndogo,Garissa County Council; Sankuri Ward, Garisa Ndogo,Garissa County Council; Sankuri Ward, Saka Ward, Balambala Ward, Danyere Ward, Simbul Ward,Garrisa Couty Council; Bor'algi, Korkora Wards, Galmagalla, Bullagolol, Bura, Mansabubu, Nanighi, Kamuthe, Warabe; (v) Sambul ward to be calved from Stadium Ward, Kamuthe; (v) Maendeleo Ward Added to Garissa Municipal Council. 	Biashara Ward, Bulla Ward, Jamuhuri Ward, Market Ward, Mashambani Ward, Stadium Ward, Sankuri/Raya Ward, Kora kora Ward, Shimbirey Ward, Bouralgi and Ward. Balambala Constituency Balambala Ward, Danyere Ward, Jarajilla Ward and Saka Ward of Garissa County.
 2. Proposals Related to Lagdera Constituency Two proposals were made : i). Lagdera constituency to be split into:Lagdera constituency; ii). Lagdera constituency to be split into:Lagdera East constituency- Comprised of Garufa, Baraki, Goreale, Kumahumato, Labisigale, Dagahaley, Dadaab, Abakile, Alango Arba, Dertu,Kulan Liboi, Damajale locations and Lagdera West constituency- Comprised of Madogashe, Ilan, Maalimin, Eldere, Tokojo, Benane Locations 	Lagdera ConstituencyBenaneWard, ModogasheWard, Maalim Ward, GurufaWard, BarakiWard, GurufaWard, BarakiWard andShanta-Abak Ward.Daadab ConstituencyDertuWard, Abakaile Ward,KumahumatoWard, DadaabWard, LabisigaleWard,DagahleyWard, DamajaleWard and LiboiWard ofGarissa County.

Public Views	IIBRC Proposals
3. Proposals Related to Fafi Constituency	Fafi Constituency
 Two proposals were made : <i>i</i>). To split the Constituency into two <i>Fafi and Jarajili constituencies</i>. <i>ii</i>). To re-define the larger Garissa district to come up with three constituencies as follows: 	Mansabubu Ward, Bura Ward, Nanighi Ward, Galmagala Ward, Bulagololl Ward, Jarajilla Ward, Wellmarere
• <i>Fafi Constituency:</i> Hive off half of central division of Gariss stretching from the left flank of Garissa bridge, all centres to the right of Kismayu road, including the centres of Boulargy korakora and join with Jarajila)	e Jumpis ward and Fall Ward.
 Have the eastern bank of the Tanariver stretching from Gariss bridge to KoraKora to be part of Fafi. Make the River Tana to the west of Fafi constituency the border 	
for Tana River district.	I
• Dagega Constituency: To cover Galmagalla Division and th vast Bura.	e
• Have the eastern bank of the Tana River stretching from korakora to Garasweinow be part of the planned Dageg district/constituency.	
• Create Nanighi, Bura, Mansabubu, Galmagalla and Bulla gold divisions for the new Dagega District.	1
• <i>Garissa Constituency:</i> Eastern bank of the tana stretchin from the right flank of Garissa bridge to Danyere be part of new Garissa Constituency/district	
 Create garissa, Sankuri, Saka, Mbalambala and Danyere division for the new Garissa district. N.B Boundaries between Lagdera, Dujis and Fafi constituencies to be clearn 	
demarcated, in order to promote peace.	
Proposals Related to Ijara Constituency	<u>Ijara Constituency</u>
 Two proposals were made : The constituency to be split into two constituencies namely: <i>Hulugho Constituency</i> comprising of Hulugho division Galmagalla, Elkabore location, Hadhi up to Daresaalar location, entire Sangailu division and Songole location, entir Bodhai division upto the Boni forest and parts of Jarajilla, Ruq Adhal and parts of Amuma currently under Fafi constituence but originally were under Ijara. Ijara Constituency comprising of Ijara division, Masalar division, Ruqa division and Kotile division upto Wema location 	h, Ward, Sangole Ward, Ijara South Ward, Sangilu Ward, handaro ward, Hulughop Ward and Hadi Ward.
 ii). The constituency to be split into two constituencies namely: Ijara constituency has the existing constituency which wi constitute Garasweinow, Gababa, Warsame, Sakar, Ananoto Niqha, Ijara, Bothai, Masalani and Kotile divisions; 	11
• Sangailu constituency which will constitute of Hulugho),

Public Views	IIBRC Proposals
Galma Galla and Amuma Divisions,	



a) Ijara Constituency

It was observed that there was discrimination of small clans. The big clans each have a constituency while small clans have only one between them. There was concern over means of communication with poor road network in the constituency. Further there is a minority group (the Boni and Abdulla) who have no representation. It was claimed that the historical ties of Abdulla community were ignored. It was also observed that the boundary between North Eastern province and Coast province need to be addressed. And lastly, the Geographical features such as a major river running through the constituency was not considered. The population of 92,000 in an area of 11,323 sq Km. should have warranted a extra constituency.

b) Fafi Constituency

An issue was raised concerning the boundaries between Fafi and Ijara.

c) Dujis Constituency

An observation was made that IIBRC did not take into account the geographical features in the constituency. Further, the Formula used to come up with protected constituency was termed as unclear. North Eastern Province did not have a protected constituency. Commission did not use all parameters provide in Article 89 of the Constitution. It only applied the population quota.

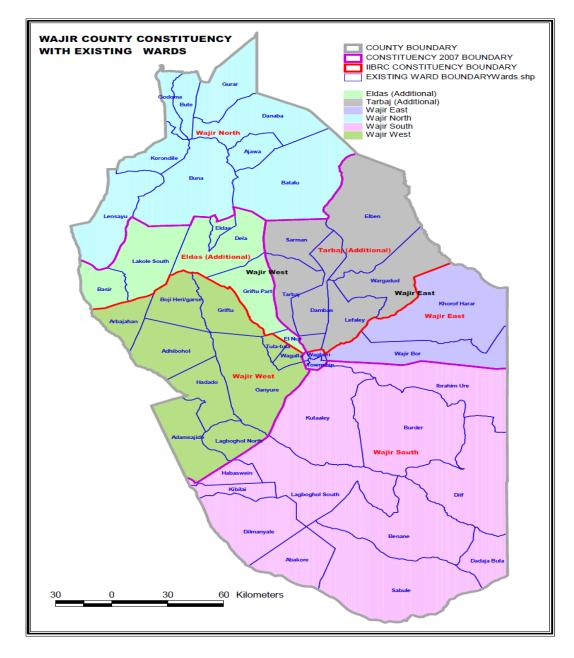
4.3.9 Wajir County

P	ublic \	Views	IIBRC Proposals
1.	-	Sals Related to Wajir North Constituency proposals were made : For the Constituency to remain the same To split Wajir North to Buna constituency and Bute constituency To split Wajir North to Eldas constituency and Wajir North constituency	<u>Wajir North Constituency</u> Buna Ward, Korondille Ward, Lensayu Ward, Batalu ward, Bute Ward, Danaba ward, Ajawa Ward, Godoma Ward and Gurara Ward.
•	On the i). ii). iii). iv). v). vi. vii. vii). viii).	e wards, the following proposals were made: Batalu ward (<i>Follow Butala location wards</i>)Bute – to cover Bute, Bute Goda, and Makutano, Ogorji- to cover Ogorji, Adadi Jole, and Walensatutu, Ajawa- to cover Ajawa location, Gurar- to cover Gurar location, Danaba- to cover Danaba and Qudama locations, Korondille- to over Korondille, Buna- to cover Buna and Malkaggufu, Ingirir-to cover Ingirir, Garsaakey and Chibder, Lensayu- Cover Lensayu and Lakoole	
2.	-	sals Related to Wajir West Constituency	Wajir West Constituency
	1wo j	proposals were made :	Griftu Part (Griftu Township,

Public Views	IIBRC Proposals
 i). Split Wajir West Constituency to Eldas constituency(maintain the current Eldas district boundaries) and Wajir West constituency (maintain the current Wajir West district District boundaries); 	Matho,Fatuma Nur and Kurman Locations)Ward, Tulatula Ward, Wagalla Ward, Logbogol North Ward, Boji Heri-Garse Ward, Ganyure Ward, Hadado
ii). Split Wajir West Constituency to Hadado constituency – comprising of Hadado and Adamasajida divisions; Griftu Constituency	Ward,Ademasajida Ward, Arbjahan Ward and Athibohol Ward.
comprising of Griftu and Arbajahan and Eldas constituency comprising of Eldas, Anole and Elnur division	<u>Eldas Constituency</u> Griftu Part (Balatul Amin, Biad and El Yunis Locations) Ward, Eldas Ward, Lakoley South Ward,
• Ward Proposals Reinstate the following wards Lolakuta North, Barmish, Aden Awale, Boji Heri, Garse, Shanta Abaq, Kukale wards. Subdivision of Wagalla to Wagalla Central and North. Creation of Jira, Griftu Township, Griftu central, Baji, Mathow wards, Bojiyare	Dela Ward, El Nur Ward and Basir Ward of Wajir County.
3. Proposals Related to Wajir East Constituency	Wajir East Constituency
 It was proposed t split Wajir East Constituency into: Tarbaj constituency- Comprising of Tarbaj, Mansa, Sarman and Kutulo division; and Wajir East Constituency- Comprising of Central, Wajir-Bor and Khorof Divisions. 	Township Ward, Wagberi ward, Jogbaru Ward, Barwako Ward, Wajir Bor Ward and Khorof-Harar Ward.
 The following wards were proposed under this proposal. Ali Maow Comprising Maow and Hodhan location; Halane – Comprising Halane and Godade location; Airport – Comprising of Maalim salat, Elmi sub location; Wajir air port, Wajir pri and sec sch, Ministry of water camp and Wajir district Hospital; Kotulo wards consisting of Kotulo and Boji Garas locations; Mansa ward consisting of Mansa and Ogoralle locations; 	<u>Tarbaji Constituency</u> Tarbaj Ward, Dambas Ward, Sarman Ward Elben Ward, Wargadud Ward and Lafaley Ward of Wajir County.
 and Gunana wards- Constituting of Gunana and Burmayo locations 	
 It was also prposed to split wajir East Constituency into: (i) Wajir East Constituency comprising of the entire Mansa division, Kutulo division and Tarbaj divisions; and 	
(ii) Wajir Central Constituency comprising of Central	

Public Views	IIBRC Proposals
Division, Wajir –Bor division and Khorof Harar divisions And the following wards were proposed under this option: Elben ward - Consisting of Elben and Mansa locations and Ogoralle ward - Consisting of Ogoralle and Bur Mayo locations.	
 4. Proposals Related to Wajir South Constituency The constituency to be split into two constituencies namely: Habaswein constituency to be created out of the current constituency and it will constitute of Habaswein, Sabule, Benane divisions and Wajir South constituency which will constitute Diif, Wajir-Bor South and Kulaaley divisions. 	<i>Wajir South Constituency</i> Burder Ward, Diif Ward, Ibrahim Ure Ward, Kulaaley Ward, Kibilai Ward, Ndege Ward, Dilmanyale Ward, Abakore Ward, Lag-Boghol South Ward, Sabule Ward, Benane Ward and Dadaja Bulla Ward.
• The following wards to be created: Burder West, Burder East, Burder CentralLelehey, Shalekey, Wajir-Bor South, Gerilley, Hambalash, Argani, Salel Maa, Sarif, Dagahley, Meri, Kursi, Macheza, Tesorie, Habaswein Township	

(ii) IIBRC Proposed Map for Wajir County



(ii) Emerging Issues (Acording to the JLA Report)

a) Wajir South Constituency.

The emerging issues were: first that the means of communication in the constituency should have be considered. Second that Geographical expanse of the constituency should have been taken into account. Third, the use of projected population was disputed, and lastly, sparsely populated and urban areas were not defined by IIBRC.

b) Wajir East

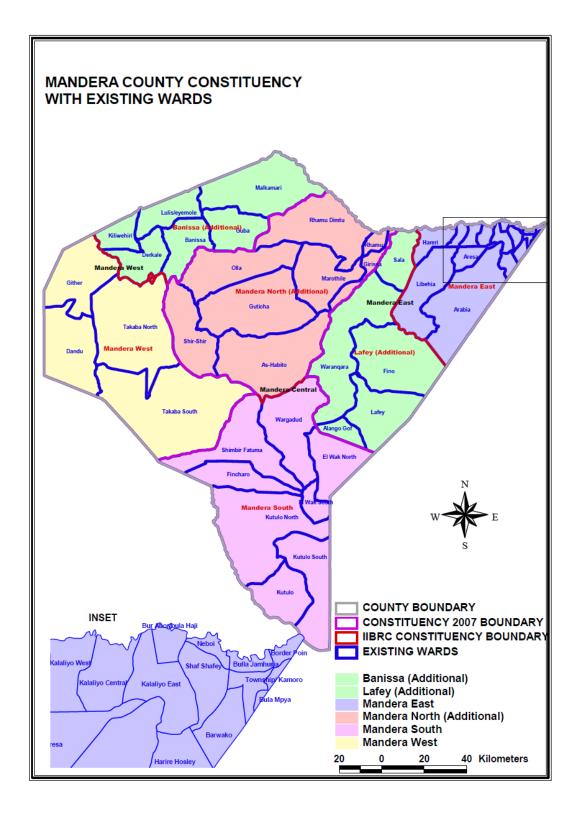
It emerged that the expanse of the constituency was not considered. Second, the Census results were used, and lastly. Minority of interest was not taken into consideration.

4.3.10 Mandera County

Public Views	IIBRC Proposals
 Proposals Related to Mandera West Constituency The constituency to be split into two to produce: (i) Mandera North constituency to be curved out from the current Mandera central and ; 	<u>Mandera West Constituency</u> Takaba North Ward, Takaba South Ward, Gither ward and Dandu Ward.
 (ii) Mandera West –will comprise of the current Rhamu- dimtu, Malkamari and Ashabito divisions. Proposed Wards to be be created: Derkale South, Derkale North, Lulis , Banisa West, Eymole, Kiliwehuri, Goljo, Malka Mari, Guba, garsey, kalicha, shantoley, towfig, tulla doday, kubi, orgowein, sarman, gofa, hullow, makaruqu, choroqo. 	Banisa Constituency Banisa Ward, Derkale Ward, Eymole Ward, Keliwe Hiri Ward, Malkamari Ward and Guba Ward of Mandera County.
2. Proposals Related to Mandera Central Constituency	<u>Mandera North Constituency</u> Rhamu Ward, Girissa Ward,
 Proposal made:- Split the Constituency into two:- (i) Mandera North Constituency (To cover Rhamu, Rhamu Dimtu, Ashabito, Malkamari Divisions); and (ii) Mandera Central Constituency (To cover Kutulo, Qalaqalesa, Elwak and Shimbir Fatuma Divisions) 	Rhamu Ward, Girissa Ward, Yabicho Ward Rhamu Dimtu Ward, Ashabito Ward, Marothile Ward, Guticha Ward, Shirshir Ward, Ola Ward and Wargadud Ward Part (Quramadow location) of Mandera County.
• Proposed Mandera North constituency to cater for the Degodia, Murule and Gareh communities;	<u>Mandera South Constituency</u> Elwak North Ward, Elwak South
 Proposed constituency boundaries to follow the boundaries of the 2 districts in the current Mandera Central constituency; Infrastructural conditions, Poor health care, poor food security and literacy levels key issues necessitating a split. (iii) All the memoranda analyzed propose the creation of Mandera North Constituency as a matter of urgency and utmost necessity. 	Ward, Wargadud Ward Part (Wargadud Town, Wargadud East Locations), Shimbir Fatuma Ward, Fincharo Ward, Kutulo North Ward, Kutulo Ward and Kutulo South of Mandera County.
Proposals related to Mandera East Constituency	Mandera East Constituency

Public Views	IIBRC Proposals
 Several Proposals given:- <i>Proposal 1.</i> Split Mandera East constituency into:- Lafey constituency - will be based on Lafey Division, Warankara Division, Fino Location, Sala Location, Wargadud Ward, Dasheng Wante Ward); Mandera East constituencies Mandera east constituency will be based on Khalalio division, Central division, hareri division, Lebehia division, Arabia location and Omar- Jilaow location. 	Bulla Mpya Ward, Bulla Jamhuria Ward, B.P.1 Ward, Township Ward, Barwako Ward, Shafshefy Ward, Neboi Ward, Garba Goley Ward, Hareri Hosle Ward, Burabor Ward, Bella Ward, Kalalio Ward, Libehia Ward, Aressa Ward, Hareri Ward, and Arabia Ward of Mandera County.
 Proposal 2. Split Mandera East Constituency into: Mandera central will be comprised of the following divisions. Kutulo, Elwak, Shimbir Fatuma, Qalaanqaleesa; Mandera North will be composed of the following divisions; Wargadud, Rhmu, Rhamu Dimtu, Ashabito; Mandera West will be comprised of the following divisions; takaba, Dandu, Gather; Mandera east will be composed of the following divisions; takaba, Dandu, Gather; Mandera east will be composed of the following divisions; takaba, Dandu, Gather; Daua constituency will be composed of the following divisions lafey, Finno, Waranqara, hareri, libahiya; Daua constituency will have central mandera, and Khalalio divisions; and Banisa constituency will consist of banissa malkamari,and kiliwe Hirri divisions. Proposal 3 Split mandera east into Lafey Lafey constituency boundary will be Rhamu-Elwak road on the western side from Dumiga Der to Elwak Town; Elwak Boru Hache Road as its southern boundary from Elwak, on the eastern side will be the Somali border. Khalalio constituency 	Lafey Constituency Alango Ward, Lafey Ward, Warankara Ward, Fino Ward and Sala Ward of Mandera County.
 Proposal 5 Create Dawa Constituency The proposed Dawa constituency is to be curved from the Existing Mandera East Constituency and Khalalio and Central Divisions of Mandera East district. 	

(ii) IIBRC Proposed Map for Mandera County



There was need for more constituencies based on geographical features.

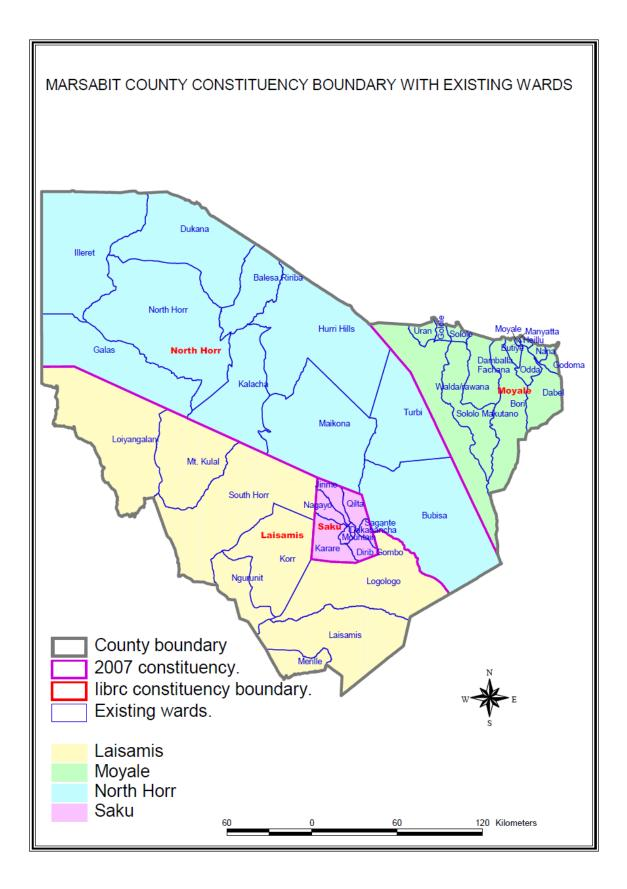
4.3.11 Marsabit County

(i) Public Presentations and IIBRC Proposals on Constituency Boundaries

Public Views	IIBRC Proposals
 Proposals related to Moyale Constituency Split the constituency into 2 as follows: Moyale Constituency Sololo Constituency The boundaries of the above constituencies should follow their current respective district boundaries. 	Moyale Constituency Galole Ward, Gurumesa Ward, Manyatta Ward, Heillu Ward, Butinye Ward, Bori Ward, Uran Ward, Walda-Rawana Ward, Godoma Ward, Nana Ward, Sololo Ward, Sololo Makutano Ward, Odda Ward, Dabel Ward, Dambala – Fachana Ward and Moyale Ward of Marsabit County.
2. Proposals related to North Horr Constituency	North Horr Constituency
 Proposal 1. Split the Constituency into three as indicated below: Chalbi East (to comprise of Turbi Division and Maikona Location covering an area of 13,000 sq km.) Chalbi North (Comprising Dukana division and Hurri Hills Location of Maikona division covering an area of 14,000 sq km); and Chalbi West (comprising of North Horr Division and kalacha location of Maikona division covering an area of 13,000 sq km) Proposal 2. Split the Constituency into two as indicated below: North Horr (Comprising of North Horr and Dukana Divisions); Chalbi East (Comprising Maikona and Torbi Divisions) 	Dukana Ward, North Horr Ward, Ileret Ward, Bubisa Ward, Balesa Ward, Ririba Ward, Galas Ward, Turbi Ward, Hurri Hills Ward, Maikona Ward and Kalacha Ward of Marsabit County.
3. Proposals related to Saku Constituency	Saku Constituency
 Curve some Locations from neighbouring North Horr and Laisamis to add on the small sized Saku Constituency Rename the constituency to MARSABIT constituency 	Mountain Ward, Sagante Ward, Karare Ward, Dakabaricha Ward, Dirib-Gombo Ward, Jarime Ward and Qilta Ward of Marsabit
	County.

D 14	
Proposal 1.	Logologo Ward, Korr Ward,
Split of Laisamis constituency:	Laisamis Ward, South Horr Ward,
• Laisamis Constituency- Comprised of Loglogo, Laisamis,	Mt. Kulal Ward, Loiyangalani
Merille amd ngurunit;	Ward, Ngurunit Ward and Merille
• Hafare/Loiyangalani constituency- Comprised of	Ward of Marsabit County.
Kargi, Korr, Mt. Kulal, South Horr and Loiyangalani	
locations.	
Proposal 2.	
Split of Laisamis constituency to:	
• Marsabit South constituency- Comprise of Merille,	
Laisamis, Logologo, Ngurunit ilaut and Lontolio wards	
• Marsabit west constituency- Comprise of Korr, Kargi,	
South horr, Kulal and Loiyangalani, Balah wards	

(ii) IIBRC Proposed Map for Marsabit County



a) Moyale

It emerged that the population figures used to delineate were unreliable. The means of communication in the region is poor and was not taken into consideration in the first review. Lastly, the population deviation used is too low for sparsely populated.

b) North Horr

The constituency is the largest in the country in terms of size but has a population of only 75,596. The means of communication should have been considered in the delimitation. It was alleged that IIBRC failed to define sparsely populated, urban areas and cities. And lastly, the use of projected population in determining boundaries was disputed since at the time of the census most people had migrated to Somalia (sic) to look for pasture.

c) Laisamis

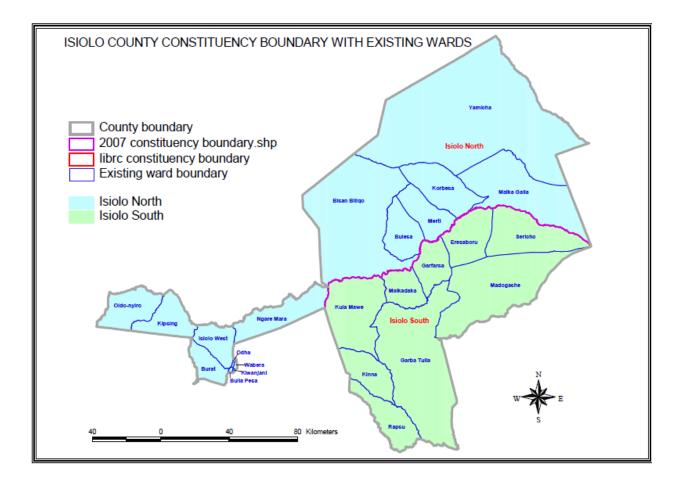
The expansiveness of the constituency was not taken into consideration. The community of interest was not considered. There were unfair census results that were used to determine the population yet some people were not reached due to poor road network. Lastly, there are insufficient wards in Laisamis and the neighboring constituencies.

4.3.12 Isiolo County

Public Views	IIBRC Proposals
1. Proposals related to Isiolo North Constituency	Isiolo North Constituency
 Proposal 1. It was proposed that Isiolo North should remain intact. But should it be divided, it will separate communities who have lived in here for a long time and know no other place. 	Yamicha Ward, Malka Galla Ward, Korbesa Ward, Merti Ward, Bulesa Ward, Bisano-Biliqo Ward, Ngare Mara Ward, Burat Ward, Isiolo West Ward, Odha Ward Wabera
Proposal 2	Ward, Kiwanjani Ward, Bula Pesa Ward, Oldonyiro Ward and
Isiolo North Constituency be divided into 2;	Kipsing Ward, of Isiolo County.
• Isiolo North or Merti Constituency with its HQ at Merti and to encompass the Shaba Game reserve. The	

Public Views	IIBRC Proposals
 constituency shall comprise of Cherab Merti and Proposed Kom divisions; Isiolo Central Constituency with its HQ in Isiolo town and to comprise of Buffallo-Springs game reserve. The constituency to comprise of Central, East, Oldonyiro divisions and the proposed Ngaremara Divison. 	
 2. Proposals related to Isiolo South Constituency Requested the split of Isiolo South on the basis that the Boranas have been marginalised for a long time, though the population is not large enough. Proposal 2 Split Isiolo south into:- 	<i>Isiolo South Constituency</i> Kula Mawe Ward, Kinna Ward, Rapsu Ward, Malkadaka Ward, Garbatulla Ward, Garfarsa Ward, Madogashe Ward, Sericho Ward and Eresaboru Ward of Isiolo County.
Isiolo South (Rename Isiolo South to Garbatulla)and;Sericho constituencies.	

(ii) IIBRC Proposed Map for Isiolo County



No emerging issues.

4.3.13 Meru County

Public Views	IIBRC Proposals
1. Proposals related to Igembe South Constituency	Igembe South Constituency
 Proposal 1. Split the constituency into:- Igembe South and; Igembe Central Constituencies. 	Kiegoi Ward, Maua East Ward, Stadium Ward, Maua South Ward, Giteretu Ward, Giteretu-Achenge Ward, Igembe South West Ward, Igembe South Ward and Igembe
Kangeta and Kiengu divisions will be the basis for Igembe Central constituency while the other four divisions-Maua, Kanuni, Akachiu, Athiru Gaiti; will form Igembe south constituency.	South East Ward of Meru County. <u>Igembe Central Constituency</u>

Public Views	IIBRC Proposals
 Proposal 2. Split igembe South into:- Igembe South and; Igembe West Constituencies That igembe west will cover Kangeta and Kiengu divisions; while the proposed Igembe South Constituency will cover; Maua, Kanuni, Akachu, Athiru Gaiti divisions. 	Igembe East ward, Maua North Ward, Maili Tatu Ward, Njia Ward, Kangeta Ward Akirang'ondu Ward, Athiru Rujine Ward and Kawiru of Meru County.
 2. Proposals related to Igembe North Constituency It was proposed that it should be split to get 2 more constituencies or at worst 1. Proposal 1. Split igembe North Constituency into Laare Constituency and; Mutuati constituency 	Igembe North Constituency Antuambui Ward, Ntunenene Ward, Naathu Ward, Antubetwe Kiongo Ward, Amuathi II Ward and Amuathi I Ward of Meru County.
That the proposed Laare constituency will comprise of Laare Division (Akirang'ondu, Antuambui, Ntunene locations); Ndoleli division (Athiru rujine, Kawiru locations). Mutuati constituency will comprise of Mutuati Division (Kabachi and Naathu Locations); Ndoleli division (Luciutu, A/Kiongo Locations)	
 Proposal 2. Split igembe North into:- Igembe North and; Igembe Central constituencies That the proposed Igembe North Constituency will be comprised of Kabachi, Naathi, and Luciuti Locations. 	
That the proposed Igembe Central Constituency will comprise of Akirang'ondu, Antuambui, Ntunene Athiru Ruujine and Kawiru Locations.	Tinania West Constituency
 3. Proposals related to Tigania West Constituency All the wards should revert to the old wards before the 2002 general election; 	<i>Tigania West Constituency</i> Kianjai Ward, Mituntu Ward, Thinyaine-Nchoro Ward, Athwana- Rwanda Ward, Nkomo Ward, Kitheo Ward and Mbeu Ward of Meru County.
4. Proposals related to Tigania East Constituency	<u>Tigania East Constituency</u>

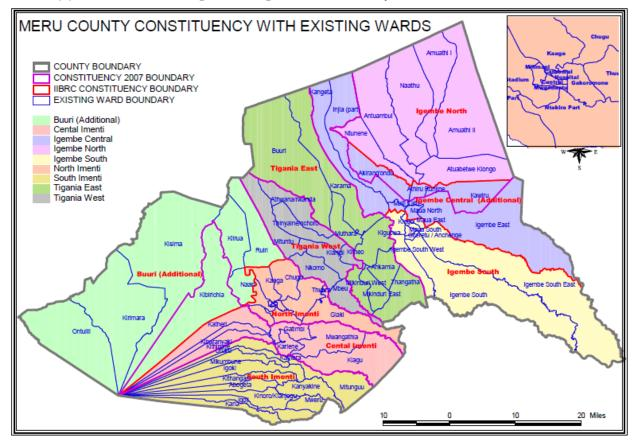
Public Views	IIBRC Proposals
 Create a new consituency on the strength of expansiveness of the constituency and high population. Proposal 1. Merge Tigania West and Tigania East and curve out an extra constituency 	Muthara Ward, Buuri Ward, Karama Ward, Kigucwa Ward, Ankamia Ward, Mikinduri East Ward, Mikinduri West Ward and Thangatha Ward of Meru County.
 Proposal 2. Tigania constituency to be split into: 1. Tigania North constituency- Comprise Karama and Tigania North(Muthara) divisions; Tigania East constituency – Tigania central and Tigania East divisions 	
 Proposal 3. Tigania East and West boundaries to be adjusted to create 1. Tigania East constituency- Comprise Buuri, Muthara, Karama, Kigucwa, Ankamia, thangatha, Mikinduri East 	
 wards 2. Tigania West constituency- Comprise Mikinduri west, Mbeu, Kitheo, Uringu; 3. Tigania central constituency- Comprise Mituntu, Kianjai, Akithi, Rwanda/Athwana 5. Proposals related to North Imenti Constituency 	North Imenti Constituency
 Proposal 1. Create Buuri Constituency That Buuri constituency follow the boundary of the newly created Buuri district. 	Thuura Ward, Giaki Ward, Nthimbiri Part Ward, Chugu Ward, Ntakira Part Ward, Nthimbiri Part Ward, Kaaga Ward, Ngakurumune Ward, Stadium Ward, Milimani
 Proposal 2. Split North Imenti into:-Imenti North, Buuri East and Buuri West constituencies. Imenti North constituency will cover Nyaki, Ntima, and meru municipality divisions. 	Ward, Cathedral Ward, Central Ward, Commercial Ward, Hospital Ward and Mwendatu Ward of Meru County.
 Buuri east will cover naari, Kiirua, ruiri, Rwareera divisions and Buuri west will comprise of Ontulili, Kirimaara, ngusishi and kisima Divisions. 	Buuri Constituency Kibirichia Ward, Ntugi Ward, Naari Ward, Kiirua Ward, Ruiri Ward, Kirimara Ward, Kisima Ward and Ontulili Wards of Meru County.
Proposal 3. Timau, North imenti and Buuri constituency	
Proposal 4.	
Option 1:	

Public Views	IIBRC Proposals
Split Imenti North constituency into;North Imenti and;Ruguru constituencies.	
 Option 2: Split the constituency into:- Ruguru (composed of Buuri East and West Districts) and; Gaiti (Comprised of the current North Imenti Constituency. Proposal 5 Option 1 Imenti North, Buuri, Meru Urban(Municipality) Option 2 Buuri Imenti North as per present boundary 6. Proposals related to Central Imenti Constituency 	Central Imenti Constituency
 It was proposed that since the population was high, it should be split. Proposal 1. Proposed that Imenti central to be split to: Abothuguchi East Constituency- Comprised Abothuguchi central, Abothuguchi East, Kiagu, Kiija (to be delineated from from current Kiagu division); Central Imenti constituency Proposal 2. Abothuguchi East constituency- Former Abothuguchi East division; Abothuguchi west constituency- former Abothuguchi 	Kiagu Ward, Uruku Ward, Kithirune Ward, Kibaranyaki Ward, Gatimbi Ward, Katheri Ward, Kariene Ward and Mwangathia Ward of Meru County.
 west division. Proposal 3. Imenti central to be split to: Meru central west constituency and; Meru central east constituency 7. Proposals related to South Imenti Constituency Split the Constituency into two as indicated below: Nkuene Constituency (Comprising Nkuene & 	<u>South Imenti Constituency</u> Mitunguu Ward, Mikumbune Ward, Igoki Ward, Kathera Ward, Mweru

Public Views	IIBRC Proposals
Mitunguu Divisions); and 2. South Imenti Constituency (Abogeta West, Abogeta East, Igoji East and Igoji West.	Ward, Karia Ward, Kanyakine Ward, Kinoro-Kianjogu Ward, Abogeta Ward, Kithangari Ward and Igoji Ward of Meru County.

(ii)

IIBRC Proposed Map for Meru County



(ii) Emerging Issues (Acording to the JLA Report)

Imenti North.

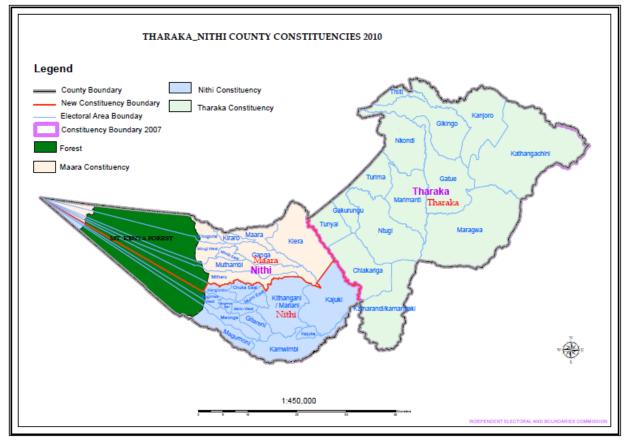
The consultation was not all inclusive. Interested parties were not consulted widely hence moving to wards from central Imenti to the newly created Buuri Constituency. This was against the community's wish. Some of the wards are not named correctly.

4.3.14 Tharaka Nithi

Public Views	IIBRC Proposals
 Proposals related to Nithi Constituency Nithi Constituency is the largest constituency in Eastern Province as per the 2007 registered voters with 123,972. Proposal 1. Split the Constituency into two as indicated below: Meru South Constituency: Comprising of Magumoni, Chuka, Mwonge, Mariani and Igambang'ombe Divisions; Maara Constituency: Comprising of Mwimbi, Muthambi, Ganga, Chogoria and Mitheru divisions Proposal 2. Split the Constituency into five as indicated below: Igambang'ombe constituency: Comprising of Ligambangombe Division Chuka Constituency: Comprising of Chuka and Mariani Divisions Magumoni constituency: Comprising of magumoni and Mwonge divisions 	 IIBRC Proposals <u>Nithi Constituency</u> Kiang'ondu Ward, Chuka East Ward, Muiru East Ward, Muiru West Ward, Mugirirwa East Ward, Mugirirwa West Ward, Mwoge Ward, Githarene Ward, Thuita Ward, Mukuuni Ward, Kamwinbi Ward, Kithangani-Mariani Ward and Kajuki Ward of Tharaka–Nithi County. <u>Maara Constiuency</u> Chogoria Ward, Kiraru Ward, Maara Ward, Kiera Ward, Ganga Ward, Murugi East Ward, Murugi West Ward, Muthambi Ward, Gitije ward and Mitheru Ward of Tharaka-Nithi County.
 Muthambi Constituency: Comprising of Muthambi and Mitheru divisions Mwimbi Constituency: Comprising of Mwimbi, Chogoria, Ganga Divisions. 	
 Proposal 3. Split the Constituency into three as indicated below: 1. Igambangombe Constituency: 	
 Inganibaligonibe constituency: Comprising of Igambangombe Chuka Constituency: comprising of Magumoni, chukka, Mwonge and Mariani Divisions; Maara Constituency: comprising of Mwimbi, Muthambi, Ganga, Chogoria and 	
Mwimbi, Muthambi, Ganga, Chogoria and Mitheru Divisions	

Public Views	IIBRC Proposals
2. Proposals related to Tharaka	Tharaka Constiuency
Constiuency	Thiiti Ward, Gikingo Ward, Mwanyani Ward, Nkondi
• Proposal tp create three constituencies	Ward, Kajoro Ward, Kathangachini Ward,
because the people of tharaka are highly	Gatwe Ward, Turima Ward, Marimannti Ward,
marginalised and oppressed by their	Gakurungu Ward, Tungi Ward, Maragwa Ward, Tuyai
neighbours.	Ward, Chakariga Ward and Kamaragi-Kamanyaki
Split Tharaka constituency to	Ward of Tharaka-Nithi County.
• North Tharaka constituency - Follow	
North Tharaka district boundaries; and	
• South Tharaka constituency – Follow	
south Tharaka district boundaries	

(ii) IIBRC Proposed Map for Tharaka Nithi County



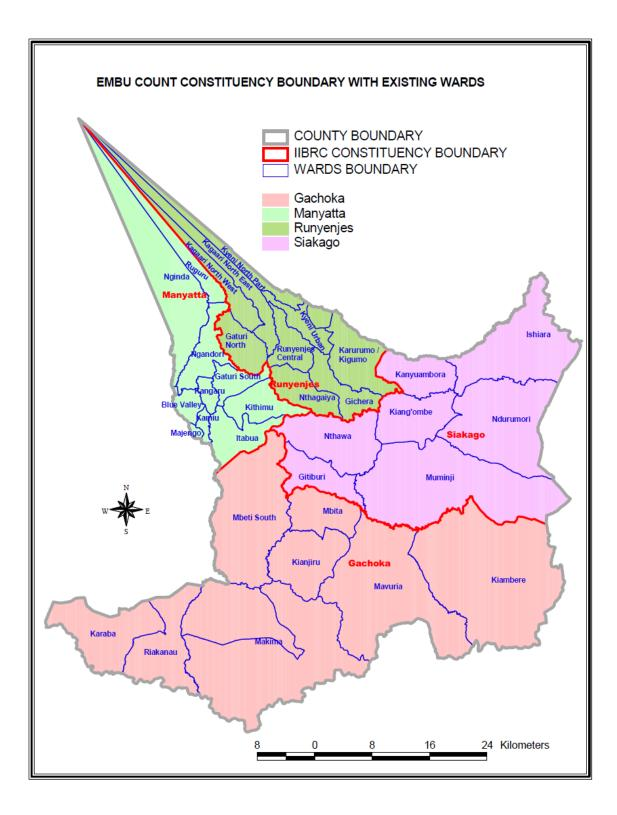
(ii) Emerging Issues (Acording to the JLA Report)

4.3.15 Embu County

_			
P	ublic Views	IIBRC Proposals	
1.	Proposals related to Manyatta Constituency	<u>Manyatta Constituency</u>	
٠	No major proposals	Ngandori Ward, Nginda Ward,	
		Ruguru Ward, Gaturi South Ward,	
		Kithimu Ward, Njukiri Ward, Blue	
		Valley Ward, Majengo Ward, Kamiu Ward, Matakari Ward, Kangaru	
		Ward and Itabua Ward of Embu	
		County.	
		County.	
2.	Proposals related to Runyenjes Constituency	Runvenjes Constituency	
2.	1 2, 2	Nthangaiya Ward, Gaturi North	
•	No major proposals	Ward, Kagaari North East Ward,	
		Kagaari North West Ward,	
		Runyenjes Central Ward, Kieni	
		North Ward, Kieni Urban Ward,	
		Karurumo-Kigumo Ward of Embu	
		County.	
3.	Proposals related to Gachoka Constituency	Gachoka Constituency	
٠	No major proposals	Kiambere Ward, Kianjiru Ward,	
		Mavuria Ward, Mbeti South Ward,	
		Karaba Ward, Riakanau Ward and	
-		Makima Ward of Embu County.	
4.	Proposals related to Siakago Constituency	Siakago Constituency	
•	No major proposals	Ishiara Ward, Kanyuambora Ward,	
		Kiangombe Ward, Ndurumori Ward,	
		Nthawa Ward, Muminji Ward and	
		Gituguri Ward of Embu County.	

(i) Public Presentations and IIBRC Proposals on Constituency Boundaries

(ii) IIBRC Proposed Map for Embu County



No emerging issues.

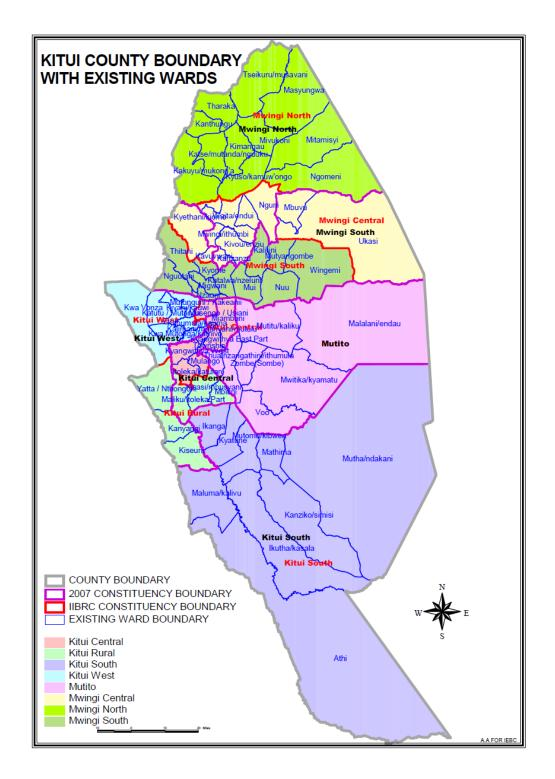
4.3.16 Kitui County

(i) Public Presentations and IIBRC Proposals on Constituency Boundaries

Public Views	IIBRC Proposals
1. Proposals related to Mwingi North Constituency Option 1	Mwingi North Constituency
• Curve a third constituency from Mwingi South an Mwingi North and name it Mwingi Central.	d Tseikuru-Musavani Ward Masyungwa Ward, Tharaka Ward, Mivukoni Ward, Kanthungu Ward, Kathe- Mtanda-Nguuku Ward, Ngomeni Ward, Kakuyu- Mkonga Ward, Kimangau Ward Kyuso-Kamuwongo Ward and Mitamisyi Ward of Kitu County.
	Mwingi Central Constituency Waita-Endui Ward, Mwingi-Ithumbi Ward, Enziu-Kivou Ward, Kanzanzu Ward, Nguni Ward, Ukasi Ward Kyethani-Kyomo Ward, Kavuvwan Ward and Mbuvu Ward of Kitu County.
 Proposals related to Mwingi South Constituency Convert all the 6 districts into constituencies:- Kyuse Tseikuru, Mumoni, Mwingi East, Mwingi Centra Mwigwani 	Mwingi South Constituency Wingemi Ward, Mutyangome Ward
 3. Proposals related to Kitui West Constituency Spilt the constituency into two constituencies:- Kitui North; and Lower Yatta. 	Kitui West ConstituencyKakeani-Mutonguni Ward, Katutu-Mutunda Ward, Kivani-Kauwi Ward,Kwa-Mutonga-KathivoKalimani-Matinyani-MutuluWard,Kithumula-KaumaWard andKwaVonza Ward Yatta of Kitui County.
	<u>Kitui Rural Constituency</u> Itoleka-Katulani Ward, Yatta- Ntonguni Ward, Kanyangi Ward, Kiseuni Ward, Maliku-Itoleka Ward, Kisasi Ward, Mbitini Ward and

Public Views	IIBRC Proposals
 4. Proposals related to Kitui Central Constituency Proposed to split into three:- Kitui Central Mulango Kisasi 	Mbusiyani Ward of Kitui CountyKitui Central ConstituencyTownship Ward, Kyangwithya WestWard, Mulango Ward, Musengo-Usiani Ward, Miambani Ward,Kaveta Ward and Kyangwithya EastWard of Kitui County.
 5. Proposals related to Mutito Constituency Proposals presented requested for a split to form two constituencies:- Nzambani Mtito 	Mutito ConstituencyKyanika Ward, Thua-Nzagathi-Ithumula Ward, Sombe Ward,Malalani-Endau Ward, Mwitika-Kyamatu Ward, Mutito-Kaliku Wardand Voo Ward of Kitui County.
 6. Proposals related to Kitui South Constituency Proposed to split into two:- Ikutha Constituency Mutomo Constituency 	Kitui South ConstituencyIkanga Ward, Mutomo-KibweaWard, Mutha-Ndakani Ward,Maluma-Kalivu Ward, KyatuneWard, Athi Ward, Kanziku-SimisiWard, Mathima Ward and Ikutha-Kasala Ward of Kitui County.

(ii) IIBRC Proposed Map for Kitui County



a) Kitui South

The area is vast and covers 12.544sq.km with a population of 166,050. The Means of communication are poor and this is characterized by a poor road network due to historical neglect and vastness of the area. Based on the Population Quota, the constituency should be categorized as sparsely populated since the population density is 13 people/sq km.

b) Mwingi South

The Means of communication are poor in the constituency. Consultations with all interested parties were not adequately done. A new constituency, Mwingi Central was created in the middle of Mwingi South, leaving two portions of Mwingi without a means of communication from the rest. The boundaries need to be redrawn per the residents' views.

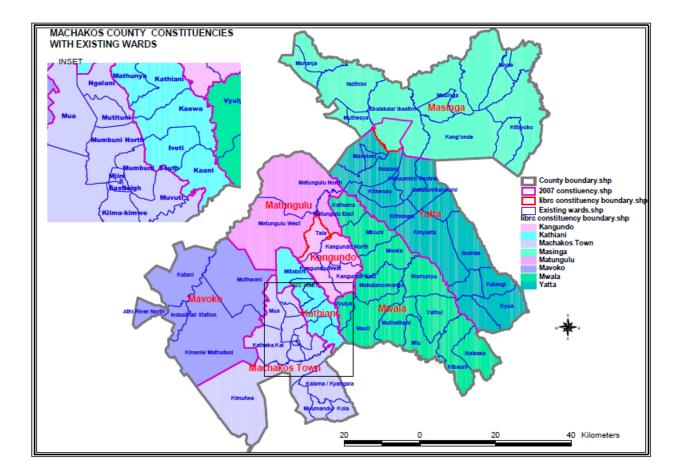
4.3.17 Machakos County

Pi	ublic Views	IIBRC Proposals
1.	 Proposals related to Masinga Constituency Requested a new constituency to be curved out of Masinga to take care of Ndithini Division. Create Masinga constituency and Ndithini constituency 	<u>Masinga Constituency</u> Masinga Ward, Kivaa Ward, Kithyoko Ward, Kangonde Ward, Ekalakala- Ikatini Ward, Mananja Ward, Ndithini Ward and Muthesyia Ward of Machakos County.
2. •	Proposals related to Yatta Constituency Split Yatta into two due to its expansive nature and thus bring services closer to the people. Form Yatta Constituency and Katangi Constituency.	<u>Yatta Constituency</u> Ndalani Ward, Kinyaata Ward, Katangi Ward, Ikombe Ward, Mavoloni Ward,Kakuumini-Central Ward, Katulani-Kaluluini Ward, Kithimani Ward, Kithendu Ward, Kyua Ward of Machakos County.
3. •	Proposals related to Kangundo Constituency Split Kangundo into 2 due to high population and	<i>Kangundo Constituency</i> Kangundo North Ward, Kangundo
•	expansiveness. This should create <i>Kangundo Constituency and</i> <i>Matungulu Constituency</i>	East Ward and Kangundo West Ward of Machakos County.
		Matungulu Constituency Matungulu North Ward, Matungulu West Ward and Matungulu East Ward of Machakos County.
4.	Proposals related to Kathiani Constituency	Kathiani Constituency
•	To be split into two citing high population growth and influx of land buyers from neighbouring Nairobi. The boundary can be the Komarocks road.	Mitaboni Ward, Mathunya Ward, Kathiani Ward, Kaewa Ward,Iveti Ward and Kaani Ward of Machakos County.

(i) Public Presentations and IIBRC Proposals on Constituency Boundaries

Public Views	IIBRC Proposals
 Create Kathiani and Athi River Constituency. 5. Proposals related to Machakos Town Constituency Option 1 Split into two with the boundary being Mwania River up to Kyanzaasu to the East and Kapiti ranch along the railwayline to the west to form Machakos and Kalama Constituency Option 2 Split into two to form Machakos Town South and Machakos Town north Constituencies. 	Mavoko ConstituencyAthi River North Ward, Katani Ward,Industrial-Station Ward, MakadaraWard, Sophia-Kenya Meat Ward,Kinanie-Mathatani Ward andMuthwani Ward of MachakosCounty.Machakos Town ConstituencyKalama-Kiyangala Ward, Muumandu-Kola Ward, Ngelani Ward, KimutwaWard, Kiima-Kimwe Ward, MutituniWard, Mua Ward, Mumbuni NorthWard, MuumbuniSouth Ward,Katheka Kai Ward, Mjini Ward,Eastleigh Ward and Muvuti Ward ofMachakos County.
 6. Proposals related to Mwala Constituency Mwala may not qualify to be split and can wait for the next review. The residents of Mwala however stated that they do not want any part of Mwala to be taken to any other constituency. Alternatively, if it split, then form <i>Mwala Constituency and Yathui Constituency</i> 	<u>Mwala Constituency</u> Mbiuni Ward, Mwala Ward, Masii Ward, Vyulya Ward, Muthetheni Ward, Wamunyu Ward, Kibauni Ward, Makutano-Mango Ward, Kathama Ward, Miu Ward, Yathui Ward and Ikalaasa Ward of Machakos County.

(ii) IIBRC Proposed Map for Machakos County



No issues emerged from the IIBRC Report and recommendations.

4.3.18 Makueni County

(i) Public Presentations and IIBRC Proposals on Constituency Boundaries

Ρι	iblic Views	IIBRC Proposals
1.	Proposals related to Mbooni Constituency	<u>Mbooni Constituency</u>
•	 Split Mbooni constituency to: <i>Mbooni east</i>- Comprise Kisau , Kalawa division and proposed Kako location; <i>Mbooni west</i>- Mbooni and Tulimani divisions. 	Tulimani Ward, Kyuu-Nzeveni Ward, Kithungo-Kitundu Ward ,Kako Ward, Kiteta Ward, Waia Ward,Mutitu-Uthiuni Ward,Kalawani Ward of Makueni County.
2.	Proposals related to Kilome Constituency	Kilome Constituency
•	It was proposed that that it remains as it is now	Kasikeu-Mumela Ward, Mukaa Ward, Kalanzoni-Kiima Kiu Ward, Kiou Ward and Kitaingo Ward of

Public Views	IIBRC Proposals
	Makueni County.
 3. Proposals related to Kaiti Constituency That, the constituency to be split into two constituencies namely: Kilungu constituency to cover Kithembe, Kilungu And Ilima divisions; Kaiti constituency to cover Kaiti, Kee, Wote And Mumbuni divisions 	<u>Kaiti Constituency</u> Kithembe Ward, Ukia-Iuani Ward, Watema-Kee-Kivani Ward, Kaumoni Ward, Kikoko Ward and Kilungu- Ilima Ward of Makueni County.
 Proposals related to Makueni Constituency The constituency to be split into three constituencies namely: Makueni constituency will cover the lower region comprising of kathonzweni district and wote division and will cover the following wards wote, kikumini, muvau, nziu and the proposed Mumbuni, mwaani, kambi mawe wards; Nzauni constituency which will cover the upper region comprising of the current nzaui district and will cover the following wards mbitini, mulala, kalamba, kilili, nguu and the proposed Wolwa, kyemundu, email, nzaui, ikangavya wards; Manguu constituency which will constitute makindu division of kibwezi constituency and nguu division of makueni constituency and its centre will be in makindu town. 	<u>Makueni Constituency</u> Mavindini Ward, Wote Ward, Muvau Ward, Kathonzweni Ward Kikumini Ward, Kanthuni-Kithuki Ward, Mbuvo-Kitise Ward and Nziu Ward of Makueni County.
 5. Proposals related to Kibwezi Constituency Option 1 The constituency to be split into two constituencies namely: Makindu constituency will constitute makindu district with makindu, nguumo, muuni and kavete divisions Kibwezi constituency will constitute kibwezi district with kibwezi, machinery and mtito andei divisions; Nb: the boundary should follow the current administrative units' boundaries between the two districts Option 2 The constituency to be split into three constituencies namely: Kibwezi west constituency to cover the old makindu, kikumbulyu, and kinyambu areas; Kibwezi east constituency to cover masongaleni, utithi and mtito andei areas; Manguu constituency which will constitute makindu division of kibwezi and nguu division of makueni 	Kibwezi West Constituency Twaandu-Kiboko Ward, Kithumba- Kalamba ward, Makindu Ward, Nguu Ward, Nguumo Ward, Mbitini Ward, Nzaui-Kilili Ward, Mulala- Emali Ward, and Masumba Ward of Makueni County. Kibwezi East Constituency Masongaleni Ward, Mtito Andei East Ward, Mtito Andei Ward, Kinyambu Ward Kikumbulyu South Ward, Kikumbulyu North Ward, Mtito Andei West Ward, Ivingoni- Mang''elete Ward, Kambu Ward, Kathekani-Darajani Ward and Kinyambu Ward of Makueni County.



a) Makueni Constituency.

It emerged that Community of interest, Historical, Economical and cultural ties were not considered in dealing with Makueni Constituency proposals. The proposed boundaries for kibwezi West Constituency and the shifting of Nzauni District to Kibwezi Constituency were created against community wishes and will likely cause disharmony. The National Population Quota was not as used since Makueni with a population of 224,613 and an area of 1,571.90 sq.km, it was not split while other areas with less people were split.

4.3.19 Nyandarua County

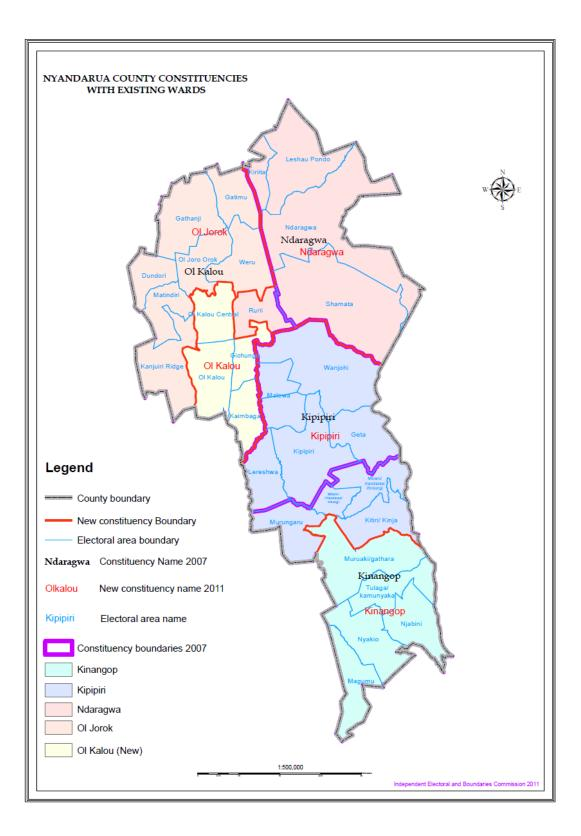
Public Presentations and IIBRC Proposals on Constituency Boundaries

P	ublic	Views	IIBRC Proposals
1.	Prop	osals Related to Kinagop Constituency	Kinangop Constituency
•	Prope	osals were made was to split the constituency into	Muraki Gathara Ward, Tulaga-Kamun
	two to	o create:	yaka Ward, Njabini Ward, Nyakio
	i).	South Kinangop (with 6wards)	ward, magumu Ward and Nyandarua
	ii).	North Kinangop (with 5wards)	County.
•	The b	oundary should be along the escarpment	
2.	Prop	osals Related to Kipipiri Constituency	Kipiriri Constituency
			Wanjohi Ward, Kipiriri Ward,
	Ν	o proposals were made.	Lereshwa Ward, Geta Ward, Malewa
			Ward, Kitiri-Kinja Ward, Mikaro-
			Nandarasi-Mkungi Ward and
			Murungaru Ward.
3.	Prop	osals Related to Ol Kalau Constituency	Ol Kalau Constituency
	-		Ol kalau Ward, Kaimbaga Ward,
•	Two	proposals were put forward:	Gichungo Ward,and ol Kalau Central Ward.
	i).	That the three operational districts of	
		Nyandarua West (Chamuka), Nyandarua	
		Central and Milangine to be made	
		constituencies.	<u><i>Ol-Jorok Constituency</i></u> Kanjuiri Ridge Ward, Matindiri Ward,
	ii).	To split Olkalau into two, namely	Dundori Ward, Ol Jorok Ward, Weru Ward, Gatimu Ward and Gathanji
		a. Ol-Kalau Constituency (Comprising	Ward of Nyandarua County.
		Dundori, Matindiri, Kanjuiri ridge, Munyeki,	
		Kiambogo and Gichugo wards); and	
		b. Ol-Jorok Constituency (Comprising of	
		Gatimu, Gathanji, Weru, Ol-Jorok, Rurii and	

⁽i)

Pı	ublic Views	IIBRC Proposals
	Central wards)	
•	On the wards the proposal was to make all locations wards.	
4.	Proposals Related to Ndaragwa Constituency	<u>Ndaragwa Constituency</u> Rurii Ward, Shamata Ward, Ndaragwa
•	Split Ndaragwa into two as follows:	Ward, Leshau Pondo Ward and
	i). Shamata Constituency :comprising of Shamata,	Kiriita Ward.
	Kanyagia Locations and iriani, Mairokuni,	
	Simbara, Pesi and Kihara Sub-locations); and	
	ii). Ndaragwa Constituency: comprising Kahutha,	
	Kirigo, Leshau, kiriita and Mathingira Locations.	
•	The boundary between Kipipiri and Ndaragwa	
	Constituencies remain Malewa River.	
•	On the wards, it was suggested that:	
	i). More wards to be created to include Karandi,	
	Mathingira, Kiriogo and Kanyagia ward.	
	vaso-Narok East ward be transferred to Ndaragwa nstituency.	

(ii) IIBRC Proposed Map for Nyandarua County



a) Kinagop

Residents felt their presentations were ignored by IIBRC. Further, Historical ties were not considered since half of the constituency was moved to Kipipiri Constituency. , Geographical feature not put into consideration in the first review. Some areas are in Naivasha although it gets services from Kinangop.

b) Ndaragwa

The Formula used was not proper since Ndaragwa has a similar population with other constituencies such as Kipipiri but it was not given a constituency.

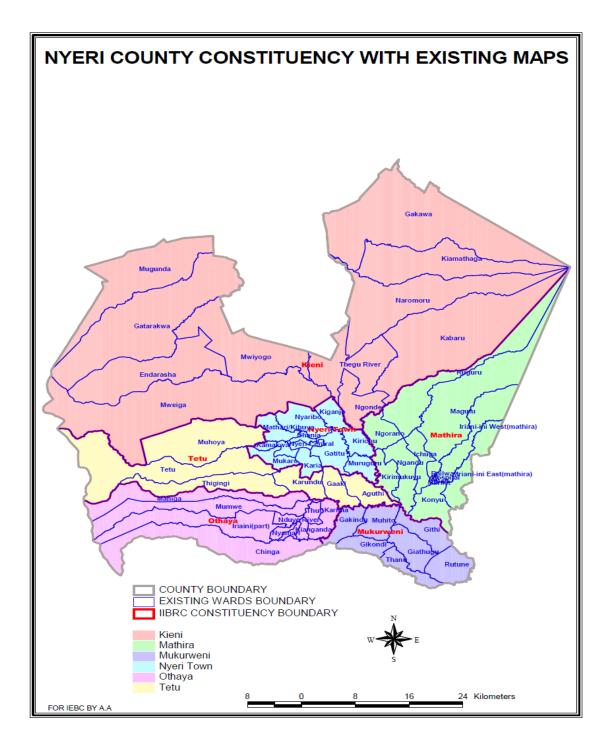
4.3.20 Nyeri County

(i) Public Presentations and IIBRC Proposals on Constituency Boundaries

Public Views	IIBRC Proposals
 Proposals Related to Nyeri Town Constituency Three proposals were made for the delimitation of Nyeri Town Constituency. Proposal 1. To split Nyeri Town Constituency into Nyeri Central Constituency to have the following wards: Central, Chania, Gatitu, Karia/Giachamwenge, Kamakwa, and Mukaro wards; and 	Nyeri Town Constituency Chania Ward, Gatito Ward, Karia Ward, Kamakwa Ward, Muruguru Ward, Nyaribo Ward, Kiganjo Ward, Kirichu Ward, Mukaro Ward, Mathari-Kihuyo Ward and Nyeri Central Ward.
 Nyeri North Constituency comprising Mathari ward, Nyaribo ward, Kiganjo, Kirichu, Muruguru wards. Proposal 2. Split Nyeri Town Constituency into: Lower Nyeri Municipality; and Upper Nyeri Municipality Proposal 3. Split Nyeri Town Constituency into: Nyeri East Constituency, Nyeri West Constituency; and Nyeri Central Constituency. 	
 2. Proposals Related to Othaya Constituency Split the constituency into two as follows: i). Othaya North :comprising Iria-ini, Mumwe and mahiga Locations; and 	Othaya Constituency Nyamari Ward, Kanyange Ward, Kianganda Ward, Karima Ward,Chinga Ward, Mahiga Ward, Nduie River Ward,Thuti Ward,

Public Views	IIBRC Proposals
 ii). Othaya South : comprising Karima, Chinga North and Chinga South locations. On the wards, the following suggestion were forwarded: subdivide the County Council wards into two each as follows:Mahiga (Mahiga East &West), Mumwe (Mumwe East &West), Karima (Karima South & North), Iria-ini (Iria-ini North & South) Chinga 	Mumwe Ward, Rutune ward, karima Ward and Irainin(Part) Ward.
(Chinga North &South) 3. Proposals Related to Mukurweini Constituency	Mukurweini Constituency
 No proposals were made. 	Gakindu Ward, Muhito Ward, Githi Ward, Gikondi Ward, Giathugu Ward, Rutune Ward and Thanu Ward.
 4. Proposals Related to Mathira Constituency The Constituency to be split into two; Mathira East Constituency comprising of Gatei, Gitunduti, Gikumo, Gathehu/Ragati Kaguyu/Thegenge/Kiaguthu/Gatundu, Kiamwangi/Chehe/Kairia/Baricho/Mukore/Gachuku, Karindundu/Gakuyu, Karatina; Mathira West Constituency comprising of the following wards: Ngorano, Iruri/Sagana, Kiamwangi/Ruturu, Ichuga/Itiati,Thaithi, Ngaini, Mutathiini, Kiria, Mbogoini/Thiu, Ngandu/Gachuiro 	<u>Mathira Constituency</u> Residential Ward, Commercial Ward, Market Ward, Stadium Ward, Railway Ward, Hospital ward, Konyu Ward, Iria-ini West(Mathira) ward, Ngorano Ward, Kirimukuyu Ward, Ruguru Ward, Ngandu Ward, Ichuga Ward, Magutu Ward, and Iria-ini East (Mathira).
5. Proposals Related to Tetu Constituency	Tetu Constituency
• To split into 3 as follows: Tetu East Constituency, Tetu West Constituency and Tetu Central Constituency.	Aguthi Ward, Tetu Ward, Muhoya Ward, Gaaki Ward, Karundu ward and Thigingi Ward.
6. Proposals Related to Kieni Constituency	<u>Kieni Constituency</u>
 The proposal put forward for Kieni East is to split it into two constituencies. Kieni East Constituency and Kieni West following the district boundaries. 	Gakwa Ward, Naromoru Ward, Kiamathaga Ward, Kabaru Ward,

(ii) IIBRC Proposed Map for Nyeri County



a) Kieni

The Geographical features were not considered in the first review by IIBRC.

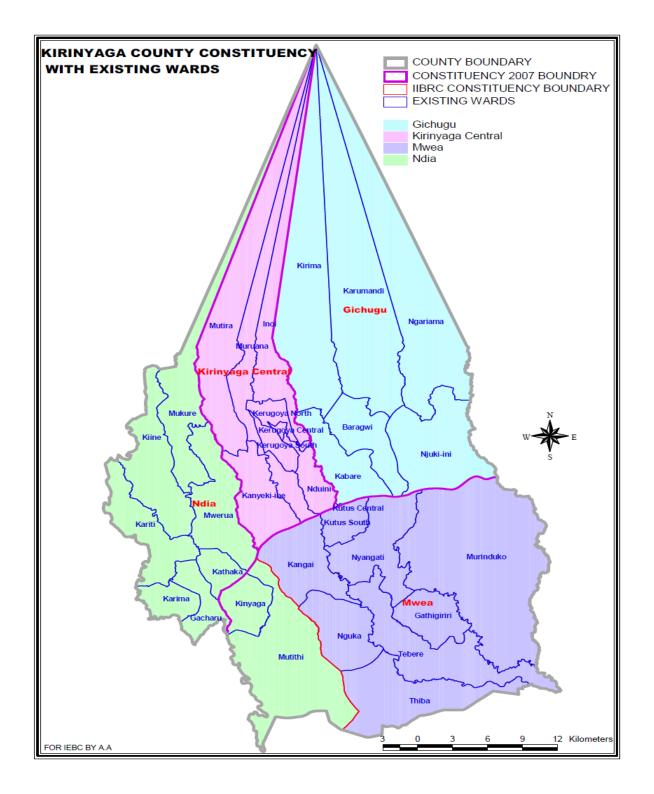
4.3.21 Kirinyaga County

⁽i) Public Presentations and IIBRC Proposals on Constituency Boundaries

Public Views	IIBRC Proposals
 Proposals Related to Gatanga Constituency Two proposals were made pertaining to Mwea. Mwea constituency to be split into two constituencies namely Mwea East Constituency and Mwea West constituency Mwea constituency to be split into three constituencies. 	<u>Mwea Constituency</u> Kutus South Ward, Thiba Ward, Tebere Ward, Nyangati Ward, Murinduko Ward, Nguka Ward, Gathigiriri Ward and Kangai Ward.
 i. Constituency 1: comprising of Mutithi Kangai and Thiba locations; ii. Constituency 2: comprising of Tebete location; iii. Constituency 3: comprising of Murinduko location 2. Proposals Related to Gichugu Constituency 	<u>Gichugu Constituency</u>
 Two proposals included to Glendge Constituency Two proposals were made: Proposal 1. a) Gichugu Constituency to be split into two. Gichugu West Constituency- Comprising of the whole of Kabare plus Kiaruri, Guama, Thimu and Gatu Location; and 	Ngariama Ward, Kirima Ward, Kabere Ward, Baragwi Ward, Karumandi Ward, Njuki-ini Ward and Kutus Central.
 b) Gichugu East Constituency - Comprising of the wholeof the old Ngariama plus Thumita, Kariru, Raimu and Rwambiti locations. Proposal 2. Split and create the following:- 	
 Kirinyaga East Upper Constituency- Comprising of Kirima, Karumandi and Ngariama; and Kirinyaga East Lower Constituency- comprising of Kabare, Baragwi and Njuki-ini locations Proposals Related to Ndia Constituency 	<u>Ndia Constituency</u>

Public Views	IIBRC Proposals
 It was proposed that the constituency be split into two constituencies namely: Ndia East Constituency to constitute Mwerua, Kagio, Mukure and Giaconge locations; and Ndia West Constituency to constitute Kariti, Kiangai, Kiini, Sagana, and Thigirichi locations. It was also proposed that all operational locations to be converted into electoral wards 	Mutithi Ward, Gacharu Ward,Karima Ward, Kathaka Ward, Kariti Ward, Mukure Ward, Kinyaga Ward, Mwerua Ward and Kiine Ward.

(ii) IIBRC Proposed Map for Krirnyaga County



No emerging issue.

It is proposed that the recommendations of IIBRC Report be upheld.

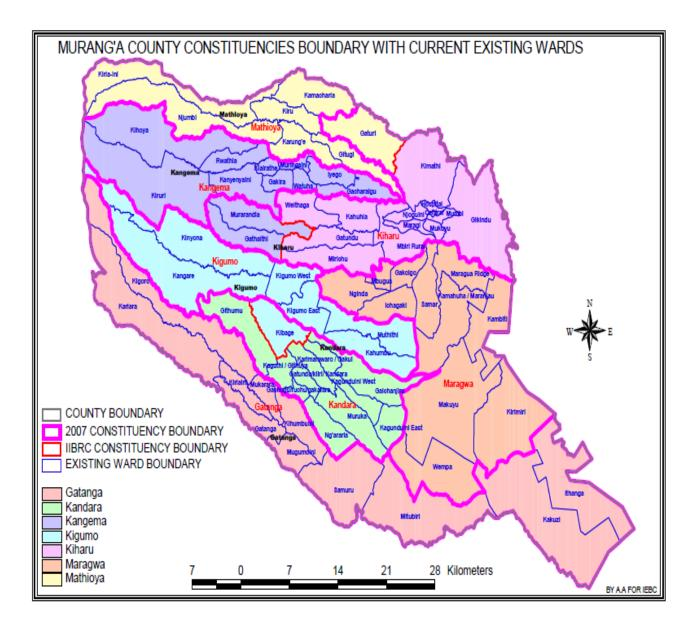
4.3.22 Murang'a County (i) Public Presentations and IIBRC Proposals on Constituency Boundaries

Public Views		IIBRC Proposals
 Proposals relation No proposals w 	ted to Kangema Constituency	<u>Kangema Constituency</u> Kanyenyaini Ward, Iyego Ward, Gakira Ward, Watuha Ward, Gacharaigu Ward, Muringaini Ward, Kiairathe Ward, Rwathia Ward, Kihoyia Ward, Kiruri Ward, Ngathaithi Ward and Murarandia Ward.
2. Proposals relat	ted to Mathioya Constituency	Mathioya Constituency
• It was however	rere submitted concerning constituencies. proposed that Karunge ward In Karunge split Njumbi Ward into - Njumbi and	Njumbi Ward, Kiria-ini Ward, Kiru Ward, Karung'e Ward, Gitugi Ward, Gaturi Ward, Kamacharia Ward and Locations of Muranga County.
3. Proposals relat	ted to Kiharu Constituency	<u><i>Kiharu Constituency</i></u> Kimathi Ward, Gikindu Ward,
three constit a. Kah Mur Gatl Mug	sed that Kiharu Constituency be split into tuencies namely:	Hospital Ward, Mumbi Ward, Central Ward, Mukuyu Ward, Njouini Ward, Maragi Ward, Mbiri Rural Ward, Mirichu Ward, Gatundu Ward, Kahuhia Ward and Weithaga Ward.
Kah	aru Constituency to comprise of thaga Division; Kahuti, Wanjengi, Gatheru, uhia; Kiharu Division: Township, guini, Mbiri Locations.	
divis Gatl	uri Constituency to comprise of Gaturi sion which comprises of Nyakihai, hukeini, and Mugeka Locations; Kimathi sion covering Gikindu, Kigetuini and	

Public Views	IIBRC Proposals
Kimathi locations. ii). The Constituency to be split into four constituencies namely Kahuro, Wangu, Gaturi, Kiharu . Boundaries were not proposed.	
 iii). To split the Kiharu constituency into Kahuro Constituency to follow the current Kahuro Divisional boundary and Kiharu Constituency to follow the present Kiharu Divisional Boundary. 	
4. To create two constituencies (Kahuro Constituency - covering Gathaithi, Gatundu, Mirichu and Gatuya Locations- and Wangu Constituency covering Weithaga, Kahuhia, Upper Murarandia Locations) from Kahuro division and a further, 2 constituencies (Gaturi constituency comprising of Gaturi, Kimathi, Gikindu Locations and Kiharu constituency to cover Murang'a municipality and Mbiri Location.) from Kiharu division.	
 5. Proposals related to Kigumo Constituency b) Kigumo constituency was proposed to be split into two constituencies. i). Kigumo Constituency to comprise of Kangari, Kinyona, Kigumo, Makuyu location ;and ii). Makuyu Constituency to comprise of Maragua Ridge Location, Kambiti Location, Makuyu Location, Kagunduini Location, Gaichanjiru Location 	<u>Kigumo Constituency</u> Kinyona Ward, Kibage Ward, Muthiti Ward, Kigumo East Ward, Kangare Ward, Kahumbu Ward and Kigumo West.
 6. Proposals related to Maragwa Constituency c) A proposal was made to split Maragwa into two constituencies; i). Makuyu Constituency to consist of Kambiti, Kirimiri, Wempa, Karimawaro, Kagunduini, Mwuka, East and Makuyu, and Gaichanjiru wards ii). Murang'a South Constituency to consist of Kamahuha, Maragwa, Ridge Mbugwa, Samar Gakoigo, Icagak and Nginda wards. 	<u>Maragwa Constituency</u> Mbugua Ward, Makuyu Ward, Ichagaki Ward, Kirimiri Ward, Samar Ward, Kabiti Ward, Maragwa Ridge Ward, Nginda Ward, Kamahuha-Maranjau Ward and Wempa Ward.
d) The other proposal with regard to existing wards was to have Nginda, Makuyu, Kamahuha, and Murang'a town split into two more wards and Kamahuha/Maranjau ward	

Public Views	IIBRC Proposals
split into Sabasaba and Kamahuha Wards	
 7. Proposals related to Kandara Constituency Two proposals were forwarded:- Proposal 1. To split Kandara constituency into two constituencies that is Kandara South Constituency (Covering ithiru East, Ithiru west, Ithiru South, Gacharage, Ngararia, Naroo, Kiraga & Githumu) and Kandara North Constituency (Covering kagungu-ini East, Kagunduini West, Gaichanjiru, Nguruwe-ini, Muruka, Kibaage, Kariua, Gichagi-ini & Gituru) To make all the current divisions of Gaichanjiru, Ithiru and Ruchu Constituencies. 	<u>Kandara Constituency</u> Kaguthi-Githuia Ward, gatundu- Kiiri-Kandara Ward, Kagunduini West Ward, Kagunduini East Ward, Gaichanjiru Ward, Githumo Ward, Ngararia Ward, Muruka Ward, Gakui-Karimamwaro Ward and Gathugu-Ruchu-Gakarara Ward.
8. Proposals Related to Gatanga Constituency	Gatanga Constituency
e) There were no proposals submitted for Gatanga Constituency.	Kariara Ward, Kihumbuini Ward,Gatanga Ward, Kigoro Ward, Samuru Ward, Mitubiri Ward, Kakuzi Ward, Kiriaini Ward, Mukarara ward and Mugomuini Ward.

(ii) IIBRC Proposed Map for Murang'a County



(iii) Emerging Issues

a) Kiharu

It was alleged that the IBBRC failed to take account of the population, communication and geographical features. Secondly, two wards were transferred to Kagema, which is a protected constituency. The division of the wards weakened Kiharu's economic stability and broke cultural ties. A tea factory has been moved to another constituency. The Population quota used for rural areas was not suitable and should have been used for urban areas only. The community was not consulted in moving Muraranda and Gaturi to Mathioya Constituency.

4.3.23 Kiambu County

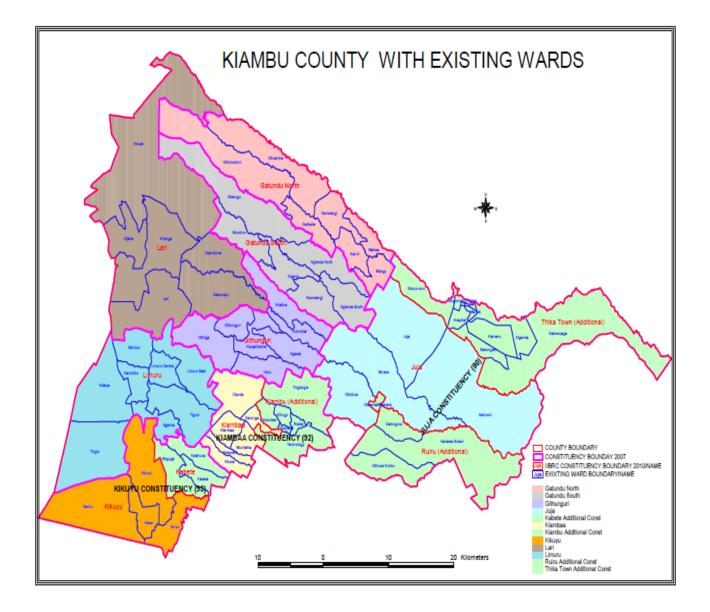
(i) Public Presentations and IIBRC Proposals on Constituency Boundaries

Public Views	IIBRC Proposals
	-
1. Proposals related to Gatundu South	Gatundu South Constituency
	Mundoro Ward, Ngenda South
• It was proposed that Gatundu south be split into two	Ward, Ngenda North Ward,
constituencies:-	Kiganjo ward, Kiamwangi ward and
i). <i>Gatundu South Constituency</i> that will comprise of Kiamwangi, Ngenda, Kiganjo division and parts of Ruiru Division	Ndarugu Ward .
ii). <i>Gatundu Central Constituency</i> to comprise of Kiganjo, Ndarugu, Ngenda Divisions and parts of Juja division	
• It was also proposed that the following Wards be created:	
Rwabura and Munyuini from Ndarugo; Kimunyu from	
Ng'enda South Mutati; Gathage from Kiamwangi;	
Kiamworia and Gatitu from Mundoro and Kiganjo ward	
2. Proposals related to Gatundu North	Gatundu North Constituency
There were two proposals relating to Gatundu North.	Mangu Ward, Karuri Ward, Makwa
Proposal 1.	Ward, Gathaite Ward, kamwangi
Split Gatundu North Constituency into:	ward, Gituamba ward and
i. Chania Constituency,	Githobokoni Ward.
ii. Mang'u Constituency,	
iii. Githobokoni Constituency and	
Creation of: Gikoe ward and Githobokoni ward.	
Proposal 2.	
Split Gatundu North Constituency into:-	
• Gatundu West Constituency to cover the Tea Zones;	
and	
• Gatundu East Constituency to cover the Coffee zones.	
3. Proposals related to Juja Constituency	Juja Constituency
There was a proposal to split Juja into:	Murera Ward, Gitothua Ward,
	Kalimoni Ward and Juja Ward.
i). Githurai Constituency : covering Kahawa Sukari and	
Githurai Wards.	Thika Town Constituency
ii). Ruiru Constituency : covering Gitothua, Commercial	Gatuanyaga Ward, Kiganda Ward,
ii). Ruiru Constituency: covering Gitothua, Commercial	Makongeni Ward, Kamenu Ward,

Public Views	IIBRC Proposals
and Murera wards and proposed Gikumari Division.	Ndururumo Ward, Mugumoini Ward, Majengo Ward, Market Ward, Hospital Ward and Biashara Ward of Kiambu County. <u>Ruiru Constituency</u> Kahawa Sukari Ward, Githurai Kimbo Ward and Gatongora Ward of Kiambu County.
 4. Proposals related to Githunguri Constituency It was proposed that Githunguri constituency be split into two Constituencies: i). Githunguri West Constituency and ii). Githunguri East Constituency comprising of Lower Lari, Karatina and Kamotoi Division. It was also proposed that the following be split: i). Githiga ward into Gathangari and Githiga wards; ii). Ikinu ward into Ikinu and Riuki wards; iii). Kiratina ward into Kiratina, Gathagu and Kibichai Wards; iv). Ngewa ward into Nyaga and Kiri wards. 	<u>Githunguri Constituency</u> Githunguri Ward, Ikinu Ward, Komathai Ward, Githiga Ward, Ngewa ward, Kiratina Ward,and Kanjai-Kiairia Ward.
 5. Proposals related to Kiambaa Constituency It was proposed that Kiambaa Constituencies be split into three constituencies as namely Kiambu Constituency, Kihara Constituency and Kiambaa Constituency and that the boundaries of the above should follow the current divisional Boundaries; It was also proposed to merge Kiambu Municipal council, Karurri Town Council, and Ting'ang'a & Cianda Wards to form Kiambu Municipality 	<u>Kiambaa Constituency</u> Cianda Ward, Kanunga Ward, Muchata Ward, Ndenderu Ward, Kihara Ward and Kiambaa Ward. <u>Kaimbu Constituency</u> Riabai Ward, Township Ward, Ting,ang,a Ward, Technology Ward, Ndumberi Ward, Kihongo Ward and Kanunga Ward of Kiambu County.
 6. Proposals related to Kikuyu Constituency It was proposed that Kikuyu Constituency be split into two to be referred to as: i). Kabete Constituency :Covering Muguga, Kabete, Nyathuna and parts of Kinoo Divisions [Kinoo &Uthiru]);and ii). Kikuyu Constituency: Covering parts of Kinoo, Kikuyu and Karai division. The boundary between the two 	<u>Kabete Constituency</u> Kabete Ward, Muguga Ward and Nyathuna Ward of Kiambu County. <u>Kikuyu Constituency</u> Kinoo Ward, Karai Ward, Nachu Ward and Kikuyu Ward of Kiambu County.

Public Views	IIBRC Proposals
constituencies to be the great North road.	
 7. Proposals related to Limuru Constituency It was proposed that Limuru Constituency be split into two namely Limuru Ndeiya Constituency and Limuru Constituency. 	<i>Limuru Constituency</i> Bibirioni Ward, Kamirithu Ward, Limuru Central Ward, Limuru East Ward, Ngecha Ward, Ndeiya Ward, Thigino Ward and Tigoni Ward.
• Retention of the existing wards were proposed,	
Thigio, Ndeiya, and	
Kiriri Wards. • Split Limuru into, Gecha, Limuru and Ndeiya wards.	
 8. Proposals related to Lari Constituency There were two proposals. i). Lari constituency to be split into Lari Upper Consituency and Lari Lower. The boundary to be along Komothai River to the East of Gatamayu division, Ruiru River to the West, Kiambururu to the south and Gekohi in Kerita division. ii). To curve Gatamaiyu constituency from existing Githunguri Constituency and Lari Constituencies to consist of: From Lari Constituency; Nyanduma location, Gatamaiyu location, Kamburu location 	<i>Lari Constituency</i> Lari Ward, Kijabe Ward, Kirenga Ward, Gatamayu Ward, Namayu Ward and Kinale Ward.
 From Githunguri Constituency; Komothai location and Kirathina location 	

<i>(ii)</i>	IIBRC Proposed Map for Kiambu County	
-------------	--------------------------------------	--



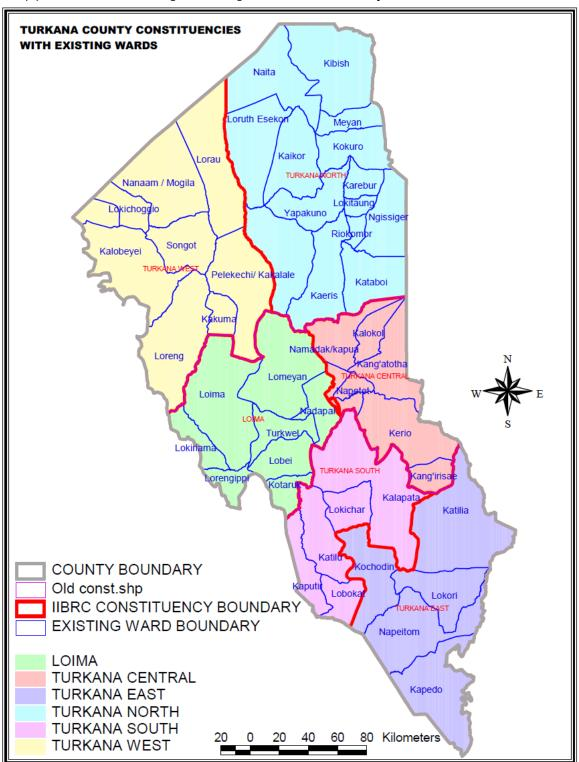
No issues raised as concerns the recommendations in the IIBRC Report.

4.3.24 Turkana County

(i) Public Presentations and IIBRC Proposals on Constituency Boundaries

Publ	ic Views	IIBRC Proposals
Severa Propo 1. 2. Propo The D 1.	The constituency be divided into four parts:- <i>Karach</i> <i>Constituency</i> – that will comprise Polopoi Division and Kakuma Divisions; <i>Lokichoggio Constituency</i> – that will comprise of Lokichoggio and Nanam divisions esal 2: vivisions to be merged to make five constituencies:- <i>Lokichogio Constituency</i> : - Lokichoggio/Nanan divisions; <i>Kakuma Constituency:</i> - Orupoi/Kakuma divisions.	Turkana North ConstituencyLokitangWard,KareburWard,NgissigerWard,RiakomorWard,NgissigerWard,RiakomorWard,KaerisWard,KataboiWard, KaerisWard,KataboiWard, KaerisWard,KataboiWard, KaikorWard,NeyanWard,KaikorWard,KokuroWard,KaikorWard,KokuroWardandPelekechVardandPelekechWard(Part) of TurkanaCounty.Turkana West ConstituencyNakalale-Pelekech(Part)Ward,LorengWard,CoroboiWard,KalobeyeiWard,LokichoggioWard,
4. 5. Propo The Po <i>1.</i> 2. 3.	divisions; Kaler Constituency: Kaleng/Lapur divisions; and Kibich Constituency: Kibish/Kaikor divisions. esal 3: eople with disability proposed:- <i>Kakuma Oropoi Constituency;</i> <i>Lokichoggio/Ng'ang Constituency</i> stretching from Lokichoggio up to a place called Kaleng; and Constituency stretching from Kataboi up to Kibish	Loteteleit Ward, Nanaam-Mogila Ward and Lorau Ward of Turkana County.
• Th Lo	oposals related to Turkana Central Constituency ne public proposed five constituencies namely Kalakol, odwar Town, Turkwell, Loima and Ekerio constituencies;	<u>Turkana Central Constituency</u> Kang'irisae Ward, Kerio Ward, Nakwanga Ward, Napetet Ward, Napuu Ward, Kenyatta Ward,
Na Ka Ka Lo	oposed formartion of the following wards:- Kangirise; akoret; Kerio; Nakurio; Langatosa; Lomapus; Namukse; alokol; Kapua; Nakwele; Ekurot; Lomeyian; Napeling; apus; Nadapal; and Napeikar; Turkwel; Lorugum; btaruk; Lokitotota; Rangany; Kalemunyang; Lobei; byima; Push; Lokiriama; Urum; Loruinkipi; and ahemanik.	Kanamkemer Ward, Kang"atotha Ward, Kalokol Ward, Kapua- Namadak Ward, Kawalathe Ward and of Turkana County. <i>Loima Constituency</i> Lomeyan Ward, Loima Ward, Nadapal Ward, Turkwel Ward, Lokiriama Ward, Lobei Ward, Lorengippi Ward and Kotaruk

Pu	ablic Views	IIBRC Proposals
		Ward of Turkana County.
3. •	Proposals related with Turkana South Constituency Proposed that Turkana south be divided into 3 constituencies based on the existing divisions;	
	1) <i>Turkana South Constituency</i> should have the following divisions:-	Katilu Ward, Kaputir Ward and Lobokat Ward of Turkana County.
	sub-locations and also Kapese Location;ii) Proposed Kalapata Division which will have three	
	locations namely Kalapata, Akipur and Nakale locations;	
	iii) Proposing Locha to be a division with Locha, Aspurur and Lochariamois locations.	
	 2) Turkana East Constituency will have: i) Lochagulo Division with Acheder and Lothii 	
	ii) locations with eight sub-locations, two for each;ii) Lokor Division should have Lokor, Lotuba and Gangtit locations. There are six sub-locations;	Katilia Ward, Kochodin Ward, Lokori Ward, Napeitom Ward and Kapedo Ward of Turkana County.
	iii) In Kapila Division, to have Kapila, Aparkat and Loriu locations. Each will have two sub-locations;	
	iv) Lonelo Division with Lonelo, Apar and Domelo locations with six sub-locations. Each location will have two sub-locations; and	
	v) Nataiton Division is the last one with Nataiton, Kamuge, Nyuluka locations, each with two sub- locations.	
•	Turkana East Constituency should have 15 civic wards. Out of this, five Wards already exist and ten additional wards proposed.	
•	It should also have five divisions out of which two exist. It should have 15 locations, out of which nine exist. It should also have 31 sub-locations, out of which 21 exist.	
	 (3) <i>Turkwel Constituency</i> to have three divisions. That is i) Katilu Division with Katilu, Almung'oroko, Nakabasang and Lokafai locations. Each of them should have two sublocations; 	
	ii) Kainuk Division which should have Kainuk and Lorokor and Kakong Location. All those three locations will have two sub-locations each;	
	 iii) Nakwamoru Division: Nakwamoru, Kalamweya and Kaptir locations. Each of this will have two sub- locations 	



(ii) IIBRC Proposed Map for Turkana County

a) Turukana Central

The Population Quota used was not proper. Based on the population in the area and the entire Turkana County, Turkana Central deserved 5 additional constituencies to ensure adequate representation.

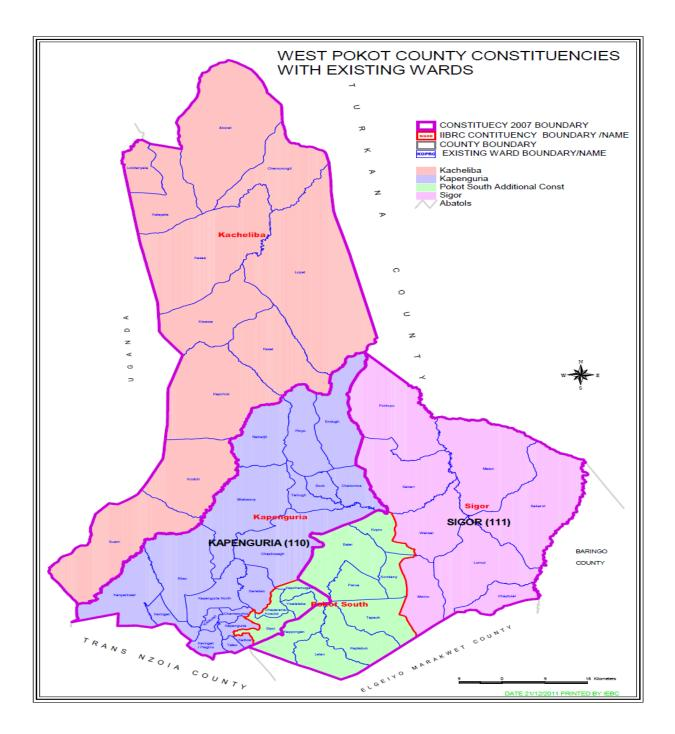
4.3.25 West Pokot County

(i)

Public Presentations and IIBRC Proposals on Constituency Boundaries

Public Views	IIBRC Proposals
 Proposals related to Kapenguria Constituency Proposal 1. Split it to create Kapenguria and Pokot South constituencies Proposal 2. Split to create Kapenguria and LeLan constituencies Proposal 3 Split it to create Kapenguria and Sengwer constituencies 	 Kapenguria Constituency Endugh Ward, Ptoyo Ward, Nakwijit Ward, Miskwony Ward, Tamugh Ward, Sook Ward, Chekomos Ward, Chepkopegh Ward, Riwo Ward, Kanyarkwat Ward, Senetwo Ward, Kapenguria Ward, Kapenguria North Ward, Keringet-Psigirio Ward, Talau Ward, Keringet Ward, Chemwochoi Ward, Kisiaunet Ward and,Kaibos Ward of West Pokot County. Pokot South Constituency Lelan Ward, Tapach Ward, Kaptabuk Ward, Ywalateke Ward, Siyoi Ward, Parua Ward, Kapyogen Ward, Kopro ward, Sodany ward, Kapchemongen Ward and Chepareria- Kosulol Ward of West Pokot County.
 2. Proposals related to Sigor Constituency Proposed Pokot South Constituency to be crated. 3. Proposals related to Kacheliba Constituency Proposed to spilt it and create Pokot North Constituency 	<u>Sigor Constituency</u> Porkoyu Ward, Masol Ward, Sekerr Ward, Wei-wei Ward, Lomut Ward, Sekerot Ward, Batei Ward, Cheptulel Ward, Mwino Ward and of West Pokot County. <u>Kacheliba Constituency</u> Akoret Ward, Chemorongit Ward, Lokitanyala Ward, Kalapata Ward, Kases
	Ward, Kiwawa Ward, Kasei Ward, Lope Ward, Kapchok Ward, Kodich Ward an Suam Ward of West Pokot County.

(ii) IIBRC Proposed Map for West Pokot County



a) Sigor

The issue of Community of interest was not observed.

b) Kapeguria

Two wards, Kanyarkwat and Chemochoi, were wrongly taken to the new Pokot South constituency.

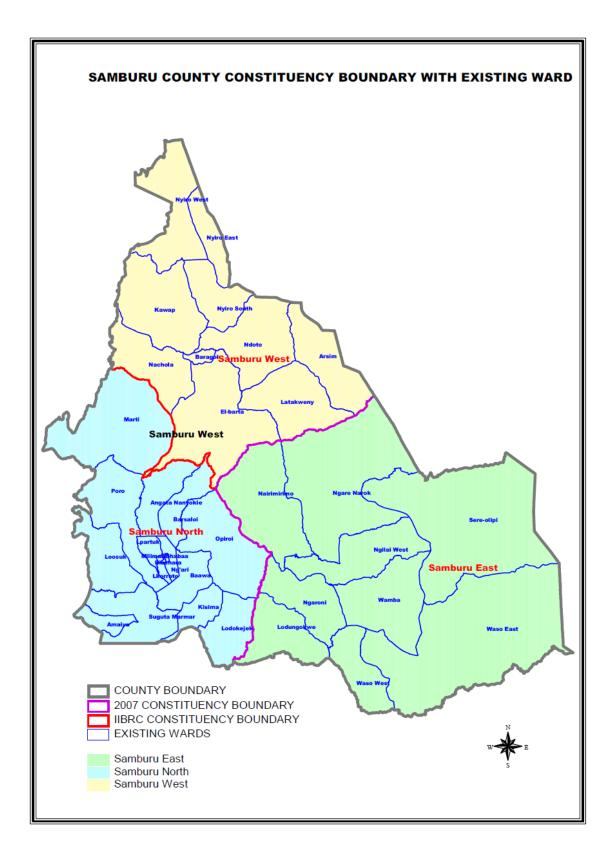
4.3.26 Samburu County

Public Presentations and IIBRC Proposals on Constituency Boundaries

Public Views		IIBRC Proposals	
1. c)	Proposals related to Samburu West Constituency Proposal create one more constituency to be named Samburu North	 <u>Samburu West Constituency</u> El-Barta Ward, Nyiro East Ward, Nyiro West Ward, Nyiro South Ward, Baragoi Ward, Nachola Ward and Ndoto Ward of Samburu County. <u>Samburu North Constituency</u> Amaiya Ward, Baawa Ward, Ng'ari Ward, Lkorroto Ward, Milimani Ward, Biashara Ward, Shabaa Ward, Suguta Marmar Ward, Lpartuk Ward, Marti Ward, Kawap Ward, Arsim Ward, Lodokojek Ward, Latakweny Ward, Poro Ward, Loosuk Ward, Opiroi Ward, Angata Nanyokie Ward, Barsaloi Ward and Kisima Ward of Samburu County. 	
2. d)	Proposals related to Samburu East Constituency No proposal was presented.	Samburu East Constituency Ngilai West Ward, Ngare Narok Ward, Wamba Ward, Ngaroni Ward, Lodungokwe Ward, Nairimirimo Ward, Waso West Ward, Waso East Ward and Sere-Olipi Ward of Samburu County.	

(ii) IIBRC Proposed Map for Samburu County

⁽i)



No major emerging issues.

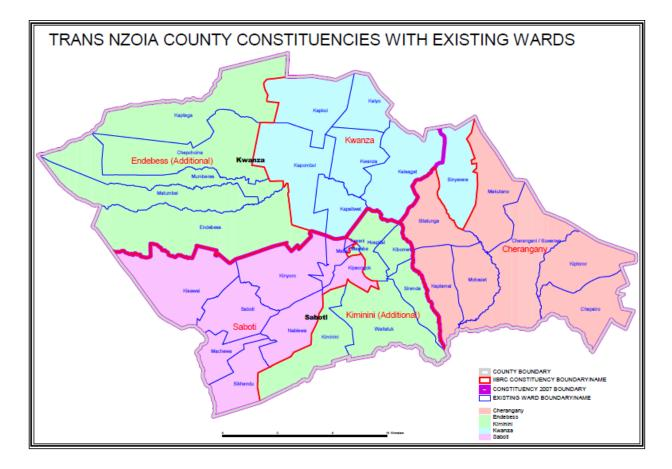
4.3.27 Trans Nzoia County

(i) Public Presentations and IIBRC Proposals on Constituency Boundaries

Public Views		IIBRC Proposals
<i>1.</i> •	 Proposals related to Saboti Constituency Two constituencies proposed to be created: 1. Kitale Central Constitueny which is to comprise Central Division and Waitaluk division with a population of 201,322; 2. Kitale West Constituency to comprise Saboti, Kiminini/Kinyoro and Central Divisions with 183, 000 people. Another proposal was to divide the constituency into 3 	Saboti Constituency Kisawai Ward, Kinyoro Ward, Matisi Ward, Kipsongo Ward,Saboti Ward, Machewa Ward, Nabiswa Ward, Sikhendu Ward, Mumia Ward and Tuwani Ward and Sokoni Ward of Trans- Nzoia County.
•	 constituencies:- 1. <i>Kitale Town Constituency</i> (the old central division); 2. <i>Kitale Central Constituency</i> (Kiminini Division and the newly established Kinyoro which includes Kisawai); 3. <i>Kitale West Constituency</i> to include Sikhendu, Machewa, Saboti na Timboroa divisions. Proposal 3: the constituency to be divided into: 1. <i>Kimini Constituency</i> – To comprise Kiminini Division, Waitaluk Division and part of the Central Division which is Kibomet Location (With an area of 391.3 sq km) 2. <i>Saboti Constituency</i> – Saboti Division, Kinyoro Division and part of Central Division which is the Municipality Location. (With an area of 350.2 sq); 	 <u>Kiminini Constituency</u> Kimini Ward, Sirende Ward, Waitaluk Ward, Milimani Ward, Kibomet Ward, Lessos Ward, Webuye Ward, Hospital Ward, Sokoni Ward and Masaba Ward of Trans-Nzoia County. <u>Endebese Constituency</u> Endebess Ward, Matumbei Ward, Chepchoina Ward, Kaptega Ward and Mumberes Ward of Trans- Numin C
•	2. Proposals related to Cherangany Constituency It was proposed that the Constituency remains as it is; Following wards were proposed:- Cherangany Ward; Suwerwa Ward; Geta Ward; Milimani Ward; Chepsiro Ward; Motosit Ward; Kaplamai Ward; Konyek Ward; Mukuyu Ward; Sitatunga Ward; Sinyereri Ward; Michai Ward and Makutano	Nzoia County. <u>Cherangany Constituency</u> Makutano Ward, Sitatunga Ward, Kaplamai Ward, Motosiet Ward, Cherangani-Suwerwa Ward, Kiptoror Ward and Chepsiro Ward of Trans-Nzoia County.
• Kv	<i>3. Proposals related to Kwanza Constituency</i> Proposal 1: vanza Constituency should remain as it is;	<u><i>Kwanza Constituency</i></u> Kapkoi Ward, Keiyo Ward, Kapomboi Ward, Kwanza Ward, Kaisagat Ward, Kapsitwet Ward

Public Views	IIBRC Proposals
 Proposal 2:	and Sinyerere Ward of Trans-
The constituency to be divided into two: 1. Entebess Constituency 2. Kwanza Constituency	Nzoia County.

(ii) IIBRC Proposed Map for Trans Nzoia County



(ii) Emerging Issues (Acording to the JLA Report)

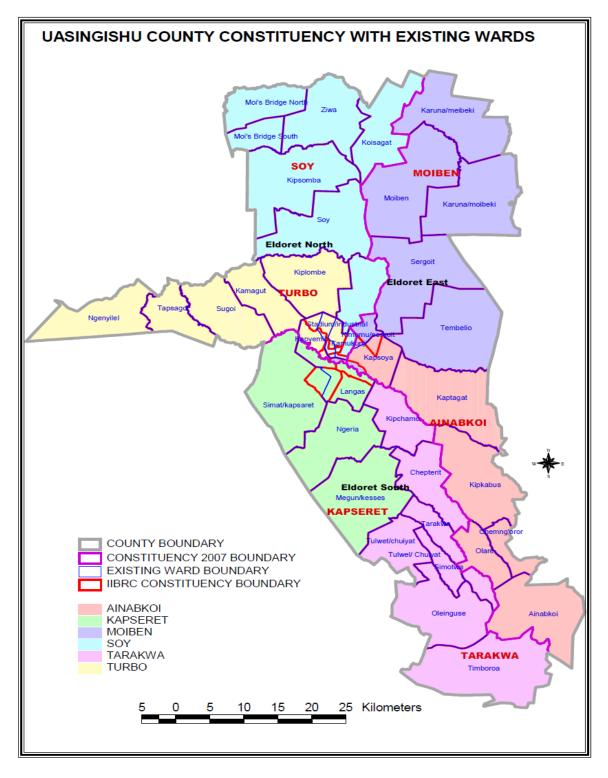
No major emerging issues in Trans Nzoia County.

4.3.28 Uasin Gishu County

(i) Public Presentations and IIBRC Proposals on Constituency Boundaries

Pı	ublic Views	IIBRC Proposals
	Proposals related to Eldoret North Constituency was proposed that the following constituencies be eated out of the current Eldoret North: Soy/Moi's bridge Turbo/sosiani Sirikwa	Soy Constituency Soy Ward, Kipsomba Ward, Koisagat Ward, Ziwa Ward, Moi's Bridge North Ward, Moi's Bridge South Ward, Stadium-Industrial Ward, Kidiwa-Kipsuswa Ward, Kiplombe (Kuinet Sublocations) Ward (Part) and Eldoret North Ward of Uasin Gishu County.
		<u>Turbo Constituency</u> Ngenyilel Ward, Tapsagoi Ward, Sugoi Ward,Kamagut Ward, Kamukunji Ward, Kapyemit Ward, Shauri Yako Ward and Kiplombe (Kiplombe and Kilimani sublocations) Ward (Part) of Uasin Gishu County.
2. •	ProposalsrelatedtoEldoretEastConstituencySplit the constituency into two and rename them as indicated below: (i)Moiben Constituency; and	<u>Moiben Constituency</u> Moibeki Ward, Moiben Ward, Karuna Ward, Sergoit Ward, Tembelio Ward, Kimumu- Sergoit Ward, Hospital (Sigot Sublocation) Ward (Part), Market Ward and Kapyeimet Ward (Part) of
	(i) Moiben Constituency; and(ii) Ainabokoi Constituency.	Uasin Gishu County. <u>Ainabkoi Constituency</u> Chemng"oror Ward, Kipkabus Ward, Kaptagat Ward, Kapsoya Ward, Olare Ward and Ainabkoi Ward of Uasin Gishu County.
3.	Proposals related to Eldoret South Constituency	<i>Kapseret Constituency</i> Kipkenyo Ward, Langas Ward, Ngeria Ward, Race Course Ward, Simat-Kapsaret Ward,
•	Proposed for the creation of Eldoret South and Wareng.	Kipchamo Ward, and Megun-Kesses Ward of Uasin Gishu County.
		<u><i>Tarakwa Constituency</i></u> Simotwa Ward, Tarakwa Ward, Cheptiret Ward, Oleinguse Ward, Pioneer-Elgon View Ward, Timboroa Ward, Kipchamo Ward, Race Course (Langas Sublocation) Ward (Part) and Tulwet-Chuiyat Ward of Uasin Gishu County.

(ii) IIBRC Proposed Map for Uasin GishuCounty



(ii) Emerging Issues (Acording to the JLA Report)

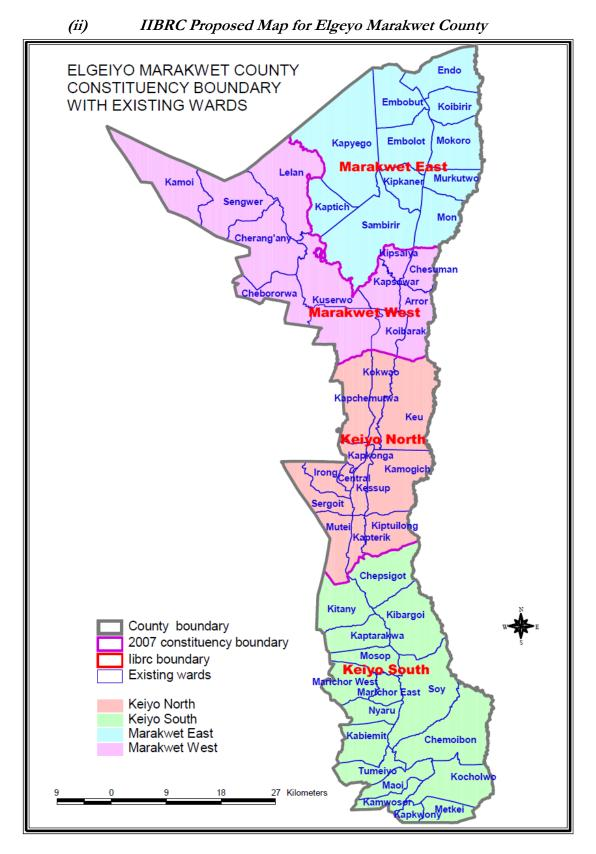
a) Eldoret South

It emerged that some wards were swapped and one ward had name changed incorrectly.

4.3.29 Elgeyo Marakwet County

(i) Public Presentations and IIBRC Proposals on Constituency Boundaries

Pı	ublic Views	IIBRC Proposals
1. 2. 3. 4.	Proposals related to Keiyo North Constituency Proposed a creation of two constituencies:- Keiyo North and Keiyo East; The boundary of the two constituencies should run along Keiyo escarpment; Eastern boundary should be Kerio River and the current Keyio East Division to be elevated to a district and made a Constituency; Proposals related to Keiyo South Constituency	Keiyo North Constituency Kapchemutwa Ward, Kokwao Ward, Irong Ward, Kapkonga Ward, Kamogich Ward, Kessup Ward, Central Ward, Sergoit Ward, Kiptuilong Ward, Kapterik Ward, Mutei Ward, Keu Ward, of Elgeyo Keiyo South Constituency Kaptarakwa Ward, Mosop Ward, Metkei
•	No issues presented.	Ward, Kapkwony Ward, Marichor West Ward, TumeiwoWard, Marichor East Ward, Maoi Ward, Kocholwo Ward, Nyaru Ward, Kamwosor Ward, Soy Ward, Kibargoi Ward, Chemoibon Ward, Chepsigot Ward, Kitany Ward and Kabiemit Ward of Elgeyo-Marakwet County.
3. • •	Proposals related to Marakwet West Constituency Divide into two constituencies: Marakwet West Constituency and Marakwet Central Constituency; Marakwet West should comprise of Chebororwo Division which has the following locations:- Konda bilet; Yamurgoi; Tamarur; and Kiabai; Kapcherop Division has Kapterit; Kamoi; Sengwer; and Kipteber; and Another proposed name for the constituency is Kapcherop Constituency Marakwet Central to be hived from the existing Marakwet West Constituency. It should comprise of Kapsowar Division, Chebiemit and Tunyo divisions. Every existing location should be made a ward;	Marakwet East Constituency Chebororwa Ward, Cherangany Ward, Lelan Ward, Kamoi Ward, Sengwer Ward, Kuserwo Ward, Moiben Ward, Kapsowar Ward, Chesuman Ward, Kipsaiya Ward, Arror Ward and Koibarak Ward of Elgeyo-Marakwet County.
4. a)	Proposals related to Marakwet East Constituency The constituency should remain as it is currently constituted;	Marakwet East Constituency Endo Ward, Koibirir Ward, Embobut Ward, Embolot Ward, Murkutwo Ward, Mokoro Ward, Kipkaner Ward, Sambirir Ward, Mon Ward, Kaptich Ward and Kapyego Ward of Elgeyo-Marakwet County.



(ii) Emerging Issues (Acording to the JLA Report)

a) Keiyo North

It emerged that the Community of interest, Historical, Economical and cultural ties were not considered. The community also requested a review of the boundary between two neighboring constituencies in different counties.

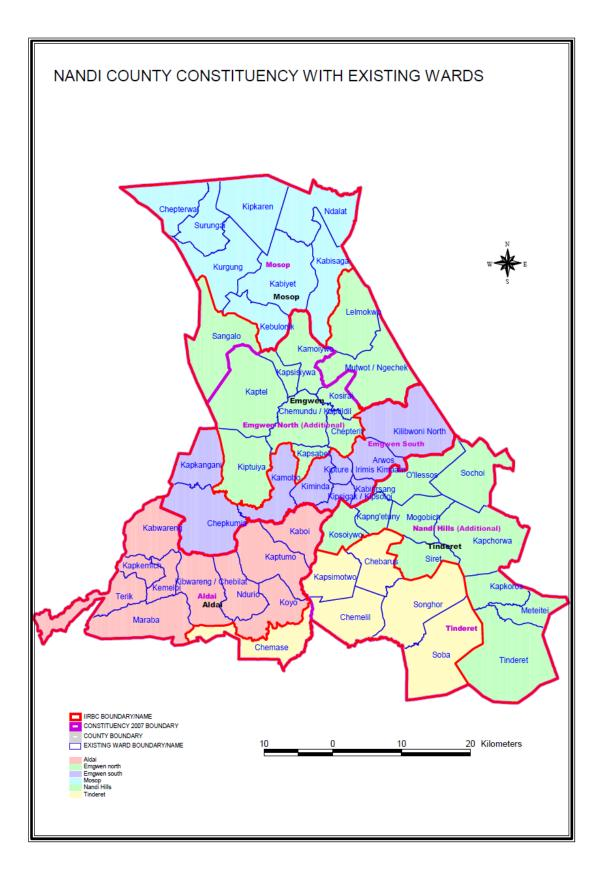
The Means of communication for resident of a location& sub-location in Eldoret East would like to be moved to Keiyo North as they're too far away from the service in their constituency headquarters; and that the residents would like the issue of county boundaries looked at in future boundaries review.

4.3.30 Nandi County

Public Views	IIBRC Proposals
 Proposals related to Tinderet Constituency (iii) Proposal to split Tinderet and create Kapng'etuny or Nandi Hills constituency 	<u><i>Tinderet Constituency</i></u> O'llessos Ward, Sochoi Ward, Kapchorwa Ward, Siret Ward, Mogobich Ward, Kapkoros Ward, Kapng"etuny Ward, Miteitei Ward, Tindiret Ward and Kosoiywo Ward of Nandi County.
	<u>Nandi Hills Constituency</u> Chemase Ward, Chemilil Ward, Soba Ward, Kapsimotwo Ward, Chebarus Ward and Songhor Ward of Nandi County.
2. Proposals related to Aldai Constituency(iv) No proposed constituency	<u>Aldai Constituency</u> Terik Ward, Maraba Ward, Kibwareng-Chebilat Ward, Kabwareng Ward, Kapkemich Ward, Koyo Ward, Ndurio Ward, Kaptumo Ward, Kemeloi Ward and Kaboi Ward of Nandi County.
 3. Proposals related to Emgwen Constituency Proposal to split Emgwen constituency into two; (v) Emgwen North and (vi) Emgwen South 	Emgwen North Constituency Kosirai Ward, Chepterit Ward, Chemundu- Kaptildil Ward, Kapsabet Ward, Mutwot- Ngechek Ward, Kaptel Ward, Sangalo Ward, Kiptuiya Ward, Itigo Ward, Lelmokwa (Bibiriet Location) Ward (Part), Songalo (Kipsomoite Sublocation) Ward (Part), Ward (Part) Kapsisiywa Ward and Kamoiywo Ward of Nandi County.

Public Views	IIBRC Proposals
	Emgwen South Constituency Kapkangani Ward, Chepkumia Ward, Kiminda Ward, Kamobo Ward, Kilibwoni North Ward, Kipture-Irimis Kimaam Ward, Kipsigak-Kipsotoi Ward, Kabirirsang Ward, and Arwos Ward of Nandi County.
4. Proposals related to Mosop Constituency	, ,
A proposal presented Split Mosop into three;	<u>Mosop Constituency</u> Chepterwai Ward, Surungai Ward, Kurgung
(a) Mosop Central Constituency	Ward, Kabisaga Ward, Kipkaren Ward,
(b) Mosop West Constituency; and	Lelmokwo (Sigot, bibiriet and lelmokwo locations) Ward (Part), Kebulonik Ward, Kabiyet
(c) Mosop East Constituency	Ward, and Ndalat Ward of Nandi County.

(ii) IIBRC Proposed Map for Nandi County



a) Mosop & Emgwen

The Means of communication and consultation with all interested parties was not done. As aresult some wards were omitted while others appeared in both constituencies .this needs to be corrected.

b) Tinderet

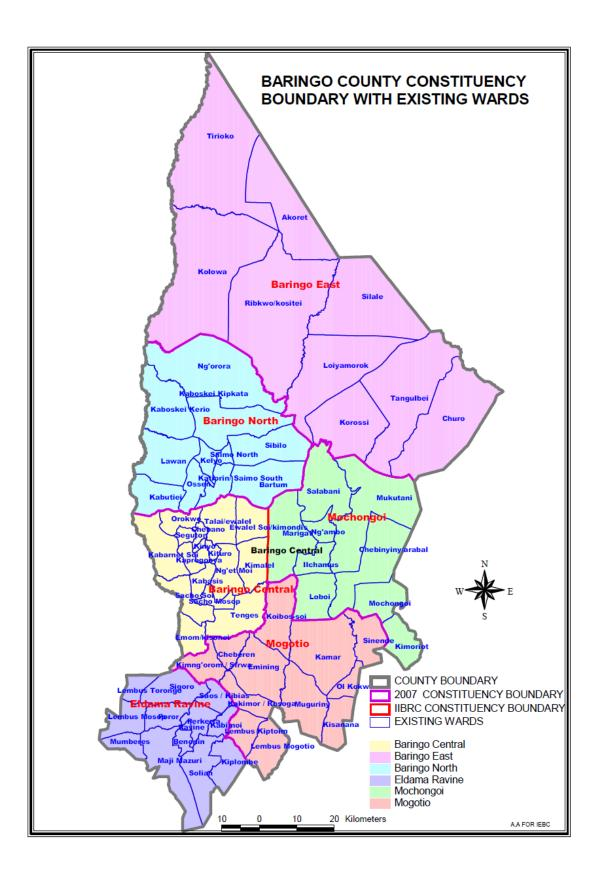
Not all interested parties were consulted. There was a mix up of wards and sub- locations, with some going to Tinderet instead of new Nandi Hills Constituency.

4.3.31 Baringo County

Pı	iblic Views	IIBRC Proposals
1. •	Proposal related to Baringo East ConstituencyEast ConstituencyProposal to split the constituency into two and rename as indicated below:-(a) Tiatiy West (Tiatiy) Constituency, 	<u>Baringo East Constituency</u> Akoret Ward, Churo Ward, Tangulubei Ward, Korossi Ward, Kolowa Ward, Ribkwo-Kositei Ward, Loiyamorok Ward, Silale Ward and Tirioko Ward of Baringo County.
•	If not possible to split into two, then it should be renamed to Tiatiy Constituency	
•	Proposal related to Baringo North Constituency The Commission to consider splitting the constituency into two but no proposal was given to this effect.	Baringo North Constituency Ngo'rora-Kinyach Ward, Kabutiei Ward, Kaptebererwo Ward, Sibilo Ward, Kaboskei– Kerio Ward, Kaboskei-Kipkata Ward, Kalabata Ward, Lawan Ward, Kabutiei Ward, Kelyo Ward, Ossen Ward, Katiorin-Saimo South Ward, Saimo North Ward and Bartum Ward of Baringo County.
Pro •	Proposal related to Baringo Central Constituency oposal 1. Split Baringo Central to create Bogoria Constituency and Baringo central constituencies oposal 2. Split Baringo Constituency into Marigat Constituency and	Baringo Central Constituency Tenges Ward, Emom-Kisonei Ward, Sacho Mosop Ward, Sacho Soi Ward, Kimalel Ward, Kabasis Ward, Nge't Moi Ward, Kapsoo Borowonin Ward, Ewalel-Soi Kimondis Ward, Orokwo Ward, Seguton Ward, Chebano Ward, Kinyo Ward, Kaprogonya Ward, Kapsoo/Borowonin Ward,
	ringo Central Constituency oposal 3.	Kabarnet Soi Ward, Kituro Ward, Talai-Ewalel Ward and Kabasis Ward of BaringoCounty.

Ρι	iblic Views	IIBRC Proposals
•	Split the Constituency into Ilchamus and baringo Central With the indicated Wards:- Ilchamus and Baringo Central.	<u>Mochongoi Constituency</u> Mukutani Ward, Salabani Ward, Ngambo Ward, Marigat Ward, Loboi Ward, Chebinyinyi- Arabel Ward, Kimoriot Ward, Ilchamus Ward and Mochongoi Ward of Baringo County.
4.	Proposal related to Mogotio Constituency	Mogotio Constituency
•	Proposed to maintain the consistency as it is.	Koibos-Soi Ward, Cheberen Ward, Kamar Ward, Sinende Ward, Ol Kokwe Ward, Kisanana Ward, Moguriny Ward, Emining Ward, Kakimor- Rosoga Ward, Lembus-Kiptoim Ward, Lembus Mogotio Ward and Kimngorom- Sirwa Ward of Baringo County.
5.	Proposal related to Eldama Ravine Constituency	<u>Eldama Ravine Constituency</u> Kiplombe Ward, Solian Ward, Benonin Ward,
•	Change the name Eldama-Ravine constituency to Koibatek West or Koibatek Mosop.	Ravine Ward, Perkerra Ward, Kabimoi Ward, Saos- Kibias Ward, Poror Ward, Sigoro Ward, Lambua Torongo
•	Create Endorois constituency comprising of Mogorwo, Tenges, Bekibon, Loboi , Mochongoi and Kibos wards.	Lembus Torongo Ward, Lembus Mosop Ward, Mumberes Ward and Maji Mazuri Ward of Baringo County.

(ii) IIBRC Proposed Map for Baringo County



a) Eldama Ravine & Baringo Central

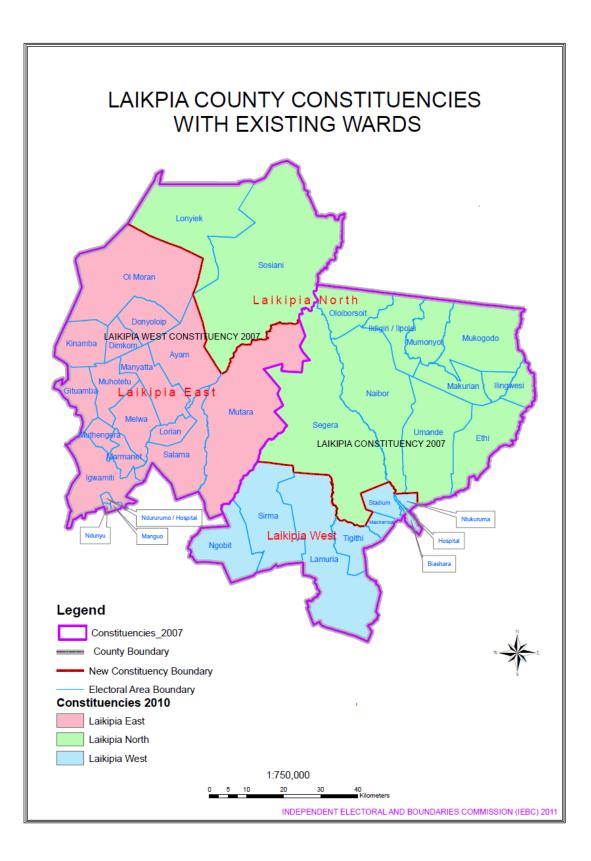
It emerged that Community of interest were not considered by IIBRC and the Report varied the names of the wards.

4.3.32 Laikipia County

Public Views	IIBRC Proposals
1. Proposals related to Laikipia West	
Constituency	Laikipia West Constituency
Proposal 1.	Ngobit Ward, Sirma Ward, Lamuria Ward
-	Tigithi Ward, Mashamba Ward, Nturukuma
Split the existing Laikipia west constituency	Ward, Hospital
into:-	Ward, Stadium Ward, Central Ward and Biashara
(iii) Rumuruti; and	Ward of Laikipia County.
(iv) Ol-Moran constituencies	
Proposal 2.	
Split the existing Laikipia west constituency	
into:-	
Laikipia West and	
Laikipia South constituencies	
Proposal 3.	
Split the existing laikipia west constituency	
into:-	
• Ngarua,	
Nyahururu and	
Laikipia West constituencies	
Proposel 4	
Proposal 4. Split the existing laikipia west constituency	
into:-	
Ngarua	
Nyahururu and	
 Laikipia West constituency 	
r	
Proposal 5.	
Split the existing laikipia constituency into;	
Laikipia North and	
Laikipia West constituencies	

Public Views	IIBRC Proposals
 2. Proposals related to Laikipia East Constituency Proposal 1. Split Laikipia East to:- Laikipia North Constituency; Laikipia East Constituency Proposal 2. Split Laikipia East to:- Laikipia North 	Laikipia East ConstituencyNduyu Ward, Manguo Ward, Ndururumo- Hospital Ward, Igwamiti Ward, Melwa Ward, Salama Ward, Mutara Ward, Lorian Ward, Marmanet Ward, Sosian Ward, Muthengera
 Laikipia Central and Nanyuki municipality 	<u>Laikipia North Constituency</u> Segera Ward, Naibor Ward, Ol-Moran Ward, Hethi Ward, Mukurian Ward, Ilngwesi Ward, Mukogodo Ward, Mumonyot Ward, Oloibor Soit Ward, Idigri-Lepalei Ward, Sosian Ward and Lonyiek Ward of Laikipia County.

(ii) IIBRC Proposed Map for Lakipia County



a) Laikipia West

It emerged that Laikipia West has a population of 100,361, with its neighbours also having higher populations, but boundaries were not adjusted or a new constituency added.

4.3.33 Nakuru County

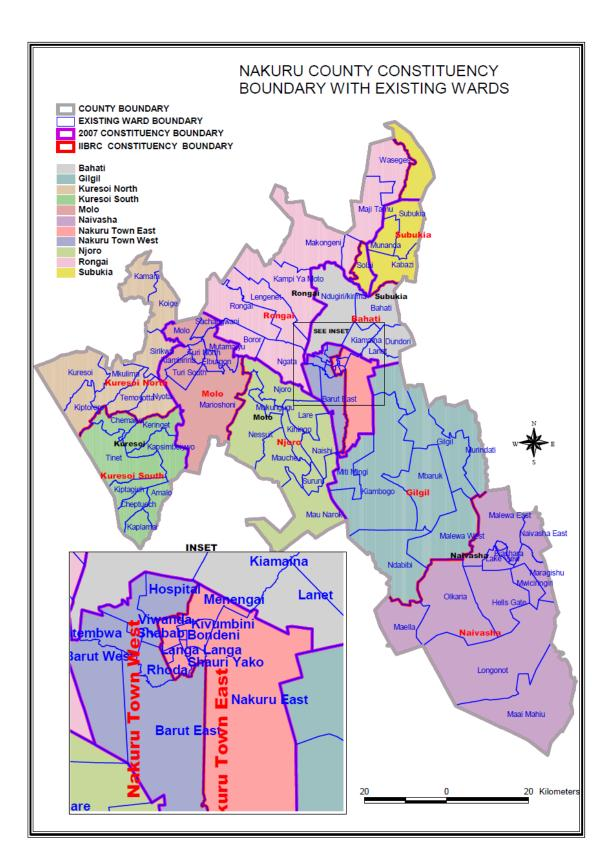
Public Views	IIBRC Proposals
1. Proposals related to Molo Constiuency	
 Proposal 1. Whole of Eastern Mau Forest Complex Block be a constituency Proposal 2. Create Bogoria constituency out of Molo. 	<u>Molo Constituency</u> Sachangwan Ward, Turi South Ward, Molo Ward, Mariashoni Ward, Elburgon Ward, Mutamaiyu Ward, Turi North Ward and Kiambiriria Ward of Nakuru County.
Proposal 3. Split Molo into three:-	Njoro Constituency Njoro Ward, Mukungugu Ward, Lare Ward, Nessuit Ward, Mauche Ward, Kihingo Ward, Naishi Ward, Sururu Ward, Naishi (Piave Location) Ward (Part) and Mau Narok Ward of Nakuru County.
 Other Proposals Proposal by Ogiek community Ogiek are an indigenous ethnic minority community found in most parts of the Mau Forest Complex. Proposal by Endorois community Endorois are indigenous people. Bogoria constituency be created from the existing locations Bogoria constituency be created from the existing locations Proposal by Mau Ogiek Ogiek are an indigenous ethnic minority community. They propose Mau Ogiek constituency to be curved from the larger Molo constituency. 	
Proposal Boundaries	

Public Views	IIBRC Proposals
1. Molo constituency as per the current Molo district	
boundary	
2. Njoro constituency as per the current Njoro district	
boundary.	
Therefore the boundary shall be at Kamwaura River	
which draws from Mau forest to Lake Baringo via	
Rongai constituency.	
3. It is proposed that Sirikwa ward in Kamara division of	
Kuresoi district be brought to Molo district.	
4. It is proposed that Ngondu, Ngecha "B", Ogilgei,	
Kerma and the whole of Piave be moved to Njoro	
district (as per the current Njoro district)5. Miti Mingi location of elementaita division in Naivasha	
constituency is moved from Gilgil division to Njoro	
district.	
2. Proposals related to Naivasha Constinency	
1	<u>Naivasha Constiuency</u>
Proposal 1.	Malewa East Ward, Maiella Ward,
Split Naivasha to:	Olkaria Ward, Hells"Gate Ward,
1. Gilgil constituency	Longonot Ward, Mwiciringiri Ward,
2. Maai Mahiu constituency; and	Maragishu Ward, Lake View Ward,
3. Naivasha Constituency	Biashara Ward, Viwanda Ward,
Dremousl 2	Naivasha East Ward and Mai Mahiu
Proposal 2. Split Naivasha to:-	Ward of Nakuru County.
1. Naivasha town constituency,	
 Naivasha rural constituency and 	
3. Gilgil constituency	Gilgil Constituency
	Kiambogo Ward, Ndabibi Ward,
Proposal 3	Malewa West Ward, Miti Mingi Ward,
Split Naivasha to:-	Murindati Ward, Gilgil Ward and
1. Naivasha west constituency,	Mbaruk Ward of Nakuru County.
2. Naivasha East constituency	
Proposal 4.	
Split Naivasha to:-	
1. Gil gil constituency,	
2. Naivasha constituency	
3. Proposals related to Kuresoi Constiuency	
Proposal 1.	Kuresoi SouthConstituency
Proposal to create a constituency called Tinet out of	Tinet Ward, Kapsimbeiywo Ward,
Kuresoi.	Keringet Ward, Amalo Ward,
	Kaplamai Ward, Kiptagich Ward,
Proposal 2.	Chemener Ward and Cheptuech
Sub-division of Kuresoi to	Ward of Nakuru County.

Public Views	IIBRC Proposals
 Kuresoi south constituency and kuresoi North constituency 	
 Proposal 3 The proposed boundary will run as follows From Masaita and follows Kipsonoi River to Kipsonoi road to From Langwenda- Siwot road to Langwenda shopping centre to Selilia School From Selilia School, it goes to Kamwaura Bridge (Chemosit River) all the way downwards to Ndoinet. The upper part shall be the proposed Kuresoi North Constituency, while the lower side shall be the proposed Kuresoi south constituency 	<u>Kuresoi North Constituency</u> Kamara Ward, Koige Ward, Sirikwa Ward, Temoyota Ward, Nyota Ward, Mkulima Ward, Kuresoi Ward and Kiptororo Ward of Nakuru County.
 4. Proposals related to Subukia Constituency It was proposed that Subukia be split the constituency into 3 as indicated below:- Nyamithi constituency; Subukia constituency; and Kabazi constituency. 	<u>Subukia Constituency</u> Lanet Ward, Solai (Nyandudu Sublocation) Ward Part, Waseges (Mwitethia Location and Gitundaga sub-location) Ward Part, Kabazi Ward, Munanda Ward and Subukia Ward of Nakuru County.
 5. Proposals related to Rongai Constiuency No request for sub-division was submitted. 	Rongai Constituency Ngata Ward, Solai Ward Part, , Rongai Ward, Boror Ward Makongeni Ward, Kampi Ya Moto Ward, Waseges (Manyatta and Nyamatithia Sublocations) Ward Part, Lengenet Ward and Maji Tamu Ward of of Nakuru County.
 6. Proposals related to Nakuru Town Constituency Proposal 1. Split Nakuru town constituency into Nakuru town West and Nakuru town East. Proposal 2. Split Nakuru town constituency into Menengai, Lanet, 	<u>Bahati Constituency</u> Bahati Ward, Dondori Ward, Kiamaina Ward, Ndungiri- Kirima Ward, and of Nakuru County.
Pipeline, Barut, Nakuru Central, Nakuru East, Nakuru West Proposal 3. Split Nakuru town constituency into :- ° Lanet; ° Menengai;	<u>Nakuru Town West Constituency</u> Viwanda Ward, Kaptembwa Ward, Barut West Ward, Barut East Ward,

Public Views	IIBRC Proposals
 Nakuru west; and Lake Nakuru 	Hospital Ward, Rhoda Ward and Shabab Ward of Nakuru County.
Proposal 4 Split Nakuru town constituency to; 1. Nakuru town West and 2. Nakuru town East.	Nakuru Town East Constituency Langa Langa Ward, Nakuru East Ward, Shauri Yako Ward, Biashara Ward, Bondeni Ward, Lake View Ward, Kivumbini Ward, Menengai Ward and of Nakuru County.
Proposal 5:	
 Kiamunyu, Ngata and Technology areas be part of the proposed constituency because of the current status of development and which needs provision of urban dwelling related services e.g. water and sewage system e.t.c. Area around Wanyororo, Greenstead and Maili Moja should be made part of the town to benefit from the 	
urban dwelling services.	
Proposal 6:	
Boundary of Nakuru Town East and Nakuru Town west constituency to be Crater View, KBC Transmitter, Nakuru Forest Station, Nakuru Municipal Main Treatment water Tank, Nakuru municipal Mortuary, Railway Flyover, Kanu Office, Kenyatta avenue round about, Bondeni road, N.C.C.K to Game Park Main Gate of Nakuru National Park.	

(ii) IIBRC Proposed Map for Nakuru County



Subukia & Rongai

- There was a mix-up in the transfer of divisions, locations and sub-location and
- Minority group interests were not considered (Ogiek)

Naivasha

- Community of interest, Historical, Economical and cultural ties not considered.
- The area is home to diverse people groups, and would benefit from better representation.
- Population quota; has high population of 226,056 and by the quota qualifies for 2 extra conctituencies instead of one as proposed.

Molo

• Re-drawing of boundaries: - one sub-location, Piape, was to be moved from Rongai to Njoro constituency but this was not done.

Kuresoi

- Community of interest, Historical, Economical and cultural Ties/Minorities/Marginalization not taken into consideration.
- The minority group & marginalized in the area, the Ogiek, will be further marginalized as the new constituency, Njoro is bigger than the mother constituency, Molo, thus offering less chance of representation of this people.

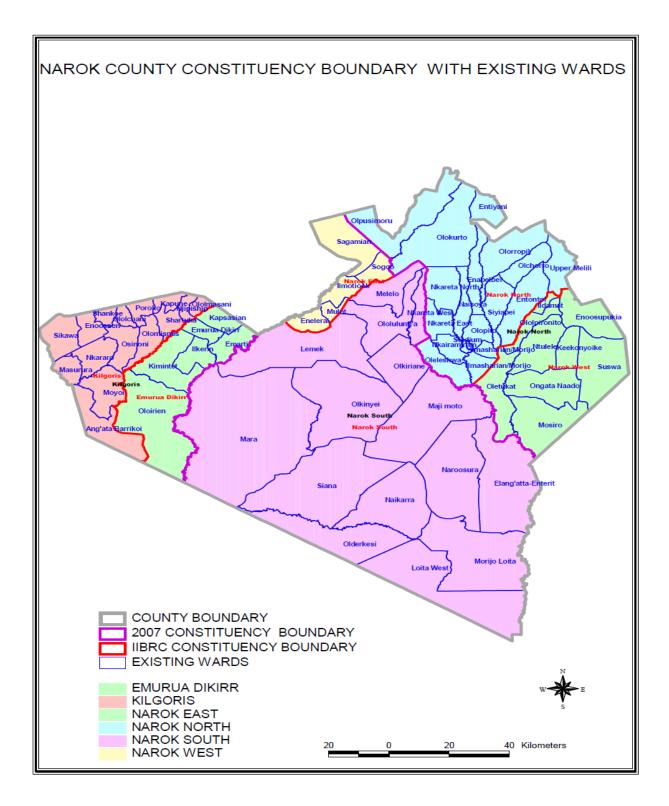
4.3.34 Narok County

Public Views	IIBRC Proposals
1. Proposals related to Kilgoris Constituency	Kiligoris Constituency
.Proposal 1.	Masurura Ward, Nkararo Ward,
Kilgoris constituency be split into:-	Osinoni Ward, Olomismis Ward,
	Shartuka Ward, Kapune Ward,
1. Trans- Mara East – to cover Meguarra tributaries	Poroko Ward, Ololchani Ward,
between Shartuka and Ololtenet ward. It will follow	Shankoe Ward, Kimintet Ward,
along the river towards thicketed area Olomismis and	Oloirien Ward, Enoosaen Ward,
Join Mogor river covering engulfing the former pirrar	Angata- Barrikoi Ward, Moyoi
and kerindon Division and continue s along the valley of	Ward and Sikawa Ward of Narok
Operai downstream to Mara river.	County.
2. Trans-Mara West- the remaining part of the entire	
district	

Public Views	IIBRC Proposals
	Emurua Dikirr Constituency
 Proposal 2. Kilgoris constituency be split into:- 1. Trans-Mara East- cover the previous Pirrar and Kerindon divisions; 2. Kilgoris Constituency 	Osinoni Ward, Njipiship Ward, Ololmaasani Ward, Mogondo Ward, Ilkerin Ward, Emarti Ward, Kapsasian Ward, Emurua Dikirr Ward of Narok County.
 Proposal 3. Kilgoris constituency be split into:- 1. Emurua Dikirr, (include Ololmaasani, Dikirr Divisions) 2. Trans Mara South,(Include Kirindon, Lolgorian, Loirien); and 3. Trans Mara North (Include Keyian, Kilgoris,Pirrar) 	
2. Proposals related to Narok North Constituency	
 Proposal 1. Spilt Narok into:-Narok North and Narok East Proposal 2. Spilt Narok into:-Narok North, Narok east and Melili 	<u>Narok North Constituency</u> Olpusimoru Ward, Naisoya Ward, Olokurto Ward, Olorropil Ward, Entiani Ward, Olchorro Ward, Siyiapei Ward, Olopito Ward, Masikonde Ward, Entontol Ward,
 Proposal 3. Spilt Narok into:- Narok North, Narok East and Melili The Existing Narok North constituency be split into two, Narok North and East Constituencies. The Mau and Olokurto divisions will form the basis of splitting 	Stadium Ward, Imasharian-Morijo Ward, Oleleishwa Ward, Nkairamiram Ward, Nkareta North Ward, Olokurto Ward, Upper Melili Ward, Enabelbel Ward of Narok County.
 the constituency, Central division will be redistributed. The residents of Ntulele Ward wanted the ward be split into two; Ntulele and Olenkomei. It was proposed that the proposed Melili constituency would border Narok North along Olchorro/Entontol boundary separated by the Nairobi - Narok highway. Reasons being:- 	Narok East Constituency Mosiro Ward, Oletukat Ward, Ongata Naado Ward, Suswa Ward, Nkareta East Ward, Keekonyoike Ward, Ntulele Ward, Ololpironito Ward, Enoosupukia Ward and Idarmat
Representation and benefitting from the allocation of funds from the council. Equal distribution of resources and manpower if their requests were granted	Wards of Narok County.
 3. Proposals related to Narok South Constituency Split Narok south into two; Olululunga Osupuko 	<u>Narok South Constituency</u> Loita West Ward, Morijo Loita Ward, Elang"ata-Enterit Ward, Naroosura Ward, Naikarra Ward, Siana Ward, Mara Ward, Olderkesi Ward, Olkinyei

Public Views	IIBRC Proposals
• The boundary of the proposed constituencies will be cutting across the current constituency from Mao forest to the north and to Loita division on the south.	Ward, Olkiriane Ward, Nkareta West Ward, Maji Moto Ward, Lemek Ward, Melelo Ward and Ololulung"a Ward of Narok County.
 The area is vast with estimated 10,444 km² square and the boundary with other constituencies should remain the same The infrastructure within the constituency is poorly done only the Naroosura, Loita, Lemek/Aitong and significant sections of Narok-Sekenani roads are only passable during the dry seasons 	Narok West Constituency Sagamian Ward, Olmekenyu Ward, Sogoo Ward, Mulot Ward, ololoipangi and Olmekenyu Sublocation of Ololunga ward and Enelerai Ward and Ilmotiook Ward of Narok County.

(ii) IIBRC Proposed Map for Narok County



No issues emerged.

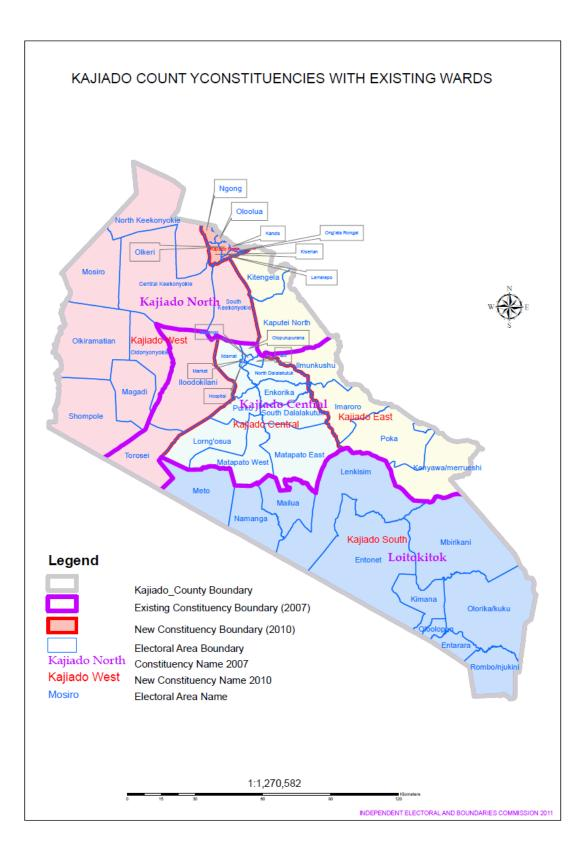
4.3.35 Kajiado County

(i) Public Presentations and IIBRC Proposals on Constituency Boundaries

IIBRC Proposals
Mency Kajiado North Constituency Ngong Ward, Oloolua Ward, Kandis Ward, Ngong Ongata Rongai Ward, Kiserian Ward, Olkeri Ward, Lemelepo Ward of Kajiado County.
KajiadoKajiadoShompoleWard,MagadiWard,OldonyonyokieWard,IloodokilaniWard,OlkiramatianWard,NorthNorth
be split in the rds.
uencyKajiado East ConstituencyOloosirkon-SholinkeWard, Kitengelaat willWard, Kaputei North Ward, Ilmunkushisions -Ward, Ilmaroro Ward, Poka Ward and Kinyewa-Merrueshi Ward of Kajiado County.cy and hirobi -County.
Park to Park to Fibe of Park to Fibe of Park to Purko Ward, Olopurupurana Ward, Ildamat Ward, Market Ward, Majengo Ward, Eiti Ward, Hospital Ward, Purko Ward, South Dalalakutuk, Lorng"osua Ward, Enkorika Ward, Meto Ward, Matapato West Ward, Namanga Ward, Mailua Ward, Matapato East Ward of Kajiado County.
putting Ward

Public Views	IIBRC Proposals
Kajiado West, Kajiado East(Isinya division of Kajiado North constituency and Mashuru division of Kajiado Central division), and Kajiado south.	
 Proposal 4. Create Ngong Constituency:- Boundaries of the proposed Ngong to be: The Ngong Hill to the West The Kiserian River to the East The Mbagathi river to the South; Ngong Forest and Kibiko Escarpment to The South west. Proposal 5. Option 1 Kajiado East:- They proposed to be curved from the two districts (Kajiado Central and Kajiado North) Option 2 Kajiado East Kajiado Central and Kajiado North) Option 3 Namanga Kajiado West The two constituencies to be curved from the two districts (Kajiado Central and Kajiado North)	
3. Proposals related to Kajiado South Constituency	
 Proposal 1. change the name of Loitoktok constituency to Kajiado South Constituency and every location to be made a ward; Kajiado South constituency should to remain as presently constituted (should not be divided); Rombo Group Ranch to be squarely in Loitoktok constituency/District; Proposal 2. Split the constituency into two: Loitokitok West and Loitokitok East. 	<u>Kajiado South Constituency</u> Lenkisim Ward, Entonet Ward, Mbirikani Ward, Kimana Ward, Olorika-Kuku Ward, Oloolopon Ward, Entarara Ward and Rombo-Njukini Ward of Kajiado County.

(ii) IIBRC Proposed Map for Kajiado County



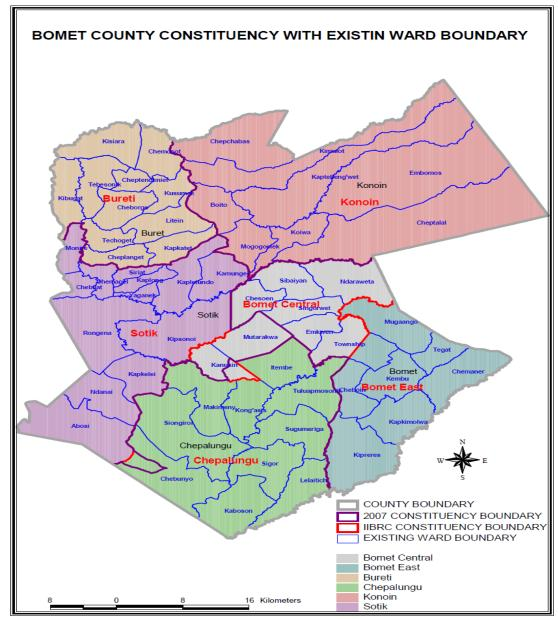
No major emerging issues

4.3.36 Bornet County

(i)

Public Views	IIBRC Proposals
	IIDRC I Toposais
 Proposals related to Sotik Constituency Proposals to create sotik North Constituency were presented. 	Sotik ConstituencyMonire Ward, Chemagel Ward, Kamungei Ward, Kapkelei Ward, Ndanai Ward, Abosi Ward, KipsonoiWard, Rongena Ward, Chebilat Ward, Kaplong Ward, Yaganek Ward, Siriat Ward
 2. Proposals related to Chepalungu Constituency It was proposed that it should be retained as it is. 	<u>Chepalungu Constituency</u> Lelaitich Ward, Kaboson Ward, Sigor Ward, Itembe Ward, Tuluapmosonik Ward, Makimeny Ward, Kong"asis Ward, Sugumeriga Ward, Siongiroi Ward and Chebunyo Ward of Bomet County.
 3. Proposals related to Bomet Constituency The constituency to be split into two namely: Bomet Central constituency to comprise of Bomet central division and the boundary of the proposed constituency should follow the current divisional administrative boundaries without any alterations and all should extend to Bomet town Bomet East constituency to comprise Longisa division 	Ward of Bomet County. <u>Bomet Central Constituency</u> Chesoen Ward, Kanusin Ward, Mutarakwa Ward, Sibayan Ward, Singorwet Ward, Township Ward Part, Ndaraweta Ward,
 4. Proposals related to Konoin Constituency Proposal to create another constituency to be shared between Bureti and Konoin constituencies as:- Konoin (Current Konoin Constituency) Bureti Central (Vurrent Bureti Constituency) Bureti North (To take Kimulot Division from Konoin Const. And Roret Division from Bureti Const.) The public proposed split to affect the two neighbouring constituencies of Konoin and Bureti.	Mogogosiek Ward, Koiwa Ward, Embomos Ward, Kaptebengwet Ward, Kimulot Ward and Saosa Ward of Bomet County.





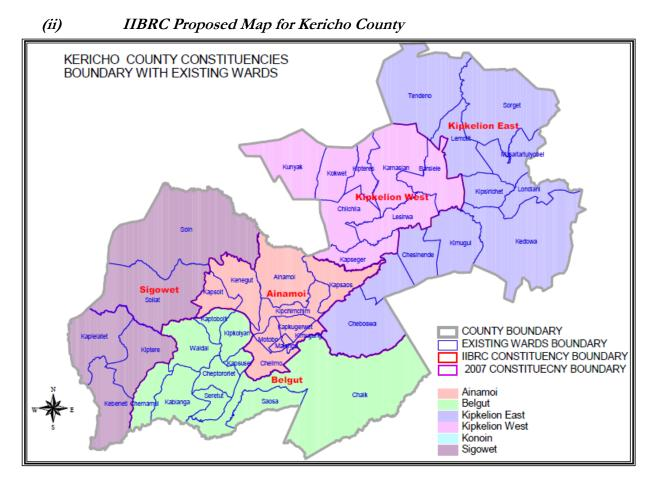
(ii) Emerging Issues (Acording to the JLA Report)

No major emerging issues.

(iii) IEBC Proposals

4.3.37 Kericho County

1 11	blic Views	IIBRC Proposals
1 1		Kishalian East Constitution
	Proposal related to Kipkelion	<u>Kipkelion East Constituency</u>
	Constituency	Londiani Ward, Kimugul Ward, Kipsirichet
-		Ward, Masaita-Toiyobei Ward, Chesinende Ward,
	Proposal presented on the creation of	Kedowa Ward, Sorget Ward, Lemotit Ward,
	Kepkelion West Constituency and	Kapseger Ward, Cheboswa Ward, and Tendeno Ward of Kericho County.
_	Kepkelion East Constituency.	of Keneno County.
		Kipkelion West Constituency
		Kunyak Ward, Kapseger Ward (Tugunon and
		Chepcholiet Sublocations) (Part), Moniat (Kamarus
		Sublocation) Ward Part, Kokwet Ward, Chilchila
		Ward, Kipteres Ward, Kamasian Ward, Barsiele
		Ward and Lesirwa Ward of Kericho County.
	Proposal related to Ainamoi	<u>Ainanmoi Constituency</u>
(Constituency	Ainamoi Ward, Kapsaos Ward, Kipchimchim Ward,
		Kimugungu Ward, Kapkugerwet Ward, Majengo
•]	No proposal was presented.	Ward, Soin (Kechiliat and Kapkomonom
		Sublocations) Ward (Part), Hospital-Biashara Ward,
		Motobo Ward, Chelimo Ward, Kenegut Ward and
		Kapsoit Ward of Kericho County.
	Proposal related to Belgut Constituency	Belgut Constituency
	Three proposals given. Two indicating that	Chemamul Ward, Kabianga Ward, Waldai Ward,
	it should remain as it is and the third one	Kaptoboiti Ward, Seretut Ward, Cheptororiet Ward,
	indicating that it should be subdivided into	Kipkoyan Ward, Kapsurer Ward, Chaik Ward and
	Belgut North Constituency and Belgut	Saosa Ward of Kericho County.
2	South Constituency	Sigowet Constituency
		Kaplelartet Ward, Kiptere Ward, Kebeneti Ward,
		Soliat Ward and Soin Ward Part of Kericho County.
4 1	Proposal related to Bureti Constituency	Bureti Constituency
	r contraction 2 and a construction	Cheplanget Ward, Kapkatet Ward, Kibugat Ward,
• '	Two proposals given:- Split the	Chemosot Ward, Cheborge Ward, Cheptendeniet
	Constituency into two to create Bureti	Ward, Litein Ward, Kusumek Ward, Tebesonik
	North Constituency and Bureti South	Ward, Kisiara Ward and Techoget Ward of Kericho
	Constituency.	County.
		, ,
•	An additional constituency to be shared	
	among, Buret, Konoin and Sotik	
	Constituencies.	



(ii) Emerging Issues (Acording to the JLA Report)

a) Ainamoi

Historical ties were not considered during the delimitation and consultation was not done on where the boundaries should be.

b) Kipkelion West

The Means of communication was no considered since the headquarters of the new constituency is far from the residents. The Population quota of the wards needs to be redistributed to ensure balanced population in the Kipkelion West and East Constituencies.

4.3.38 Kakamega County

(i) Public Presentations and IIBRC Proposals on Constituency Boundaries

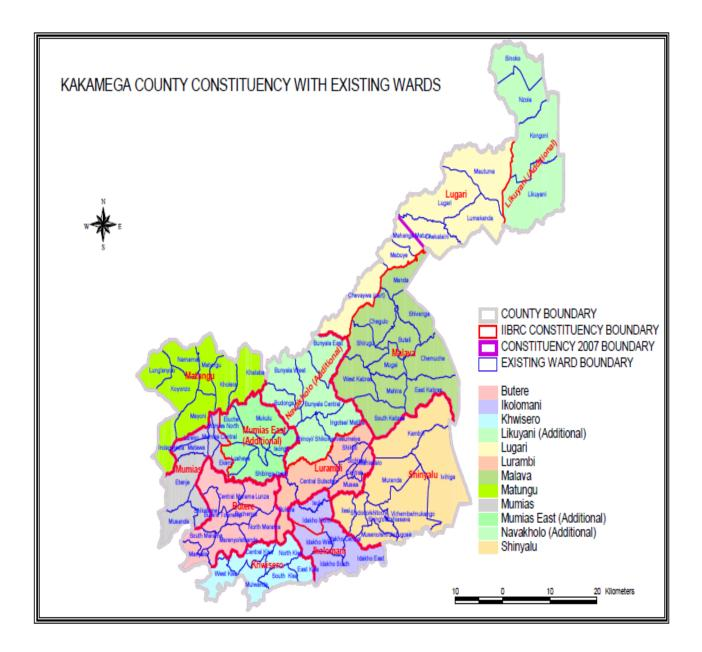
Publi	ic Views	IIBRC Proposals
1 D		
The for hearing • Spl Th Mu Its wit 648	oposals related to Mumias Constituency ollowing proposals were made during the public gs as concerns Mumias Constituency: lit the current Mumias Constituency into two. e first part is <u>Mumias</u> which will comprise of umias Central Division and South Wanga Division. Population is estimated at 124,321 inhabitants th an area of 191.8 Km2 and Population Density of 8 people/Km ² . The Proposed wards for Mumias	Mumias Constituency Mumias Central Ward, Nucleus-Mumias North Ward, Ekero Ward, Lureko Ward, Matawa Ward, Etenje Ward, Shikalame Ward and Musanda Ward of Kakamega County.
En Es Ch	onstituency Etenje, Musanda, Eshikalawe, Buchifi, nasinjira, Emukhuwa, Bungasi, Eshikhalame, hihaka, Municipality, Mwigunda, Matawa, Lubinu, ibale, Ekero, Kamashia, Bomanyi, Nucleus and reko (Total of 18 wards).	Mumias East Constituency East Wanga Ward, Eluche Ward, Lusheya Ward, Mukulu Ward, Isongo Ward and Shibinga Ward of Kakamega
Wa Th De has wa Au	te second one is <u>Mumias East</u> to comprise of East anga and Wanga Mukulu with an area of 134.6Km ² . e Projected population is103,230 and Population ensity of 766.72 people/Km2. East Wanga Division s Eluchea, Eluche, Shibinga, Makhwale, Shianda rds.Wanga Mukulu Division comprise of Malaha, inga, Mbomini, Makunga, Mukubu, Isongo and naimba ward.	County.
	oposals realted to Matungu constituency	Matungu Constituency
Split M 1. Ko fol Lu and	Iatungu constituency into; byonzo constituency - will comprise of the lowing locations/wards: Indangalasia, Koyonzo, ng'ganyiro, Namamali, Nanyeni, Munami, Mirere; d	Matungu Ward, Lunga''anyiro Ward, Namamali Ward, Koyonzo Ward, Mayoni Ward, Indangalasia Ward, Kholera Ward, Khalaba Ward of Kakamega County.
fol Ma	atungu Constituency- will comprise of the lowing locations/wards: Khalaba, Mayoni, atungu, Kholera, Musamba, Makale, Mwira and amulungu	
	ternatively take;	
Mi Ma	oyonzo, Nanyeni, Lung'anyiro, Munami, Emanani, rere, Indangalasia, Mayoni, Makale, Ikama, atungu, Namulungu, Kholera, Khalaba and asambe wards should form Matungu Constituency;	
	is should comprise of three (3) municipality wards	
	d 12 county council making a total of 15 wards.	
3. Pro	oposals for Khwisero Constituency	<u>Khwisero Constituency</u>

Public Views	IIBRC Proposals
(iii) Khwisero Costituency (Sub – divided) Khwisero East Constituency to cover proposed Khwisero North and Khwisero East division and Khwisero West Constituency_to cover proposed Khwisero West division and Khwisero Central division.	West Kisa Ward, Central Kisa Ward, East Kisa Ward; South Kisa Ward, Mulwanda Ward and North KisaWard of Kakamega County.
 It was proposed that Esherombe to be reinstated as a ward; Mulwanda should be divided into two wards (Mulwanda and Mushiangubu); North to be divided into two wards (North and Mundorerwa); and Central be divided into two (Central and Township); 	
 It was further proposed that the Constituency be subdivided into two: East Bunyore and West Bunyore. 	
4 Proposals for Butere Constituency	Butere Constituency
 (iv) Proposal to split Butere (Butere North Constituency) – to cover Lunza and Butere divisions. Shiatsala (Butere South Constituency) – to cover Shiatsala and proposed Marenyo divisions. Alternatively: Divide Butere into two Constituencies namely South Butere and North Butere and create new wards :- Eshitari, Imanga, Shiraha, and Marenyo; South Butere Constituency should comprise of :- Marama South; Manyala; Shianda; Township; Marama Central; and Imanga; North Butere Constituency should be formed by Marama North; Shiraha; Lunza; Buchenya; Marenyo and Eshitari. 	North Marama Ward, Buchenya Ward, Lunza Ward, Central Marama Ward Butere Township Ward and South Marama Ward, Manyala Ward, Marenyo-Shianda Ward of Kakamega County.
 5 Proposals for Lugari Constituency Proposal 1. (v) Split the current Lugari constituency into: Lugari West - will cover lugari, lumakanda, chekalini, lwandenti and chevaywa locations and Lugari East - will cover nzoia, kongoni, likuyani, mautuma and sinoko locations 	Lugari Constituency Mwamba Ward, Munyuki Ward, Marakusi Ward, Mautuma Ward, Chekalini Ward, Lugari Ward, Chevaywa Ward, Mabuye Ward, Luandeti Ward, Mahanga Maturu Ward of Kakamega County.
 Proposal 2. (vi) Split the current Lugari constituency into: Likuyani constituency; Matete constituency and Lugari constituency Proposal 3. (vii) Split the current Lugari constituency into: Lugari constituency - would comprise of the following 	<i>Likuyani Constituency</i> Likuyani Ward, Sango Ward, Kongoni Ward, Moi"s Bridge-Matunda Ward, Musemwa-Vinyenya Ward and Sinoko Ward of Kakamega County.

Public Views	IIBRC Proposals
locations; Sinoko, Nzoia, Kongoni, Likuyani, Mautuma and Matete constituency - would be composed of; Lumakanda, Lugari, Chekalini, Lwandeti, and Chevaywa locations.	
 Proposal 4. Create Likuyani Constituency from the current Lugari Constituency Proposal 5 (viii) It should be retained as it is. 	
Proposal 6. (ix) Split the current Lugari constituency into:- Lugari constituency and Likuyani Constituency.	
 6 Proposals for Malava Constituency Proposal 1. (x) Merge Malava Constituency with Matete District then Subdivide to: Malava North (or Matete Constituency) Malava South (or Malava Constituency). Proposal 2. Malava South- Constitute of South Kabras, West Kabras, Shirugu Location and Malava North constitute of East Kabras, Central Kabras. 	<u>Malava Constituency</u> West Kabras Ward, South Kabras Ward, East Kabras Ward, Mahira Ward, Mugai Ward, Shirugu Ward, Chegulo Ward, Butali Ward, Chemuche Ward, Shivanga Ward and Manda Ward of Kakamega County.
 Proposal 3. Option 1 Malava South- Constitute of East, South Kabras, Shirugu and Malava North- Shivanga Location, Central Kabras, Chevanywa and Lwandeti Locations Option 2 Malava south- Comprise of East, South, West Kabras and Mwisanjiro (Township)- Proposed and Neural and Malara Narth, Shiranga Division 	
 Named; and Malava North- Shivanga Division, Shirugu The need of the people of Matete District to have their own Constituency is because they have never had a stable chance to participate in political election due to individual political interferences after it was curved out of Lugari District. 	
• All proposals Propose that Matete division be returned to Malava Constituency before it is	

Public Views	IIBRC Proposals
subdivided. 7 Proposals for Lurambi Constituency Proposal 1. a) Split Lurambi constituency into: <i>Kakamega town</i> ; <i>Navakholo</i> – (will comprise of West Bunyala, Nambacha, and east Bunyala Locations-Navakolo division); and <i>Lurambi</i> – (will comprise of the current North Butsotso, South butsotso, Centaral Butsotso, and East butsotso Locations).	Lurambi Constituency Sichirayi Ward, Central Ward, Milimani Ward, Amalemba Ward, Matende Ward Musaa Ward, Bukhulunya Ward, Shibiriri Ward, Maraba Ward, Mahiakalo Ward and Shikoti Ward, Bukura Ward, Central Butsotso Ward of Kakamega County.
Proposal 2.b) Split lurambi into:- Lurambi North; Lurambi South; and Navakholo Constituencies.	Navakholo ConstituencyShinoyi-Shikomari-EsumeiyaWard,Budonga Ward, Ingotse-Matiha Ward,BunyalaCentral-NambachaBunyala East-Namirama Ward, Sidikho-Kochwa Ward of Kakamega County.
 8 Proposals for Shinyalu Constituency c) Proposal to split Shinyalu constituency into: - Ileho Constituency (to cover Ivihiga and Kambiri divisions) and Shinyalu Constituency (comprising of West and Central isukha divisions) 	<u>Shinyalu Constituency</u> Kambiri Ward, East Isukha Ward, Murhanda Ward, Ivihiga Ward, Virhembe-Mukango Ward, Shing'oto- Shiasava Ward, Museno-Shirulu-Lukose Ward, Shidodo-Shitochi Ward and Ilesi Ward of Kakamega County.
 9 Proposals for Ikolomani Constituency d) Split Ikolomani Constituency into two as follows: <i>Ikolomani North</i> -(to comprise of proposed Ikolomani North and central divisions) and <i>Ikolomani south</i> -(To comprise of Ikolomani East and South divisions). 	<i>Ikolomani Constituency</i> Idakho North Ward, Idakho Central Ward, Idakho East Ward, Idakho North Ward and Idakho South Ward of Kakamega County.

(ii) IIBRC Proposed Map for Kakamega County



a) Malava

The Population quota was not adhered to. The population of Malava is beyond the National quota, at a population of 205'166 in area of 427.40 sq.km and yet was not subdivided.

4.3.39 Vihiga County

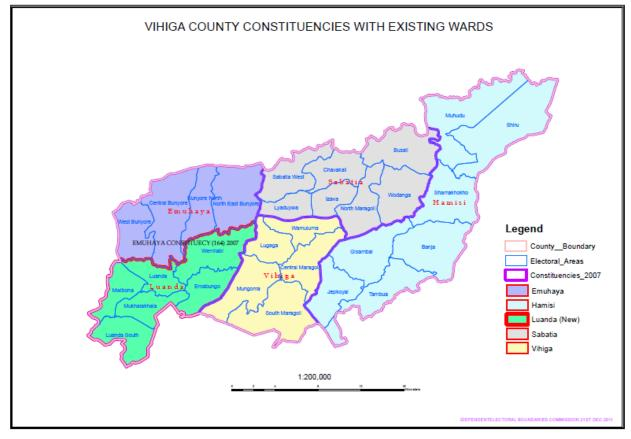
(i)

Public Views	IIBRC Proposals
 Proposals related to Vihiga Constituency Proposal 1. Vihiga Municipal Constituency or "Wambale" for the Maragolis to include: Wamuluma, Central Maragoli, Izava North, Izava South and part of Chavakali and West Maragoli locations; and To be curved from Sabatia and Vihiga constituencies. Proposal 2. Split Vihiga constituency to create:- Mbale constituencies should be brought together so that a new constituency will be curved out to form Mbale constituency; and Mbale constituency will incorporate the current Chavakali division of Sabatia district in addition to Mbihi, chambiti, Kegoye and Chango sub - locations of Vihiga district; Sabatia constituency. 	<u>Vihiga Constituency</u> Wamuluma Ward, Lugaga Ward, Mungoma Ward, Central Maragoli Ward and South Maragoli Ward of Vihiga County.
 2. Proposals related to Sabatia Constituency Proposal 1. Convert the following proposed divisions to constituncy Division 1-Wadonga and North Maragoli location, Division 2-Busali East and West Division 3-West Maragoli and Chavakali locations, Division 4-Izava north and South location Division 6- Lugaga, Mung'oma location, Division 5-Central and south maragoli location; and Vii. Vihiga municipality. Proposal 2. Merge Sabatia and Vihiga Constituency and create and create 3 constituencies namely: <i>Mbale, Sabatia and</i> <i>Vihiga</i> 	Sabatia Constituency Busali Ward, Wodanga Ward, North Maragoli Ward, Chavakali Ward, Ezava Ward, Lyaduywa Ward and Sabatia West Ward of Vihiga County.
 3. Proposals related to Hamisi Constituency Proposal 1. Hamisi constituency split to; 1. Itirichi Yiivwakwe (East Tiriki) 	<u>Hamisi Constituency</u> Muhudu Ward, Shiru Ward, Shaviringa

Public Views	IIBRC Proposals
 2. Itirichi Yiitunen (West Tiriki) Proposal 2. Create Hamisi <i>Hamisi West constituency</i> by combining Tambua, Jepkoyai, Banja and Gisambai; and <i>Hamisi East constituency by</i> combining Senende, Shiru, Shamakhokho and Muhundu. 	Ward, Shamakhokho Ward, Banja Ward, Gisambai Ward, Tambua Ward and Jepkoyai Ward of Vihiga County.
 4. Proposals related to Emuhaya Constituency Split Emuhaya constituency to create:- i. Emuhaya constituency; and ii. Luanda constituency. 	Emuhaya Constituency East Bunyore, Bunyore North Ward, North East Bunyore Ward, Central Bunyore Ward and West Bunyore Ward of Vihiga County. Luanda Emuhaya Constituency Wemilabi Ward, Emabungo Ward, Luanda Ward, Mwibona Ward, Luanda South Ward and Mukhalakhala Ward of Vihiga County.

(ii)

IIBRC Proposed Map for Vihiga County



No major emerging issues.

4.3.40 Bungoma County

(i)

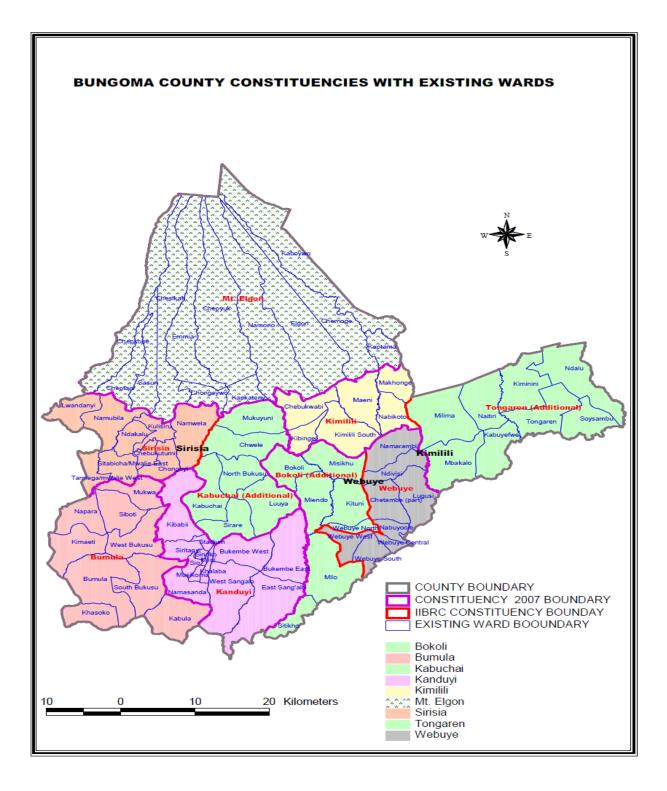
Public Presentations and IIBRC Proposals on Constituency Boundaries

Public Views	IIBRC Proposals
1 Proposals realted to Mt Eleon Constituon av	
1. Proposals realted to Mt. Elgon Constituency Option1	Me Elaron
 Mt. Elgon West constituency /district (Cheptais) will comprise of Chepatis and Kopsiro divisions with Cheptais, Chepkube, Sasuri, Cheongenywo and Kapkateny locations; Mt. Elgon East constituency (Kapsokwony) will comprise of Kapsokwony, Kaptama divisions with Kamuneru, Nomorio, Elgon, Kapsokwony, Chemoge, Kongit, Kaptama and Kaboywo locations; 	<u>Mt. Elgon</u> Cheptais Ward, Chepkube Ward, Sasur Ward, Chesikak Ward, Emmia Ward, Chengeywo Ward, Kapkateny Ward, Chepyuk Ward, Namorio Ward, Elgon Ward, Chemoge Ward, Kaboywo Ward and Kaptama Ward of Bungoma County.
Option 2	
 Mt. Elgon West constituency/district (Cheptais) will comprise of Chepatis and Kopsiro divisions with Cheptais, Chepkube, Sasuri, Cheongenywo and Kapkateny locations; Mt. Elgon East constituency/district (Kapsokwony) will 	
comprise of Kapsokwony, Kaptama divisions with Kamuneru, Nomorio, Elgon, Kapsokwony, Chemoge, Kongit, Kaptama and Kaboywo locations;	
3. Mt. Elgon Central constituency	
Option 3.	
1. Create Endebese Constituency	
2. Proposals realted to Sirisia Constituency	<u>Sirisia Constituency</u>
 It was proposed that:- <i>Kabuchai</i> constituency to comprise of Nalondo, Kabuchai, Chwele and Mukuyuni divisions; this will cover the entire Bungoma central district <i>Sirisia</i> constituency to comprise of the old Sirisia with code 	Namwela Ward, Kulisiru Ward, Chongoyi Ward, Ndakalu Ward, Namubila Ward, Lwandanyi Ward, Chebukutumi Ward, Sitabicha-Mwalie East Ward and
171 and it will cover Sirisia, Namwela, Lwandanyi and Malakisi division which will cover the entire Bungoma west district with Changara.	Tamlega-Mwalie West Ward of Bungoma County.
• <i>Sirisia</i> constituency to comprise of the old Sirisia with code 171 and it will cover Sirisia, Namwela, Lwandanyi and Malakisi division which will cover the entire Bungoma west district with Changara.	<u>Kabuchai Constituency</u> Mukuyuni Ward, Chwele Ward, Kabuchai Ward, North Bukusu Ward, Luuya Ward and Sirare Ward of Bungoma County.
3. Proposals related to Bumula Constituency	
 Proposal 1. Proposed that the following locations form the <i>Bumula constituency</i>:-Musikoma, Mabusi, Bumula, Khasoko, Bukusu, Kabula; 	<u>Bumula Constituency</u> Kabula Ward, South Bukusu Ward, Khasoko Ward, Bumula Ward, West Bukusu Ward, Kimaeti Ward, Siboti

Public Views	IIBRC Proposals
 Proposed the creation of <i>Siboti Constituency</i> having the following wards:-Kibuke; Kimaieti; Napara; Siboti; waisawahi and Mukwa; The following Wards were proposed to be created:-Nakhawana, Nasianda, Mabusi, Watoya, Nabudalaya, Siboti, Mwomo, Mayanja, Lumboka, Isawahi, Musakasa. Proposal 2. (vii) <i>Kibabii constituency</i> be created out of Bumula and Kanduyi constituencies and it will comprise of Kibabii, Mukwa, Siboti, Napara, Kimaeti, West Bukusu Locations and Sinoko Ward and Siranyi Wards. 	Ward, Napara Ward and Mukwa Ward of Bungoma County.
 4. Proposals realted to Kanduyi Constituency Kanduyi constitutes: Bungoma South District, and Kanduyi Division. It was proposed for the creation of Sang'alo constituency to be curved out of Bumula and Kanduyi constituency which will comprise of the following areas: Bukembe location East Bukusu location Khalaba sub-location and Parts of Kabula location; 	Kanduyi Constituencies Bukembe West Ward, Bukembe East Ward, East Sang'alo Ward, West Sang'alo Ward Kibabii Ward, Stadium Ward, Siritanyi Ward,Sinoko Ward, Mjini Ward, Sio Ward, Musikoma Ward, Milaba Ward, Namasanda Ward of Bungoma County.
 5. Proposals realted to Webuye Constituency An area of 214.8 Km² as per 1999 census. Proposed to divide Webuye into two constituencies: Ndivisi and Webuye; Requested Kibisi location to be part of Ndivisi constituency; Correct the mistake of wards done by transferring districts and transfer Lwandeti to Webuye and rename it Malaha while 	Webuye Constituency Webuye South Ward, Nabuyoole Ward, Webuye North Ward, Webuye East Ward, Chetambe Ward, Lugusi Ward, Ndivisi Ward and Namarambi Ward of Bungoma County.
 Lwandeti ward should remain in Lugari; Ndivisi Constituency should have the following locations:- Chetambe; Lukusi; Namarambi and Ndirisi; Requested for Mbakalu and Misikhu Sublocations to be added up the population to 97,384; Proposed Ndivisi Constituency to comprise of the following locations:- Chetambe, Lukusi, Namarambi and Ndivisi; Proposed to borrow Mbakalu sub-location and Misiku sub- location to form part of Ndivisi constituency. 	<u>Bokoli Constituency</u> Bokoli Ward, Misikhu Ward, Milo Ward Sitikho Ward, Miendo Ward and Kituni Ward of Bungoma County.
 6. Proposals realted to Kimilili Constituency Proposal 1. It is formed out of current Kimilili and Bungoma North District with a Population 135,000 inhabitants; The Bungoma North District should be divided create a new District called Tongaren which should in turn be Split into two constituencies. 	<u><i>Kimilili Constituency</i></u> Chebukwabi Ward, Kibingei Ward, Kimilili SouthWard, North Ward, Maeni Ward, Makhonge Ward and Nabikoto Ward of Bungoma County. <u><i>Tongaren Constituency</i></u>

Public Views	IIBRC Proposals
 The two constituencies should be:-Tongaren constituency should run from River Nzoia to Kiminini River while Naitiri constituency should run from Kiminini river to Kamukuywa river. Proposal 2. 1. Tongaren constituency to comprise of the old Tongaren and Ndalu divisions. The feature that delineates the constituency is river Kamukuywa and it borders Saboti and Lugari constituency. 	Mbakalo Ward, Milima Ward, Kabuyefwe Ward, Tongaren Ward, Soysambu Ward, Kiminini Ward , Naitiri Ward and Ndalu Ward of Bungoma County.
2. Naitiri constituency/Kimilili to comprise of two divisions namely Mbakalo and central division, the feature that delineates this constituency is river Kamukuywa as the district boundary for Kimilili constituency and Tongaren Constituency. This has been the old boundary for the two divisions and it borders Mt. Elgon, Webuye and Sirisia constituencies	

(ii) IIBRC Proposed Map for Bungoma County



No major emerging issues.

4.3.41 Busia County

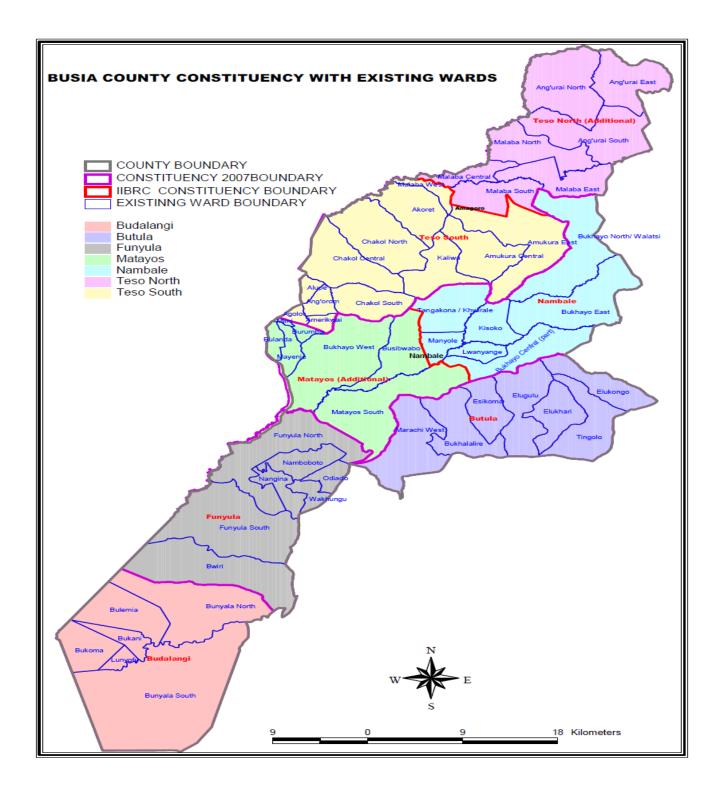
(i) Public Presentations and IIBRC Proposals on Constituency Boundaries

P	ublic Views	IIBRC Proposals
1.	Proposals related to Nambale Constituency Nambale is the most highly populated constituency with over 200,000 people; Geographical area of over 400 square Km. Two rivers that interferes with communication, thus, Sio River and River Walati which joins River Sio at Nambale Nambale Constituency has two districts: Nambale and Busia;	<u>Nambale Constituency</u> Tangakona-Khwirale Ward; Manyole Ward; Lwanyange Ward; Bukhayo North-Walatsi Ward; Bukhayo East Ward; Kisoko Ward; Bukhayo Central Ward of Busia County.
•	Nambale should be divided into two Constituencies which should be exactly identical to the two districts; Nambale District be called Bukhati – (Nambale Constituency) while Busia District which comprises of Matayos and Busia Municipality to be called Busia/Matayos Constituency There should be no attestation to the administrative boundaries; Changes should be within the existing administrative boundaries; Busia Municipality has four wards from Amagoro, Four wards from Busia District. This should remain as an entity;	<u>Matayos Constituency</u> Busibwabo Ward; Matayos South Ward; Bukhayo West Ward; Burumba Ward; Mayenje Ward; Bulanda Ward and Mjini Ward of Busia County.
2.	 Proposals related to Budalangi Constituency Bunyala South Ward should have two more wards as it was in 1997 - Ajula ward; Bunyala East should be split into two: -Bunyala East and Bunyala North. This is due to the fact that it is densely populated with a population of 20,000 and floods make it impossible for one Councillor to serve these people; Split Budalangi Constituency along River Nzoia into two for easy service delivery and development; There is need recovery of Islands from Uganda: Sigulu, Ama, Siamulda, Siro, Sagiti, Lolwe and Musambwa; Based on Historical reasons areas from Usonga along the Yala Delta be placed in Bunyala; On the Yimbo side, there were requests that Bunyala goes up to some level and leaves it for Budalangi i.e. 	Budalangi Constituency Bunyala North Ward, Bulemia Ward, Bukani Ward, Bukoma Ward, Lunyofu Ward; and Bunyala South Ward of Busia County.

Public Views	IIBRC Proposals
 Mau Mau road which is graded up to Goi River and beyond the slopes of Got Ramogi; The neighbouring road which Members of Parliament grades some roads upto some level and leaves it for Bundalangi i.e. Mau Mau road which is graded up to Nyadorera and then its left about 12 Km thus, the section should now be officially given to Budalangi. The Chairman was not convinced that, the Bunyala had agreed to divide the Constituency into two. There were no figures, no maps or memorandum presented on administrative units. 	
 3. Proposals related to Funyula Constituency Split Funyula Constituency into two:-<i>Funyula North</i> and <i>Funyula South</i>. 	<u>Funyula Constituency</u> Funyula North Ward; Namboboto Ward; Odiado Ward, Wakhungu Ward; Nangina Ward; Funyula South Ward; and Bwiri Ward of Busia County.
 4. Proposals related to Amagoro Constituency Proposal 1. Split Amagaro into two constituencies: Teso North- Colonial North Teso Location and Teso South – Colonial South Teso Location 	<i>Teso South Constituency</i> Malaba West Ward, Amukura East Ward, Amukura Central Ward, Akoret Ward, Chakol North Ward, Kaliwa Ward, Chakol Central Ward, Chakol South Ward, Alupe Ward,
 Proposal 2. Split Amagoro into:- 1. Amukura Constituency – Comprise of : Busia town, Ochude, Omong'ura, Asing'e, Apegei, Angorom, Okame, Kaujakito, Kaliwa, Kotur, Amukura, Kwang'amoru, Aremit, Akoret, okatekok 2. Amogoro Constituency – Walatsi, Lupinda (Bukhayo Reverted original name which is Lupinda), Kimaeti, Akadetewai, Amoni, Amagoro, Kamolo, Kamuriai, 	Ang"orom Ward, Amerikwai Ward and Agolot Ward of Busia County.
 Akadetewai, Aliholii, Alihagolo, Kalilolo, Kalilulia, Katakwa, Kokare, Aboloi, Kocholya, Kotur, Okuleu, Osajai; 3. Angurai- Aboloi, Angurai, Changara, Chamasini, kakapel, Katakwe, Kolanya, Moding, Lwandanyi, Namubira, Malakisi 	<u>Teso North Constituency</u> Malaba Central Ward, Malaba South Ward, Malaba East Ward, Malaba North Ward, Ang"urai Ward, Ang"urai North Ward, Ang"urai East Ward of Busia County.

Public Views	IIBRC Proposals
 5. Proposals related to Butula Constituency No proposal to split constituency however, Split Wards/Locations as follows:- Marachi East, (Tingolo, Bumala, Elukongo), Elukhari (Elukhari), Elugulu (Bukhuma, Elugulu,) Mariachi Central (Bukhalalire, Sikoma, Kingandole,) Bumala Bujumba, (Ikonzo Bujumba) It is inhabited by Abamarachi Luhya sub-tribe. No expansion or interference with boundaries. They should remain intact; Requested for more wards. 	<u>Butula Constituency</u> Marachi West Ward, Bukhalalire Ward, Esikoma Ward, Elugulu Ward, Elukongo Ward, Elukhari Ward and Tingolo Ward of Busia County.

(ii) IIBRC Proposed Map for Busia County



No major emerging issues.

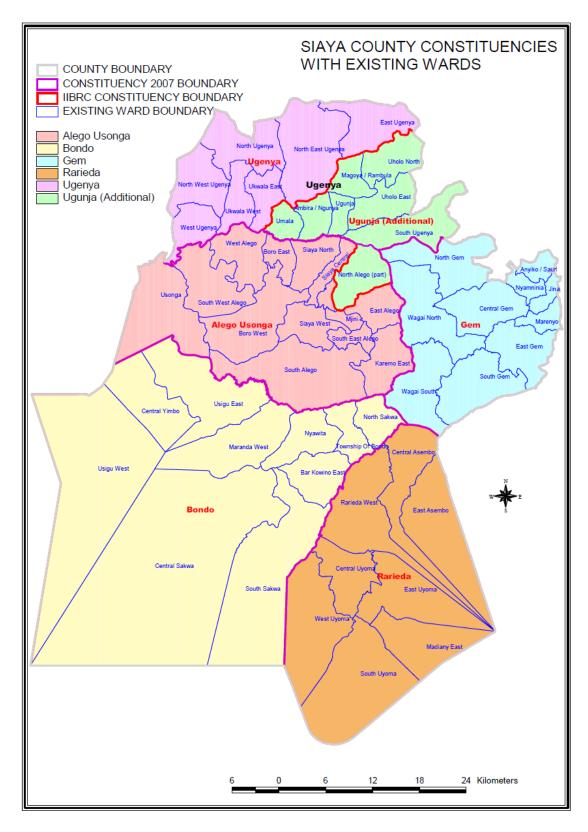
4.3.42 Siaya County

Pu	ablic Views	IIBRC Proposals
1.	Proposals related to Alego Constituency	
•	Three proposals were made:	<u>Alego Usonga Constituency</u> Mjini Ward, Siaya East Ward, Siaya
i)	. The constituency to be split into two namely: Alego East – comprising of Umala and Kogelo division and Alego West – Comprising of Boro and Uranga division of Siaya district.	West Ward, SiayaNorth Ward, Siaya Central Ward, Usonga Ward, West Alego Ward, South West Alego Ward, East AlegoWard, South Alego Ward, Boro West Ward, Boro EastWard and
ii)	. The constituency to be split into three namely; Alego East (Umala and Kogelo division) Alego Central (Boro division) and Alego West (Uranga division)	South East Alego Ward of Siaya County.
Ale	Alego constituency be sub-divided into two; go Constituency – Eastern part comprising of East go, South East Alego, South Alego, Township and rth Alego location.	
	ego Usonga – (Central Alego, South Central Alego, ath West Alego, West Alego and Usonga location.	
2.	Proposals related to Ugenya Constituency It was proposed to split Ugenya Constituency into Two namely Ugunja Constituency and Ugenya Constituency.	Ugenya Constituency Ukwala West Ward, Ukwala East Ward, North West,Ugenya Ward, North Ugenya Ward, West Ugenya Ward, East Ugenya Ward, Jera Ward, North East, Ugenya Ward and West Ugenya Ward of Siaya County.
		<u>Ugunja Constituency</u> Ugunja Ward, North Alego (Part) Ward, Uholo NorthWard, Uholo East Ward, Ugunja Ward, South Ugenya Ward, Umala Ward, Ambira-Ngunya Ward andMagoya-Rambula Ward of Siaya County.
3. •	Proposals related to Rarieda Constituency It was proposed that Rarieda constituency be Sub- divided into two namely (i) Madiany constituency- made of Madiany East	<u>Rarieda Constituency</u> East Uyoma Ward, West Uyoma Ward, South UyomaWard, Central Uyoma Ward, East Asembo Ward

(i) Public Presentations and IIBRC Proposals on Constituency Boundaries

	and West. (ii) Rarieda constituency- made of Rarieda East and West	and Central Asembo Ward of Siaya County.
4.	 Proposals related Gem Constituency It was proposed that Gem be split into two namely: (i) Gem Yala – to include Malanga, Yala Division (ii) Gem-Wagai- comprising Wagai, Rera, Bar Kalare Divisions 	<u>Gem Constituency</u> Anyiko-Sauri Ward, Nyamninia Ward, Jina Ward,Marenyo Ward, North Gem Ward, Central Gem Ward, East Gem Ward, Wagai North Ward, Wagai SouthWard and South Gem Ward of Siaya County.
5. (i) (ii) (iii)	Proposals related Bondo Constituency Three proposals were made: That Bondo Constituency be divided into two namely Nyan'goma Constituency – Comprise Nyan'goma, Nango, Ouya divisions and Bondo Constituency To split Bondo constituency into Usigu constituency and Bondo constituency To split Bondo constituency into Bondo Constituency and Bondo Constituency into Bondo Constituency and Bondo South Constituency	Bondo Constituency Oyamo Island, Deda Island, Nyawita Ward, MarandaWest Ward, Bondo Town Ward, Ajigo Ward, BarKowino East Ward, Bar Kowino West Ward, UsiguEast Ward, Usigu West Ward, Central Yimbo Ward,North Sakwa Ward, South Sakwa Ward and Central Sakwa Ward of Siaya County.

(ii) IIBRC Proposed Map for Siaya County



No emergining issues.

4.3.43 Kisumu County

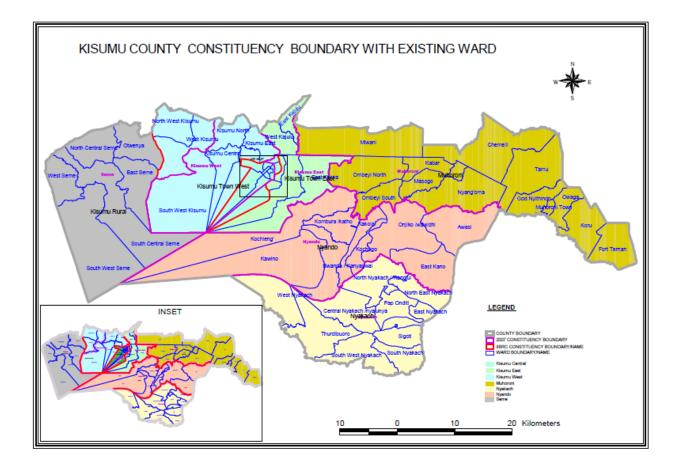
(i) Public Presentations and IIBRC Proposals on Constituency Boundaries

Pı	iblic Views	IIBRC Proposals
1.	ProposalsrelatedtoKisumuRuralConstituency(Seme)Five proposals were made:(i)To split Kisumu Rural into Maseno Constituency and Kombewa Constituency.(ii)To split Kisumu Rural into Seme East and Seme West and create Luanda Constituency(iii)To split Kisumu Rural into Kisumu Town and Seme constituencies.(iv)To split Kisumu Rural into Kisumu Rural and Seme	<u>Seme Constituency</u> North Central Seme Ward, South Central Seme Ward, West Seme Ward, South West Seme Ward, Otwenya Ward and East Seme Ward of Kisumu County.
2.	 Proposals related to Kisumu East Constituency Three proposals were made (i) Kisumu East be split into Kibos constituency and Kisumu Town East constituency (ii) Split KisumuTown East into; a. Kisumu Town East constituency-Comprised East and west Kajulu, Kondele Locations b. Kolwa Constituency- comprise of the entire West Kolwa as it is in the current administration structure; central and East Kolwa location bordering Nyando Constituency to the South of Muhoroni constituency at the Sidho-Obumba-Lie Lan'go Border (iii) Split Kisumu Town East into Kisumu East constituency (Kajulu East and West, Kolwa Central, Kolwa East and Miwani) Kisumu Central Constituency-Comprise of Town, Kondele, Nyalenda and Migosi 	<i>Kisumu East Constituency</i> East Kajulu Ward, West Kajulu Ward, Manyatta Ward,Nyalenda A Ward, East Kolwa Ward and Central Kolwa Ward of Kisumu County.
3.	 Proposals related to Kisumu West Constituency Three proposals were made: (i) To split Kisumu Town West into two namely Kisumu Town West and Kisumu Rural and Rename current Kisumu Rural to Seme Constituency. (ii) To split Kisumu Town West into two and re-align boundaries of the Current Kisumu Town West 	<u>Kisumu West Constituency</u> South West Kisumu Ward, Kisumu East Ward, Kisumu Central Ward, Kisumu North Ward, Kogony Ward, North West Kisumu Ward and West Kisumu Ward of Kisumu County.

Public Views	IIBRC Proposals
Consituency (Proposed Seme Constituency) by transferring West and North West Kisumu Wards/ Locations to the proposed Kisumo Constituency	
 (a) Seme constituency (To cover N.C Seme, S.C Seme, West Seme, S.W Seme, Otwenya, East Seme Locations) (b) Kisumo Constituency (To Cover N.W Kisumu, West Kisumu, S.W Kisumu, East Kisumu, Central Kisumu, North Kisumu Locations) (iii) To split Kisumu Town West into two to create Kisumu Central and Kisumu Constituency. 	<u>Kisumu Central Constituency</u> Kondele Ward, Nyalenda "B" Ward, Railway Ward,Aerodrome Ward, Milimani Ward, Kibuye Ward, Stadium Ward, North Kisumu Ward, Market Ward,Kaloleni-Shauri Moyo Ward and Migosi Ward of Kisumu County
 4. Proposals related to Nyando Constituency Two proposals were made: (i) To split Nyando constituency into Kadibo Constituency and Nyando Constituency (ii) To split Nyando constituency intoWinam Constituency and Nyando Constituency It was also proposed that the following wards be created: (i) A new Tura ward (ii) Subdivision of Awasi to Osiri, EastAwasi, West Awasi wards 	<u>Nyando Constituency</u> Kochieng' Ward, Kawino Ward, Kombura Ward,Bwanda-Kanyagwal Ward, Awasi Ward, East Kano Ward, Kombura-Katho Ward, Kakola Ward, KochogoWard and Onjiko-Wawidhi Ward of Kisumu County.
 Create:- (i) Winam Constituency wards- Comprised of Katho, Kombura, Kochieng' East and West, Kanygwal, Bwanda, Kawino North and Kawino South Wards and for Remaining wards to constitute Nyando constituency; and (ii) Nyando constituency to consist of Tura (New), Kakola, East Awasi(New), West Awasi Kochogo, Onjiko, Ayweyo (New), Magina(New) East Kano wards 	
 5. Proposals related to Muhoroni Constituency Six proposals were made: Split Muhoroni settlement Constituency- Comprise of Muhoroni and Miwani constituencies (Boundary of the Settlement will be adopted) and Muhoroni 	Muhoroni Constituency Miwani Ward, Ombeyi North Ward, Masogo Ward,Nyang'oma Ward, Tamu Ward, Chemilil Ward, God Nyithindo Ward, Muhoroni Town Ward, Owaga Ward,Ward, Fort

Public Views	IIBRC Proposals
 Constituency- formed by the remaining part And for North East Kano constituency to adopt the Miwani Division Boundaries Muhoroni to remain as it is. To review Nyando, Muhoroni and Kisumu East Constituency boundaries and names to include Awasi, Kakola, Kikolo, Kochogo, Wawidhi, Onjiko wards; Muhoroni Constituency to be renamed Kano North Constituency to nclude Muhoroni township, Chemelil, Fort Tenan, God Nyithindo, Koru, Nyang'oma, N.E Kano, Ombeyi, Miwani Locations Nyando Constituency to be renamed Kano East Constituency (v) Kano west Constituency – Comprise of Bwanda/Kanyagwal, Kawino, Kochieng'Kombura/Katho, Kolwa East and Central 	Ternan Ward, Ombeyi South Ward and Kabar Ward of Kisumu County.
 6. Proposals related to Nyakach Constituency It was proposed that the existing Nyakach constituency be split into Upper Nyakach Constituency and Lower Nyakach Constituency. The following was proposed for the wards: (i) Split Asawo to form Awaso and pap Onditi wards. (ii) Split Oboch to form Oboch and South West Nyakach wards (iii) Split Nyalunya ward to form Nyalunya and Central Nyakach wards (iv) Split North nyakach to form North Nyakach and Rang'ul ward. (v) North Nyakach be split into South Nyakach and South East Nyakach ward 	North Nyakach-Rangul Ward, North East Nyakach-Rangul Ward, North East NyakachWard, South West Nyakach Ward, Sigoti Ward, SouthNyakach Ward, Thurdibuoro Ward, East NyakachWard, West Nyakach Ward, Nyakach-Nyalunya Ward and Pap Onditi Ward of Kisumu County.

(ii) IIBRC Proposed Map for Kisumu County



No major emerging issues.

4.3.44 Homa Bay County

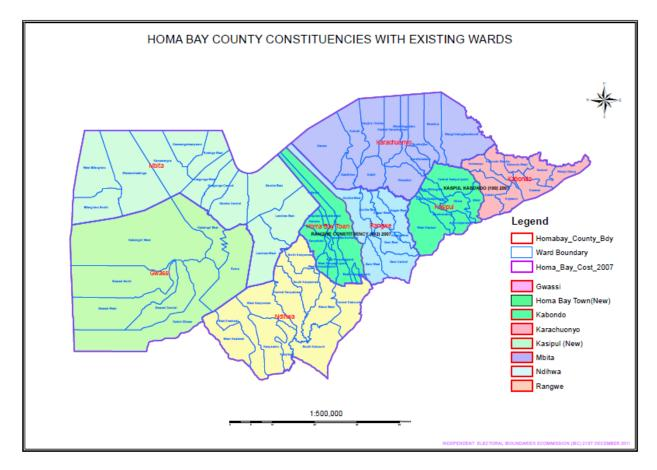
(i) Public Presentations and IIBRC Proposals on Constituency Boundaries

Public Views	IIBRC Proposals
1. Proposals related to Kasipul-Kabondo Constituency	Kasipul Constituency
Option 1	West Kasipul Ward, Central Kasipul
The constituency to be split into two namely;	(Part) Ward, Mawira-Rabuor Ward,
1. Kabondo Constituency created to comprise of the	Wire Hill-Migwa Ward, Sikri Ward,
current Kabondo Division;	Obisa Ward, Ayoro Nyadong''e
2. Kasipul Constituency created to comprise of the current Kasipul Division	Ward, and Kachien Ward.
Option 2	<u>Kabondo Constituency</u>
The current Kasipul Kabondo Constituency be split into	Kawuor Ward, Kojwach Ward,
three;	Kokwanyo Ward,Kabondo-Ramba
	Ward, Kasewe Ward, Wang"chieng

Public Views	IIBRC Proposals
1. Kasipul East Constituency;	Ward and Kakelo Ward
 Kasipul West Constituency; 	
3. Kabondo Constituency	
2. Proposals related to Karachuonyo Constituecny	Karachuonyo Constituency
 Proposal 1. Split the Constituency into three as follows, though respective wards not indicated at all: (i) Karachuonyo South (To Cover Kanyaluo and Kibiri Divisions); (ii) Karachuounyo West (To Cover West and North West Divisions); and 	Ward, Gumba-Jieri Ward, Gendia- Awach Ward, Rambira Ward, Kanyaluo Ward, Kakdhimu Ward, Kanjira-Kobier Ward, Kokoth Ward and Wang'chieng-Karabondi Ward.
(iii) Karachuonyo East (To Cover North East and Central Divisions)	
 Split into two as follows: (i) West Karachuonyo (Covering current West Karachuonyo Divisions); (ii) East Karachuonyo (Covering current East Karachuounyo Divisions) 	
3. Proposals related to Rangwe Constituency	Rangwe Constituency
Proposal 1.	Gem West Ward, Gem Central
• Split Ragwe constituency into;	Ward, Gem East Ward, Kochia West
1. Homa Bay Town; Comprising of Homa Bay town,	Ward, Kochia East Ward, Kagan WestWard and Kagan East Ward.
East and West Kanyadas;	West ward and Fugur Dust Ward
2. Rangwe; Comprising of Gem Asumbi, Kochia and	Homa Bay Town Constituency
Kagan Locations	Kanyabala Ward, Katuma Ward,
	Posta-Bonde Ward, Hospital-Central-
Proposal 2.	Market Ward, Kalanya Ward,
• Split Ragwe constituency into;	Kanyadier-Kothidha Ward, West
(i) Homa Bay Constituency; Along the present	
Asego Division Boundary;	Kanyada (Part) Ward.
(ii) Rangwe; Along the present Rangwe Division Boundary	
4. Proposals related to Ndhiwa Constituency	Ndhiwa Constituency
Proposal 1.	West Kwabwai Ward, East Kwabwai
• Split Ndhiwa into two to create the following:	Ward, WestKanyidoto Ward, Riana West Ward, Kanyikela Ward, South
 (i) Ndiwa East (To cover Pala, Riana, Ndhiwa and Kobodo Divisions); 	Kanyamwa Ward, North Kanyamwa Ward,Central Kabuoch Ward, South
(ii) Ndhiwa West (To cover Kobama and Nyarongi Divisions).	
Proposal 2.	

Pu	blic Views	IIBRC Proposals
•	Split Ndhiwa into two to create the following:	
	(i) Ndhiwa (To Cover Kobado and Ndhiwa	
	Divisions);	
	(ii) Ndiwa East or Riana Constituency (To cover	
	Pala, Riana, Divisions);	
	(iii) Ndhiwa West or Nyarongi Constituency (To	
	cover Kobama and Nyarongi Divisions)	
5.	Proposals related to Mbita Constituency	Mbita Constituency
Op	tion 1	Takawiri Island, Remba Island,
1.	Mbita East Constituency to comprise Mbita Mainland	Rusinga East Ward,West Mfangano
	made up of Gembe East, Gembe Central, Gembe West,	Ward, Mfangano South Ward, GembeEast Ward, Gembe Central
	Lambwe East and Lambwe West locations	Ward, Lambwe East Ward,Lambwe
2.	Mbita West Constituency to comprise all the Mbita	West Ward, Kamasengre Ward,
	islands namely; Mfangano, Rusinga, Takawiri, Remba,	Kaswanga-Wanyama Ward, Waware-
	Ringiti, Atego, and other small island.	Wakinga Ward, Kasgunga Central Ward and Kasgunga West Ward.
Op	tion 2	
1.	Lambwe Constituency that, a constituency be created	
	along the boundaries of Lambwe Valley Settlement	
	Scheme curved out of Mbita constituency with its	
	original boundaries as prescribed by the beacons to	
	include Ruma location now in Gwassi Constituency. The	
	constituency is named Lambwe Valley Settlement	
	Scheme.	
	Mfangano Constituency	
	Mbita constituency	
6.	Proposals related to Mbita Constituency	<u>Gwasi Constituency</u>
•	Suba Central constituency; That, a new constituency	Migingo Island, Kaksingri East Ward, Ruma Ward, Kaksingri West
	be curved out from the old Suba district, i.e. Mbita and	Ward, Gwasi North Ward, Gwasi
	Gwassi constituencies should cede some of their parts and it shall be formed by Sumba, Central and Gwassi	Central Ward, Owich Kibwer Ward
	north divisions;	and Gwasi WestWard of Homa Bay
•	Suba Central constituency comprising parts hived off	County.
	from Mbita constituency, namely the Mfangano division	
	and Central Division hived off from Gwassi	
	constituency. To this will also be added the islands of	
	Ringiti, Remba, Takawiri and other small islands.	

⁽ii) IIBRC Proposed Map for Homa Bay County



(ii) Emerging Issues (Acording to the JLA Report)

No emerging issues.

4.3.45 Migori County

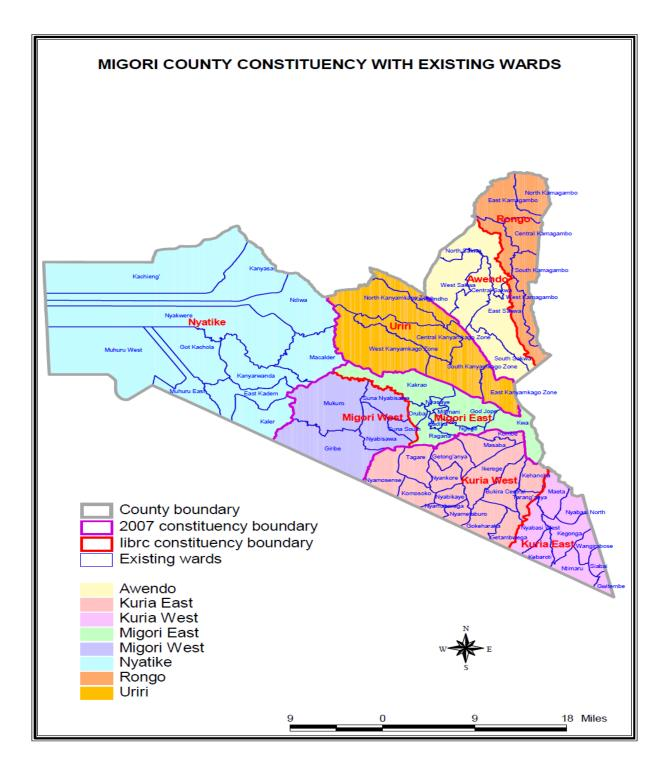
⁽i) Public Presentations and IIBRC Proposals on Constituency Boundaries

Public Views	IIBRC Proposals
 Proposals related to Nyatike Constituency Split into Nyatike into two Constituencies along river Kuja as follows:- North Nyatike Constituency South Nyatike Constituency North Nyatike Constituency North Nyatike Constituency should include:- West and Central Karungu (Thakanchieng ward) East and South East Karungu (Kanyasa ward) North and North East Kadem (Ndhiwa ward) Central Kadem (Nyakwere ward) South East Kadem (Macaldar ward) 	<u>Nyatike Constituency</u> Kachieng' Ward, Kanyasa Ward, Ndiwa Ward, Nyakwere Ward, Kanyarwanda Ward, Macalder Ward, Got Kachola Ward, East Kadem Ward, Kaler Ward, Muhuru East Ward and Muhuru West Ward of Migori County.

Ρι	ablic Views	IIBRC Proposals
•	 South Nyatike Constituency to include:- West Kadem (Got Kachora ward) Southern Kadem (Kanyarwanda ward) Karer Location (Karer ward) Muhuru West location (Muhuri West ward) Muhuru East (Muhuru East ward) Others suggested not to be split Nyatike due to uneven distribution of resources. There were suggestion to split the existing 11 constituencies to 61. The new ones should be:- West Muiru, Mairu South East, Muiru East, Muiru Central, West Kadem, East Kadem, Kater, Central Kadem, South East Kadem, and North Kadem 2. Proposals related to Uriri Constituency It was suggestions that Uriri be divided into two constituencies:- <i>Uriri Constituency</i> and <i>Rapogi Constituency;</i> 	<u>Uriri Constituency</u> North Kanyamkago Zone Ward, Central Kanyamkago Zone Ward,
•	The Boundaries for <i>Uriri</i> Constituency should cover Oyani division and Uriri division; Rapogi Constituency should include Kambogo division and Rapogi division; Currently there are six wards, thus suggestions that each ward be divided into two = 12 wards to create 15 wards up from 12. These will be named as Central Kanyamkago; Karatini; Mpper Kamgundo; Lower Kamgundo; South Kanyamkago; Buware; Kawere; Karateng (New); Lwala; Bware (New); Kinyupe; Kinjope (New); Lower Central Kamyamkago; and Lower Kangundo. Every location to have a councillor	West Kanyamkago Zone Ward, South Kanyamkago Zone Ward, East Kanyamkago Zone Ward and Kamgundho Ward of Migori County.
	3. Proposals related to Migori Constituency	Migori East
•	Migori district has 2 divisions; Suba West which has seven locations and seven wards; and Suba East that has six locations and six wards; Constituency should be divided into two:- Suba West Constituency and Suba East Constituency ; Alternatively, it can be divided into Suna West Constituency and Suna East Constituency ;	0
•	Or it can be divided into Migori East and Migori West being	
•	split along river Migori; <i>The following existing wards</i> Giribe ward, Mukuro ward, God Jope ward, Upper Suna ward, North Suna ward, Ngege ward, Ragana ward and Oruba ward should be divided to form the following new ones - Giribe ward, Wasimeeti ward, Mukuro ward, Rahaa ward, Suna East ward, God Jope ward Rabuor ward, Kwa ward, Otacho ward, North Suna ward, Mapera ward, Ngege ward,	<u>Migori West Constituency</u> Giribe Ward, Suna South Ward, Mukuro Ward, Suna Nyabisawa Ward, Oruba Ward and Ragana Ward of Migori County.

Public Views	IIBRC Proposals
 Ragana ward, College ward, Oruba ward and Nyanguma ward 4. Proposals for Rongo Constituency The Constituency be divided into two:- <i>Rongo Constituency</i> and <i>Awendo Constituency;</i> Boundaries for Awendo constituency to cover two divisions - Awendo and Dede; Rongo Constituency to have two divisions of Rongo and Chamgi Wadu; 	Rongo Constituency West Kamagambo Ward, South Kamagambo Ward, East Kamagambo Ward, North Kamagambo Ward and Central Kamagambo Ward of Migori County.
• Proposed that all existing locations should become wards.	<u>Awendo Constituency</u> North Sakwa Ward, South Sakwa Ward, Central Sakwa Ward, East Sakwa Ward and West Sakwa Ward of Migori County.
 5. Proposals related to Kuria Constituency Split Kuria Constituency into two constituencies:- <i>Kuria East Constituency</i> that will comprise of the following divisions; Kegonga, Chinato, Ntimaru, and Kwiho <i>Kuria West Constituency</i> that will comprise of the following divisions:- Kehancha, Ikerege, Mabera, Masaba, and Isebania; Prposed 7 additional wards to the existing 25 to form a total of 32 wards. 	Kuria West Constituency Nyamosense Ward, Taranga'nya Ward, Tagare Ward, Komosoko Ward, Getonga'nya Ward, Masaba Ward, Kombe Ward, Ikerege Ward, Nyamaharaga Ward, Bukira Central Ward, Gokeharaka Ward, Getambwega Ward, Kehancha Ward, Nyankore Ward, Nyabikaye Ward and Nyametaburo Ward of Migori County. Kuria East Constituency Nyabasi West Ward, Maeta Ward, Nyabasi North Ward, Kegonga Ward, Wangirabose Ward, Ntimaru Ward, Siabai Ward, Gwitembe Ward and Kebaroti Ward of Migori County.

<i>(ii)</i>	IIBRC Proposed Map for Migori County (Kuria Excluded)
-------------	---



No emerging issues.

4.3.46 Kisii County

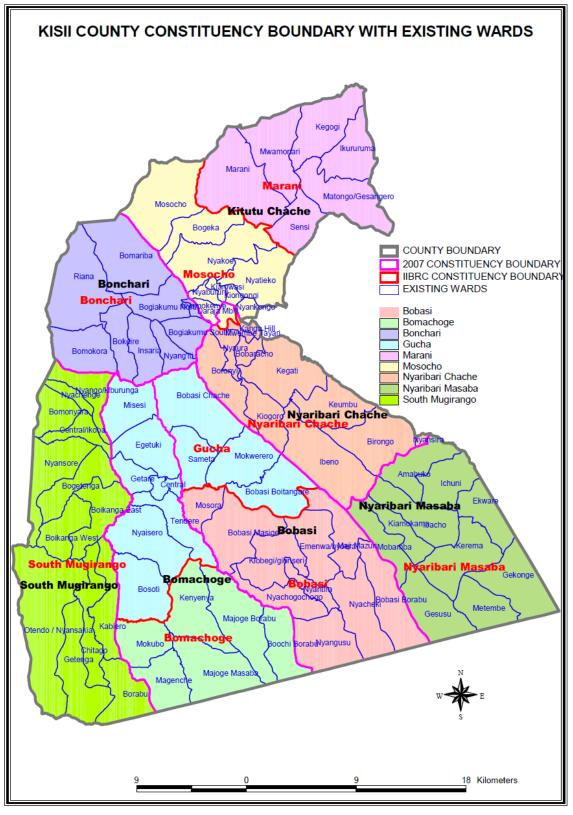
(i) Public Presentations and IIBRC Proposals on Constituency Boundaries

Public Views	IIBRC Proposals
 Proposals related to Bobasi Constituency It was proposed that Bobasi be split into two using tea processing zones to make demarcations as follows:- Sameta Constituency and Bobasi/Borabu Constituency or Sameta Constituency and Nyancheki Constituency; Sameta to be a Constituency (Bobasi Chache); Nyacheki & Nyamache Division to form another (Bobasi Borabu); Turwa sub-location and Nyabisia Sub-locations to be part of Mosora ward because of communication problem. Alteranatively: Output Description: And Nyabisia Sub-location problem. Sub-location problem. Sub-location problem. Note: Note: Description: Sub-location problem. Sub-location p	<i>Bobasi Consitituency</i> Emenwa-Nyoera Ward, Kiobegi- Gionseri Ward, Nyachogochogo Ward, Nyantira Ward, Nyacheki Ward, Maji Mazuri Ward, Mosora Ward, Bobasi Masige Ward, Nyangusu Ward and Bobasi Borabu Ward of Kisii County.
 Bobasi to be split into 2 1. Bassi Chache- Comprise of Itibo, Kenyerere and Orogare Division; 2. Basi Borabu Constituency- Comprised of Nyacheki, Bogetaorio, Suguta, Kiobegi Division 	
 2. Proposals related to Bomachoge Constituency. The Constituency comprise of two (2) districts namely:- Kenyenya District; and Ogembo District. The Constituency be divided into two Constituencies as follows:- 1. Bomachoge Borabu Constituency (Current Kenyenya District); and 2. Bomachoge Chache Constituency (Current Gucha District). Alternatively, divide Bomachoge into: 1. Kenyanya Constituency; and 2. Ogembo Constituency (Gucha Constituency). 	Bomachoge Constituency Mokubo Ward, Kenyenya Ward, Boochi Borabu Ward, Majoge Borabu Ward, Majoge Masaba Ward and Magenche Ward of Kisii County
 It is suggested also that the formation of the following Wards: Kerongoroni; Kimonge; Bokione Borabu and Kenyenya. There was suggestions to form the following wards for Kenyenya Town Council: Central Ward, Keberei Ward; Nyakoiba Ward; Omobera Ward; Enamba Ward and Nyabirongo Ward; and 	
3. It was further suggested that Bokiomonge and Bosoti	

Public Views	IIBRC Proposals
should have two wards each and Kenyenya society to be called Nyangweta Ward.	
<u>NOTE:</u> Above presentations led to the creation of Gucha Constituency that comprises of 7 wards from Bomachoge and 4 from Bobasi	<u>Gucha Constituency</u> Bosoti Ward, Nyaisero Ward, Misesi Ward, Egetuki Ward, Getare Ward, Central Ward, Tendere Ward, Sameta Ward, Bobasi Chache Ward, Mokwerero Ward and Bobasi Boitangare Ward of Kisii County.
 4. Proposals related to South Mugirango Constituencies The Constituency be divided into two using river Kuja as a boundary between:- South Mugirango Borabu; and South Mugirango Chache. 	South Mugirango Constituency Nyansore Ward, Bogetenga Ward, Boikanga West Ward, Boikanga East Ward, Getenga Ward, Chitago Ward, Borabu Ward, Nyachenge Ward, Central-Ikoba Ward, Nyango- Kiburunga Ward, Otendo-Nyansakia Ward, Kabiero Ward and Bomonyara Ward of Kisii County.
 4. Proposals related to Bonchari Constituency It was suggested that Bonchari remains as it is currently – no subdivisions. It was suggested that the wards for Suneka Town Council be as follows: Bonyanchaire, Bomwancha, Township ward (Suneka) and Suneka Town ward. Gusii Town Council should formed by Bomariba West ward, Bomokura North ward and Riara South ward. 	Bonchari Constituency Riana Ward, Bomokora Ward, Nyamokenye Ward,Nyang"iti Ward, Ensaria Ward, Bukeira Ward, Bomariba Ward, Bogiakumu North Ward and Bogiakumu South Ward of Kisii County.
 5. Proposals related to Nyaribari Masaba Constituency Two suggestions were given as follows:- Borabu be given first priority for a constituency and Kitutu Chache to be given a constituency; and ii. Nyaribari Masaba constituency should remain undivided with intact boundaries as it is now. 	<u>Nyaribari Masaba Constituency</u> Kiamokama Ward, Mobamba Ward, Ikorongo Ward, Metembe Ward, Gesusu Ward, Ichuni Ward, Amabuko Ward, Kerema Ward, Ekware Ward and Ibacho Ward of Kisii County.
 It was suggested that the Wards for Masimba County Council should include the existing wards (4) Geteri, Ikenye, Masimba township, Riamichoki and Riabitutu; Keroka Township should include Keroka township ward, 	
 County Council of Gusii should include Nyamasibi, Nyankononi, Masaba, Magonga and Nyasike. 	

Public Views	IIBRC Proposals
6. Proposals related to Nyaribari Chache Constituency	Nyaribari Chache Constituency
 It was suggestions as follows:- Nyaribari Chache remains intact with its boundaries; <i>Gusii County Council</i> should comprise of the 6 existing wards:- Nyamimiso; Nyosia; Nyanko; Nyamawa; Nyamesocho; Nyankororo; Taracha; Nyamarwe; Bomuagi; Matunwa; and Nyaguta; <i>Kisii Municipality</i> should include 5 existing wards namely:- Kiamabundu; Masongo; Nyanchwa; Kionganyo; Nyamage; Nyongusu; Nyataro; Masongo; Nyasacha; Central East; and Hospital ward. 	Kegati Ward, Kiogoro Ward, Birongo Ward, Ibeno Ward, Keumbu Ward, Kanga Hill Ward, Nyansira Ward, Bobaracho Ward, Nyaura Ward, Mwembe Tayari Ward and Boronyi Ward of Kisii County.
7. Proposals related to Kitutu Chache Constituency	Marani Constituency
 The following suggestions were presented:- Option 1. Split the constituency into three constituencies namely: North Kitutu Chache Constituency - comprising the upper part. South Kitutu Chache Constituency - comprising the Lower part. 	Kegogi Ward, Ikuruma Ward, Sensi Ward, Mwamonari Ward, Marani Ward and Matongo-Gesangero Ward of Kisii County.
3. Kisii Town (Getembe) Constituency	Mososcho Constituency
 Option 2. i. Kitutu Chache Constituency be divided into two i.e. <i>Marani Constituency</i> and <i>Mosocho Constituency</i>. ii. Marani Constituency to cover Marani district while Mosocho Constituency covering areas of Mosocho and Kisii Township in Kisii Central District. The Wards within Kisii Township should be Nyabururu, Kiamuasi, Nyakongo, Daraja Mbili and Kiongongi but additional ones such as Getembe, Mwamogesa, Nyambira and Geticha wards. Marani County Council should comprise of Mwamoriari, Mwagichana, Kegogi, Ikuma, Matongo/Gesangera and Sesi. They further requested for two more wards: Mwakibagendi and Gesangero wards It was suggested that Mosocho should comprise of Bogisero ward, Bogeka ward, Nyakoe ward, Nyanguru ward and Nyatieko ward. Further create Bogisero South and Bogisero North wards. 	Mosocho Ward, Bogeka Ward, Nyakoe Ward, Nyatieko Ward, Nyahkongo Ward, Kiamwasi Ward, Nyabururu Ward, Central Ward, Daraja Mbili Ward and Kiongongi Ward of Kisii County.

(ii) IIBRC Proposed Map for Kisii County



(iii) Emerging Issues

• Nyaribari Chache

The Community of interests were not considered. For instance a ward was curved out of Nyaribari Chache and taken to Borabu.

• Bobasi

The re- drawing of boundaries was not consultatively done. The transfer of wards from the neighboring Bobasi and Bamachoge constituencies to the new Gucha constituency was not consultative.

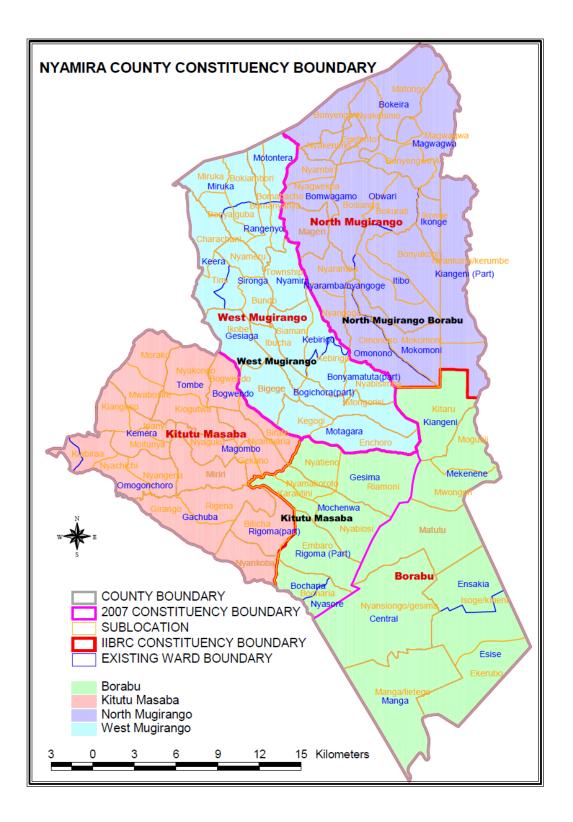
4.3.47 Nyamira County

(i) Public Presentations and IIBRC Proposals on Constituency Boundaries

Public Views	IIBRC Proposals
 Proposals related to Kitutu Masaba Constituency Kitutu Masaba comprises of <i>Manga</i> and <i>Masaba</i> Districts; Manga district has three divisions namely:- Magombo Division, Kemera Division and Manga Division; Masaba District has Gesima Division, Rioma Division and Gachuba Division; It was suggested that Kitutu Masaba be split into two as follows:- <i>Kitutu Masaba</i> Constituency <i>Central Kitutu</i> Constituency <i>Kitutu Masaba South</i> Constituency. <i>Kitutu Masaba South</i> Constituency. <i>Kitutu Masaba North</i> Constituency. <i>Kitutu Masaba North</i> Constituency. (1) There was a proposal that the existing 11 wards to the following:- Nyamakoroto, Riamoni, Esami, Rigena, Geni, Nyaganya, East Kitutu, Sirate, Nyaguku, Gekano, Nyakongo, Ritongo, Nyikuro, Kianguso, and Nyangina. 	Kitutu Masaba Constituency Magombo Ward, Gachuba Ward, Rigoma Ward, Getare Ward, Biticha sub-location in East Kitutu Ward, Nyankoba Ward, Tombe Ward, Omogonchoro Ward, Bugwendo Ward, Miriri Ward, Kemera Ward and North Manga Ward of Nyamira County.
 2. Proposals related to North Mugirango/Borabu Constituency (ii) Divide the Constituency into two as follows:- i. Borabu Constituency (Borabu district) ii. North Mugirango Constituency (iii) Recommended that the Constituency has 17 wards and should be increased to 30 due to population of the area. The following should be divided:-Omonono ward 2, Mekenene ward 2, Esakia ward 1, Central ward 2, Central ward 2, Nyanamba ward 2, Matutu ward 1, Mageri ward 2, Magwanga 3, Kiang'eni 2, Umwagamo 2, Itibo 3, Bokeira ward 3, Obwani 	<u>North Mugirango Constituency</u> Omonono Ward, Nyaramba-Nyangoge Ward, Mageri Ward, Magwagwa Ward, Itibo Ward, Bokeira Ward, Obwari Ward, Mokomoni Ward, Ikonge Ward, Bomwagamo Ward and Nyankono- Kerumbe sublocation in Kiangeni Ward of Nyamira County.

Public Views	IIBRC Proposals
2, Mokunguni 2 and Ikonge 2	Borabu Constituency Matutu Ward, Ensakia Ward, Gesima Ward, Embaro sub-location of East Kitutu Ward, Mochenwa Ward,Central Ward, Bocharia Ward, Nyasore Ward, Esise Ward, Manga Ward, Mekenene Ward and Kitaru sublocation in Kiangeni Ward of Nyamira County.
 3. Proposals related to West Mugirango (iv) The constituency has currently 12 wards and it is suggested that each ward be divided into two to form 24 new wards. 	West Mugirango ConstituencyRangenyo Ward, Kebirigo Ward, Sironga Ward, Nyamira Ward, Bigege Ward, Motagara Ward, Bogichora (Part) Ward, Keera Ward, Bonyamatuta (Part) Ward, Ikobe Ward, Miruka Ward and Motontera Ward of Nyamira County.

(ii) IIBRC Proposed Map for Nyamira County



(ii) Emerging Issues (Acording to the JLA Report)

a) Kitutu Masaba

It emerged that about 60,000 people were moved to Borabu constituency without consultation while some constituencies with less people were given more constituencies.

b) North Mugirango

Some wards were moved to the existing or new constituencies. The requested number of constituencies were not granted. The community of interest request for North Mugirango to be splitin two was not given.

Note: the wards used by IIBRC in delimitation of constituencies are the local government electoral units as per 2007.

CHAPTER FIVE

PROPOSALS ON DELIMTATIONS OF COUNTY ASSEMBLYWARDS

5.1 Introduction

The criteria for delimitation of wards is provided for in Article 89 (5) and (6) of the Constitution of Kenya, 2010). Article 89(6) provides that the number of inhabitants of a constituency or Ward may be greater or lesser than the population quota by a margin of not more than—

- (a) forty per cent for cities and sparsely populated areas; and
- (b) thirty per cent for the other areas.

Article 89(12) of the Constitution defines "population quota" by dividing the number of inhabitants of Kenya with the number of constituencies or wards, as applicable.

Article 89(3) of the Constitution of Kenya, 2010 provides that the IEBC shall review the number, names and boundaries of wards periodically. The Act requires that the Commission shoulr resolve all issues arising from the IIBRC review. Specifically, the Commission is given the following mandate as regards completion of the first review -

- (a) re-distribution of such wards or administrative units in the affected constituencies as may be appropriate;
- (b) subject to the Constitution, addressing issues of new constituencies falling outside the population quota as provided for by Article 89(6) of the Constitution but at the same time ensuring that such a process shall –
 - (i) take into account the provisions of Article 89(7)(b) of the Constitution that requires progressive efforts and not instant demographic equality of all towards attaining the population quota in each constituency and Ward for the purposes of the first review;
 - (ii) not be subject to new definitions of cities, urban areas and sparsely populated areas or to new population figures;
 - (iii) be subject to the use of enumerated national census figures and not projected figures.

Article 89 as read together with Article 179 emphasizes the principle of equitable representation under the devolved structure of government. The Commission has to determine the number of County Assembly Wards into the country shall be divided. In this respect, the Report of the Task Force on Devolved Government (TFDG) determined 1,450 as the optimal number of elective County Assembly Wards in the country¹. According to the Report of the Task Force on Devolved Government (TFDG), each of the 290 constituencies will have a minimum of 3 and a maximum of 5 wards. The number of wards was determined using the number of constituencies in each County with the primary consideration for equity in representation in the County. The TFDG in effect proposed to reduce Ward representatives from the current 3,465 including nominated councillors to about 2,000. The IEBC considers this national limit plausible as it enables a County to effectively fulfil its representation and oversight functions.

In computing the number of wards nationally, the IEBC has been guided by the constitutional provision that the number of inhabitants of a constituency or Ward may be greater or lesser than the population quota by a margin of not more than 40 per cent for cities and sparsely populated areas and 30 per cent for the other areas. For the constituency population quota, a figure of 133,138 was determined by the Constitution of Kenya (Total national population divided by the total number of constituencies). The population quota for the Ward which is 26,628 has been arrived at by dividing the total national population by the total proposed number of wards. The population quota for the Ward obtained using the formula below is consistent with the population quota for the constituency as provided for under the Section 27(1)(b) of the Sixth Schedule of the Constitution of Kenya.

National Population as at 2009 Census =38,610,097 = 26,628 Total Number of Wards 1,450

The IEBC obtained the number of wards applicable to each constituency by computing the proportion of the population of the constituency in relation to the total population of the County and multiplying by the number of wards which the County is entitled to. The computation is based on a formula which serves to maintain equality between wards and the number of electors. <u>Total Population of Constituency</u> x Number of wards allocated each County

¹ Final Report of the Taskforce on Devolved Government, Volume I

Total Population of each County

Applying the above formula ensures that even the smallest County has the required members of the County Assembly to perform its function. This approach takes cognisance of the inherent inequities in the populations of various counties and the imbalances in each constituency. This is because counties were created by the Constitution without regard to their populations. The approach therefore achieves equity of representation within the County and is therefore preferred by the IEBC. The table below presents the proposed determination of wards by IEBC based on the above approach and deviation from the quota.

This methodology results into an additional two County Assembly Wards due to mathematical fractions. The Commission proposes to alloacate the extra County Assembly Wards on the principle of highest population quota as per the County Assembly Wards.

IEBC PROPOSALS ON COUNTY ASSEMBLY WARDS FOR EACH COUNTY

All maps, names and limits are provisional and subject to extensive public consultations.

County	Constituency	Constituency No.	Population Census (2009)	County Assembly Ward No.	County Assembly Ward Name	Description	Approx. Population(2009 Census)	County Assembly Ward Population Quota
Mombasa	Changamwe	1	132,692					
				0001	Portreitz	Part of Chaani Sublocation of Mombasa County.	31700	26,628
				0002	Kipevu	Part of Chaani Sublocation of Mombasa County.	29100	26,628
				0003	Airport	Part of Portreitz Sublocation of Mombasa County.	31741	26,628
				0004	Changamwe	Changamwe Sublocation of Mombasa County.	11013	26,628
				0005	Chaani	Part of Chaani sublocation of Mombasa County.	29138	26,628
	Jomvu	2	117,487					
				0006	Jomvu Kuu	Jomvu Kuu Sublocation of Mombasa County.	38776	26,628
				0007	Miritini	Miritini Sublocation of Mombasa County.	25,934	26,628
				0008	Mikindani	Composed of Kwashee and Birikani Sublocations of Mombasa County.	52,777	26,628
	Kisauni	3	180,915					
				0009	Mjambere	Part of Magogoni Sublocation of Mombasa County	27572	26,628
				0010	Junda Ward	Junda Sublocation of Mombasa County.	39432	

County	Constituency	Constituency No.	Population Census (2009)	County Assembly Ward No.	County Assembly Ward Name	Description	Approx. Population(2009 Census)	County Assembly Ward Population Quota
								26,628
				0011	Bamburi	Bamburi Sublocation.	24918	26,628
				0012	Mwakirunge	Mwakirunge and Maunguja Sublocations of Mombasa County.	8929	26,628
				0013	Bombolulu	Part of Magogoni Sublocation Of Mombasa County.	27572	26,628
				0014	Mtopanga	Part of Magogoni Sublocation of Mombasa County.	27,572	26,628
	Nyali	4	199 21 0					
				0015	Shanzu Ward	Shanzu and Mwembelegeza Sublocations of Mombasa County.	28803	26,628
				0016	Frere Town Ward	Part of Kisauni Sublocation of Mombasa County.	39905	26,628
				0017	Maweni Ward	Maweni Sublocation	42187	26,628
				0018	Nyali/Mkomani	Part of Kongowea Sublocation of Mombasa County.	31996	26,628
				0019	Kongowea	Part of Kongowea Sublocation of Mombasa County.	31996	26,628
				0020	Kisauni Ward	Part of Kisauni Sublocation of Mombasa County.	39,905	26,628
	Likoni	5	166 008					
				0021	Mtongwe Ward	Mtongwe Sublocation of Mombasa County.	28,168	26,628

County	Constituency	Constituency No.	Population Census (2009)	County Assembly Ward No.	County Assembly Ward Name	Description	Approx. Population(2009 Census)	County Assembly Ward Population Quota
				0022	Shika Adabu Ward	Vijiweni and Vyemani Sublocation of Mombasa County.	26,036	26,628
				0023	Bofu Ward	Bofu Sublocation of Mombasa County	29,154	26,628
				0024	Likoni Ward	Likoni Sublocation of Mombasa County.	21,639	26,628
				0025	Timbwani Ward	Timbawani Sublocation of Mombasa County.	61,011	26,628
	Mvita	6	158 000					
				0026	Mji wa Kale/Makadara Ward	Mji wa kale, Makadara, Kizingo Sublocations of Mombasa County.	25875	26,628
				0027	Tudor	Tudor Estate and Tudor Four Sublocations of Mombasa County.	32100	26,628
				0028	Tononoka	Bondeni and Tononoka Sublocations of Mombasa County.	27513	26,628
				0029	Shimanzi- Ganjoni	Ganjoni and Railways Sublocations of Mombasa County.	18806	26,628
				0030	Majengo Ward	Majengo, and Mwembe Tayari Sublocation of Mombasa County.	38,834	26,628
Kwale	Msambweni	7	196 25 0					
				0031	Gombato Bongwe Ward	Gombato and Bongwe Sublocations of Kwale County.	34,846	26,628
				0032	Ukunda ward	Ukunda Sublocation of Kwale County.	38,629	26,628

County	Constituency	Constituency No.	Population Census (2009)	County Assembly Ward No.	County Assembly Ward Name	Description	Approx. Population(2009 Census)	County Assembly Ward Population Quota
				0033	Msambweni ward	Gazi, Kinondo, Milalani, and Vingujini Sublocations of Kwale County.	40,251	26,628
				0034	Mivumoni Ward	Mivumoni,and Bumbani Sublocations of Kwale County.	30,127	26,628
				0035	Pongwe Kidimu/Kigwed e Ward	Majoreni, Mzizima, Shimoni, Wasini/Mkwiro, Funzi, Kingwede and Shirazi Sublocations of Kwale County.	32,284	26,628
	Lunga Lunga (New)	8	92 173					
				0036	Dzombo Ward	Malamba Sublocation of Kwale County.	41,509	26,628
				0037	Kasemeni/Sega / Kilimangodo Ward	Kasemeni , Kilimangodo and mwena sublocations of Kwale County.	34,628	26,628
				0038	Vanga ward	Jego, Kiwegu, Sega and Vanga Sublocations of Kwale County.	36,119	26,628
				0039	Kwale Ward	Golini, Kundutsi and mbuguni Sublocations of Kwale County.	28,196	26,628
	Matuga	9	151 978					
				0040	Waa Ward	Matuga, Kitivo, Kiteje, Ng'ombeni and Pungu Sublocations of Kwale County.	28,949	26,628
				0041	Tiwi/Mazumalu me Ward	Mazumalume, Simkumbe, Mkoyo,and Kombani Sublocations of Kwale County.	29,632	26,628

County	Constituency	Constituency No.	Population Census (2009)	County Assembly Ward No.	County Assembly Ward Name	Description	Approx. Population(2009 Census)	County Assembly Ward Population Quota
				0042	Kubo South/Mangawa ni	Tiribe, Manyatta, Makobe, Kipambani, Mwaluvanga, Shimba Hills, majimbo, Boyani, Msulwa, Lukore and Mangawani of Kwale County.	31,244	26,628
				0043	Mwalupamba- Mkongani Ward	Mtsamviani, Mkomba, Kizibe,and Mlafyeni Sublocations of Kwale County.	29,540	26,628
	Kinango	10	209 560					
				0044	Ndavaya ward	Ndavaya, Mwandimu, Gulanze, Kifyonzo, sublocations of Kwale County	29,816	26,628
				0045	Puma	azola, Busa and Vigurungani sublocations of Kwale County	19,860	26,628
				0046	Kinango Ward	Kinango, Dumbule, Kibandaongo and Gandini Sublocations of Kwale County.	32,571	26,628
				0047	Mackinon Road Ward	Vinyunduni, Makamini, Kilibasi, Dupharo and Macknon Road Sublocations of Kwale County.	31,128	26,628
				0048	Chengoni/Samb uru Ward	Chengoni, Maji ya Chumvi, Silaloni, Kinagoni and Matope Sublocations of Kwale County.	23887	26,628
				0049	Mwavumbo Ward	Matumbi, Mwatate, Kalalani, and Mwabila Sublocations of Kwale County.	31902	26,628
				0050	Kasemeni Ward	Mnyenzeni, Mwamdudu, Chigato, mazeras, Mabesheni, Mtaa, Bofu Sublocations of Kwale County.	33,642	26,628
Kilifi	Kilifi North (New)	11	110 236					
				0051	Tezo ward	Ngerenya, Zowerani and Mtondia/Majaoni and Chumani Sublocations of Kilifi County.	34,612	26,628

County	Constituency	Constituency No.	Population Census (2009)	County Assembly Ward No.	County Assembly Ward Name	Description	Approx. Population(2009 Census)	County Assembly Ward Population Quota
				0052	Hospital/Sokon i	Hospital and Sokoni Sublocations of Kilifi County.	35027	26,628
				0053	Kibarani	Ezamoyo, Konjora and Kibarani Sublocations of Kilifi County.	24492	26,628
				0054	Matsangoni	Matsangoni, Roka, Mkongani and Uyombo Sublocations of Kilifi County.	34496	26,628
	Kilifi South	12						
				0055	Junju	Kuruwitu/Kapera/Chodari, Vipingo/Mikoani/Gongoni, Bomani/Junju/Mtomkuu Sublocations of Kilifi County.	31752	26,628
				0056	Mwarakaya	Mwarakaya, Kizingo, Ziani and Mwembekati , Sublocations of Kilifi County.	29,541	26,628
				0057	Mnarani	Mnarani, Takaungu, Mkomani/Mkwajuni, Mavueni/Majajani, and Kiriba Wangwani Sublocations of Kilifi County.	24825	26,628
				0058	Shimo la Tewa	Shimo la Tewa Sublocation of Kilifi County.	50846	26,628
				0059	Chasimba	Chasimba, Mwakambi, Kitsoeni Pingilikani and Ngomeni Sublocations of Kilifi County.	25,519	26,628
				0060	Mtepeni	Kijipwa, Kidutani/Mawamba and Kanamai Sublocations of Kilifi County	34,643	26,628
	Kaloleni	13	119 111					
				0061	Mariakani Ward	Mitangani/Mariakani , Kawala and Kanzonzo Sublocation of Kilifi County.	43,199	26,628
				0062	Kayafungo Ward	Mbala mweni, Kinagoni, Miyani, Tsangatsini, Mrimani, and Mnyenzeni Sublocations of Kilifi County.	32,554	26,628

County	Constituency	Constituency No.	Population Census (2009)	County Assembly Ward No.	County Assembly Ward Name	Description	Approx. Population(2009 Census)	County Assembly Ward Population Quota
				0063	Kaloleni Ward	Birini mwamleka, Vishakani/Kaloleni, Kinani, Makomboani, Mikiriani, Chalani/Mihingoni and, sublocations of Kilifi County.	39,589	26,628
				0064	Mwanamwinga	Viragoni, Kithengwani/Maziachenda and Kibwabwani Sublocations of Kilifi County.	29866	26,628
	Rabai (New)	14	119 683					
				0065	Mwawesa Ward	Bwagamoyo, Mwamtsunga, Mikahani, Buni Kisimani, Mwele Kisurutini, Sublocations of Kilifi County.	32914	26,628
				0066	Ruruma Ward	Jimba, Mleji and Miyuni Sublocations of Kilifi County.	22945	26,628
				0067	Jibana Ward	Chilulu, Tsagwa, Kwale, Nyalani	33,748	26,628
						Pangani/maereni, Chauringo, Kikomani Mbwaka Sublocations.		26,628
				0068	Mazeras Ward	Mugumo/Patsa/Mazeras, Kaliang'ombe/Jimba sublocations of Kilifi County.	25251	26,628
	Ganze	15	132 688					
				0069	Dungicha	Ganze, Rare, Nyari, Petanguo, Mweza Migodomani, Mirihini, Mwambani, Ndigiria/ Mapotea, Magogoni, and Dungicha Sublocations of Kilifi County.	31333	26,628
				0070	Bamba	Paziani, Mwakala, Mtsara wa Tsatsu, Mitangani, Mikamini, Mitsemerini, Kidemu, Mnagoni, Dangarani, Gede, Goshi, Migujini and Midoina Sublocations of Kilifi County.	37830	26,628

County	Constituency	Constituency No.	Population Census (2009)	County Assembly Ward No.	County Assembly Ward Name	Description	Approx. Population(2009 Census)	County Assembly Ward Population Quota
				0071	Jaribuni	Jaribuni, Mwapula, Marere, Chivara, Vinagoni, Magogoni/ Matolani, Mdangarani, Vyambani, Ngamani , Palakumi, and Mariani/Vitsapuni Sublocations of Kilifi County.	24958	26,628
				0072	Vitengeni	Mitedzini, Mrima wa Ndege, Dulukiza, Milore, Vitengeni, Madamani, Mwahera, Ndugumunani, Kaembeni, Dzikunze, Mwangea, Bale, Kahingoni, Dida, and Ndigiria/ Mapotea Sublocations of Kilifi County.	38567	26,628
	Malindi	16	249 355					26,628
				0073	Langobaya	Langobaya, Makobeni, Malanga, Mkondoni , Makongeni, Matolani , Kisiki Cha Wagiriama Sublocations of Kilifi County.	23090	26,628
				0074	Madunguni	Kakoneni/ Marikano, Jilore/ Ziani, Girimacha, Madunguni, Kakuyuni, Paziani, Mongotini, Bura/ Magongoloni and Malimo Sublocations of Kilifi County.	27113	26,628
				0075	Ganda	Ganda, Msabaha, Mere, Kijiwetanga Sublocations of Kilifi County.	32562	26,628
				0076	Sabaki	Sabaki Sublocation of Kilifi County.	16,317	
				0077	Malindi Town	Comporises Central Sublocation of Kilifi County.	19,186	26,628
				0078	Gede Ward	Mbaraka Chembe, Chembe Kibabamche, Mkenge, Mijomboni Sublocations of Kilifi County.	19,502	26,628
				0079	Shella Ward	Shella Sublocation of Kilifi County	43,434	26,628
				0080	Barani	Barani Sublocation of Kilifi County	32068	

County	Constituency	Constituency No.	Population Census (2009)	County Assembly Ward No.	County Assembly Ward Name	Description	Approx. Population(2009 Census)	County Assembly Ward Population Quota
								26,628
				0081	Watamu	Mida, Dabaso, Watamu, and Jimba Sublocations of Kilifi County	16501	26,628
	Magarini	17	151 159					,
				0082	Marafa Ward	Bore, Madina, Mambasa, Bate, Kaya, Adu, Kadzandani and Bura Sublocations of Tana River County.	27,391	26,628
				0083	Magarini Ward	Marikebuni, Bomani, Pumwani, and Mambrui Sublocations of Kilifi County.	23,261	26,628
				0084	Gongoni Ward	Shomela, Fundissa, Ngomeni, and Gongoni Sublocations of Kilifi County	34,597	26,628
				0085	Marereni Ward	Marereni, Kamale and Ramada Sublocations of Kilifi County.	28460	26,628
				0086	Garashi Ward	Singwaya, Mikuyuni, Masindeni, Dakacha, Gandini, Baricho sublocations of Kilifi County.	19017	26,628
Tana River	Garsen	18	96 664					
				0087	Kipini East Ward	Kipini, Kau, Matengeni, Mpeketoni, and Ozi Sublocation of of Tana River County.	19,577	26,628
				0088	Garsen South Ward	Ngao, Tarasaa, Oda, Ongonyo, Kipao, Golbanti, Sublocations of Tana River County.	15,742	26,628
				0089	Kipini West Ward	Odole, Kikomo, Chamwanamuma, Semi karo, Kurawa, and Handaruku Sublocations of Tana River County.	17,999	26,628
				0090	Garsen Central Ward	Dumi, Danisa, Galili, Isowe, and Dalu Sublocations of Tana River County.	15,129	26,628
				0091	Garsen West	Garsen, Chira, Wema, Assa, Kone and Onjira Sublocations of	15,454	

County	Constituency	Constituency No.	Population Census (2009)	County Assembly Ward No.	County Assembly Ward Name	Description	Approx. Population(2009 Census)	County Assembly Ward Population Quota
					Ward	Tana River County.		26,628
				0092	Salama Mwina Ward	Baomo, Benderani, Mikameni, Sera and Mnazini Sublocations of Tana River County.	12,760	26,628
	Galole	19	60 866					
				0093	Kinakomba Ward	Maroni, Hara, Wenje, Majengo, Masalani, Bububu, Mkomani, Mazuni, Garufu and Hororesa Sublocations of Tana River County.	12,324	26,628
				0094	Mikindani Ward	Kalkacha, Lenda, Mikinduni, Bondeni, and Handampia sublocations of Tana River County.	9,568	26,628
				0095	Chewani Ward	Rhoka, Masabubu, Bubu, Ghorei, Laini, Bohoni, Kiarikungu, Chewani, Matanya, Hola, Hola Mission, and Kibuyu Sublocations of Tana River County.	18,756	26,628
	Bura	20	82 545					
				0096	Chwele	Biskidera, Metisil, Chwele, and Wedesa Sublocations of Tana River County.	17,565	26,628
				0097	Hirimani ward	Hirimani, Walesorhea, Dukanoti and Nanighi Sublocations of Tana River County.	14,221	26,628
				0098	Bangale ward	Sombo, Maramtu, Ziwani, Sala, bangale and Boka sublocations of Tana River County.	15,699	26,628
				0099	Mbalambala ward	Kamanguru, Odowani, Pamba, Asako, Buwa and Kurati Sublocations of Tana River County.	16,736	26,628
				0100	Madogo Ward	Konoramadha, Madogo and Mororo Sublocations of Tana River County.	18,324	26,628
Lamu	Lamu East	21	18 841					

County	Constituency	Constituency No.	Population Census (2009)	County Assembly Ward No.	County Assembly Ward Name	Description	Approx. Population(2009 Census)	County Assembly Ward Population Quota
				0101	Faza Ward Ward	Dau, Kwatini, Kwatongani, Tchundwa, Myabogi, Siyu, Pate, and shanga Sublocations of Lamu County.	11224	26,628
				0102	Kiunga Ward	Rubu/Mwabore, Mkokoni, Mararani, Mangai, Milimani, Kizingitini, Sublocations of Lamu County.	7,072	26,628
	Lamu West	22	82 698					
				0103	Shella Ward	Shella and Manda Sublocations of Lamu County.	3,274	26,628
				0104	Mkomani Ward	Mkomani, Langoni, Matondoni and Kipungani Sublocations of Lamu County.	19,092	26,628
				0105	Hindi Ward	Hindi, Bargoni, Mokowe, Kilimani Sublocations of Lamu County.	10,700	26,628
				0106	Mkunubi Ward	Mkunubi, Mapenya, Uziwa and Ndambwe Sublocations of Lamu County.	11,724	26,628
				0107	Hongwe ward	Hongwe and Bomani Sublocations of Lamu County.	9,097	26,628
				0108	Witu Ward	Pandanguo, Chalamula, Moa and Witu Sublocations of Lamu County.	13,105	26,628
				0109	Central ward	Kiongwe, and Central Sublocations of Lamu County.	9,475	26,628
				0110	Bahari ward	Bahari, and Tewe ublocations of Lamu County.	6,231	26,628
Taita Taveta	Taveta	23	67,665					

County	Constituency	Constituency No.	Population Census (2009)	County Assembly Ward No.	County Assembly Ward Name	Description	Approx. Population(2009 Census)	County Assembly Ward Population Quota
				0111	Chala Ward	Lumi, Mahandakini, Njukini, Chumvini and Chala Sublocations of Taita taveta County.	18,065	26,628
				0112	Kitobo Ward	Ndilindau, Msengoni, Lesesia, Mrambani, NaKruto, Mahoo, Kitobo and Malukiloriti Sublocations of Taita Taveta County.	15,257	26,628
				0113	Mjini Ward	Mjini Sublocation of Taita Taveta County.	8,982	26,628
				0114	Mboghoni Ward	Eldoro, Njoro, Mboghoni and Kimongo Sublocations of Taita Taveta County.	17,044	26,628
				0115	Mata Ward	Kimala and Mata Sublocations of Taita Taveta County.	8,157	26,628
	Wundanyi	24	56,021					
				0116	Wundanyi Ward	Wundanyi, Shigaro, Sungululu, Mteni, sublocations of Taita Taveta County.	14,439	26,628
				0117	Werugha	Saghasa, Mmarumange, Mgambonyi, Mwamunge and Mlondo Sublocations of Taita Taveta County.	12,485	26,628
				0118	Mbale	Paranga, Nyanche, Mbechi, choke, Mbale, and Mbogho of Taita Taveta County.	6,942	26,628
				0119	Mwanda	Kishushe, Njawuli, Kishamba, Kishamba Mwanda, Mwaroko, Mgange Nyika, Lushangoni, Mgange Danida Sublocations of Taita Taveta County.	16,939	26,628
	Mwatate	25	71,513	0120	Ronge Ward	Ronge Nyika, Kigombo/Mrumbenyi, Msau Raghai, Kishau/Kiweto, Debonyi/Baghau, Kironge/Mwakaleti Sublocations of Taita Taveta County.	12,263	26,628

County	Constituency	Constituency No.	Population Census (2009)	County Assembly Ward No.	County Assembly Ward Name	Description	Approx. Population(2009 Census)	County Assembly Ward Population Quota
				0121	Mwatate Ward	Mwatate, Mwachobo, Sembe Sublocations of Taita Taveta County.	14,505	26,628
				0122	Mwaktau Ward	Mwaktau, Godoma, Nyolo, Mwashuna, Ilole, Mnamu, Murugwa, Shaghaigu, Mlughi/Mwashuma Sublocations of Taita Taveta County.	16,885	26,628
				0123	Mwachabo ward	Mwachabo, Wumaru/Sechu, Mruru/Maganga Sublocations of Taita Taveta County.	12,263	26,628
				0124	Chawia Ward	Kishamba, Kaya Ilole, Mwachawaza, Wusi, Chawia, Kidaya/Ngerenyi Sublocations of Taita Taveta County.	17,042	26,628
	Voi	26	89,458					
				0125	Mwangea ward	Mwangea, Mraru, Tausa Sublocations of Taita Taveta County.	25,991	26,628
				0126	Sagala Ward	Talio, Teri, and Ndara/sagala Sublocations of Taita Taveta County.	10,816	26,628
				0127	Kaloleni	Kaloleni Sublocation of Taita Taveta County.	20,418	26,628
				0128	Marungu Ward	Maungu, Kishamba Sublocations of Taita Taveta County.	11,976	26,628
				0129	Kasigau Ward	Rukanga, Makwasenyi, and Buguta Sublocations of Taita Taveta County.	13,686	26,628
				0130	Ngolia Ward	Ghazi, Ndome and Wongonyi Sublocations of Taita Taveta County.	7,875	26,628
Garissa	Dujis	027	108,440					

County	Constituency	Constituency No.	Population Census (2009)	County Assembly Ward No.	County Assembly Ward Name	Description	Approx. Population(2009 Census)	County Assembly Ward Population Quota
				0131	Sankuri	Balicha, Shibirr, Sankuri, Raya, Athieleyley and Medina Sublocations of Garissa County	27,021	26,628
				0132	Waberi	Waberi Sublocation of Garissa County	20,617	26,628
				0133	Galbet	Galbet Sublocation of Garissa County	26,942	26,628
				0134	Township	Township sublocation of Garissa County	22,349	26,628
				0135	Iftin	Iftin, Boralgy and Korakora sublocations of Garissa County	30,743	26,628
	Lagdera	028	116,128					
				0136	Modogashe	Modogashe sublocation of Garissa County	21,779	26,628
				0137	Benane	Benane, Tokojo, Maalamin Sublocations of Garissa County	24,643	26,628
				0138	Goreale	Goreale sublocation of Garissa County	10,232	26,628
				0139	Ilan	Dihle and Ilan Sublocations of Garissa County	15,183	26,628
				0140	Sabena	Garufa and Charon Sublocations of Garissa County.	11,021	26,628
				0141	Shanta-Abaq	Comprise Afwein and Baraki Sublocations of Garissa County.	9,778	26,628
	Balambala (New)	029	81,622					

County	Constituency	Constituency No.	Population Census (2009)	County Assembly Ward No.	County Assembly Ward Name	Description	Approx. Population(2009 Census)	County Assembly Ward Population Quota
				0142	Balambala	Ohia, Dujis, Ashahadin and Shidle Sub locations of Garissa County.	13,294	26,628
				0143	Danyere	Mudey, Sikley, Danyere, Urgad Sub locations of Garissa County.	16,430	26,628
				0144	Rahole	Dogob, Libahalow, Kone, and Jarajara sub locations of Garissa County	15,746	26,628
				0145	Saka	Balabala, Kasha, Deley, and Saka Sub locations of Garissa County	16,920	26,628
	Dadaab (New)	030	137,995					
				0146	Faf-Kalala	Dertu, Alango Arba Sub locations of Garissa County	27,447	26,628
				0147	Dadaab	Dadaab sublocation of Garissa County	60,390	26,628
				0148	Labisgale	Labisgale Sub Location of Garissa County	43,741	26,628
				0149	Dagahaley	Dagahaley Sub Location of Garissa County	2,826	26,628
				0150	Damajale	Kokar and Damajale Sub location of Garissa County	6,643	26,628
				0151	Liboi	Kulan, Liboi and Hara hara Sublocation of Garissa County	11,440	26,628
	Fafi	031	95,212					
				0152	Arawale	Kamuthe, Nanighi, Bura, Masabubu and Garasweno Sublocations of Garissa County	12,645	26,628

County	Constituency	Constituency No.	Population Census (2009)	County Assembly Ward No.	County Assembly Ward Name	Description	Approx. Population(2009 Census)	County Assembly Ward Population Quota
				0153	Dekaharia	Galmagalla, Gubis and Bulagolol Sub Locations of Garissa County	9,522	26,628
				0154	Jarajila	Jarajila sub location of Garissa County	2,309	26,628
				0155	Ramagudda	Fafi and Yubis, Hagar Dera Sub locations of Garissa County	5,108	26,628
				0156	Welmerer	Welmerer Sub location of Garissa County.	65,628	26,628
	Ijara	032	92,663					
				0157	Hulugho East	Hadi, Hulugho, Garabe, Elkambere Sublocations of Garissa County	18,218	26,628
				0158	Hulugho West	Koranhindi, Sangailu, Handaro, Gediluuni, Mata Arba, Wakalb Hare sublocations of Garissa County	24,886	26,628
				0159	Ijara	Warsame, Rugha, Ijara, Gerille, Sangole, Dololo, BulaGoolol, Bodhai, Bulawacha, Jalish Sub locations of Garissa County	16,055	26,628
				0160	Masalani	Gababa, Masalani, Muhumed Dahir, Qarmadha, Hara, Korisa, Kotile, Bulawarade Sub locations of Garissa County	32,375	26,628
Wajir	Wajir North	033	135,505					
				0161	Gurar	Gurar and Sake Gamada Sublocations of Wajir County.	20,434	26,628
				0162	Bute	Bute and Ogarji Sublocations of Wajir County.	26,737	26,628
				0163	Korondile	Korondile, Dugo and Godoma Sublocations of Wajir County.	25,847	26,628

County	Constituency	Constituency No.	Population Census (2009)	County Assembly Ward No.	County Assembly Ward Name	Description	Approx. Population(2009 Census)	County Assembly Ward Population Quota
				0164	Buna	Buna, Lensayu, Lakole North, Ingirir and MalkaGufu Sublocations of Wajir County	23,830	26,628
				0165	Ajawa	Ajawa, kurrow and Batalu Sublocations of Wajir County.	16,447	26,628
				0166	Danaba	Danaba and Quadama Sublocations of Wajir County.	22,220	26,628
	Wajir East	034	104,026					
				0167	Wagberi	Wagber/H.Z Dam sub location of Wajir county	23,381	26,628
				0168	Township	Township, Bulla Hodhan, Ali Moaw sub locations of Wajir county	20,646	26,628
				0169	Barwako	Got Ade, Makoror and Barwago sub locations of Wajir county	30,070	26,628
				0170	Khorof	Harar-Khorof Harar/Dawyare, Konto/Abakfin, Riba Balbala and Wajir Bor sub locations of Wajir county	29,772	26,628
	Tarbaj (New)	035	120,392					
				0171	Elben	Bumayo, Mansa, Ogorale, Elben sub-locations of Wajir county	27,014	26,628
				0172	Sarman	Sarman , Duntow, Dambas sub -locations of Wajir county	26,064	26,628
				0173	Tarbaj	Tarbaj, Lafaley/Johar and Dashega sub-locations of Wajir county	28,819	26,628
				0174	Wargadud	El-Kotulo, Kotulo, Hungai and Wargadud Sub-locations of Wajir	29,949	26,628

County	Constituency	Constituency No.	Population Census (2009)	County Assembly Ward No.	County Assembly Ward Name	Description	Approx. Population(2009 Census)	County Assembly Ward Population Quota
	Wajir West	036	90,541					
				0175	Arbajahan	Arbajahan, Boji Heri and Garse Quftu Sublocations of Wajir County.	20,927	26,628
				0176	Athibohol	Athibohol, Hadado North, Lolkuta North and Lagboghol North sub-locations of Wajir county	19,264	26,628
				0177	Ademasajida	Hadado South, Lolkuta South and Adamsajide sub –locations of WaJIR county	26,216	26,628
				0178	Ganyure	Barmishe, Ganyure and Kukale Sub locations of Wajir	12,119	26,628
				0179	Wagalla	El Nur, Griftu, Wagalla and Tula Tula sub-locations of Wajir County.	32,705	26,628
	Eldas (New)	037	81,407					
				0180	Gurar	Gurar and Sake Gamada Sublocations of Wajir County.	20,434	26,628
				0181	Bute	Bute and Ogarji Sublocations of Wajir County.	26,737	26,628
				0182	Korondile	Korondile, Dugo and Godoma Sublocations of Wajir County.	25,847	26,628
				0183	Buna	Buna, Lensayu, Lakole North, Ingirir and MalkaGufu Sublocations of Wajir County	23,830	26,628
				0184	Danaba	Ajawa, Kurrow, Batalu, Danaba and Quadama Sublocations of Wajir County.	38,667	26,628
	Wajir South	038	130,070					

County	Constituency	Constituency No.	Population Census (2009)	County Assembly Ward No.	County Assembly Ward Name	Description	Approx. Population(2009 Census)	County Assembly Ward Population Quota
				0185	Benane	Benane, Sala, Serif, Shimbir Bul, Dagahaley, Sabule and Finni Sublocations of Wajir County.	23,609	26,628
				0186	Burder	Burder and Gullet Dere Sublocations of Wajir County.	7,048	26,628
				0187	Dadaja Bulla	Salalma, Hambalash, Diif and Dadaja Bulla Sublocations of Wajir County.	22,257	26,628
				0188	Kibilai	Kiwanja Ndege, Habaswein, Dilmanyale, Dulgub, Abakore and Meri Sublocations of Wajir County.	23,935	26,628
				0189	Kulaaley	Kulaaley, Ibrahim Ure, Handaki and Gherille Sublocations of Wajir County.	18,708	26,628
				0190	Tesore	Tesore, Leheley, Eyrib, Macheza and Lagboghol South Sublocattions of Wajir County.	22,631	26,628
Mandera	Mandera West	039	141,633					
				0191	Tabaka South	Comprise of Wangai Daham and Duduble SubLocations	26,601	26,628
				0192	Takaba	Comprise of Didkuro and Kubdishan Sub-Locations	25,373	26,628
				0193	Tabaka North	Comprise of Lag Sure and Takaba SubLocations	38,962	26,628
				0194	Dandu	Comprise of Dandu and El Danaba	32,675	26,628
				0195	Gither	Kubi Halo, Iresteno, Sake and Gither Sub-locations	27,700	26,628

County	Constituency	Constituency No.	Population Census (2009)	County Assembly Ward No.	County Assembly Ward Name	Description	Approx. Population(2009 Census)	County Assembly Ward Population Quota
	Banissa (New)	040	178,142					
				0196	Banissa	Banissa and Guba Sub-locations	38,876	26,628
				0197	Darkhale	Goljo, Derkale Sub-Locations	32,078	26,628
				0198	Eyemole	Kiliwehiri, Eyemole and Lulis Sub-Locations	50,380	26,628
				0199	Malkamari	Malkamari, Hullow, Malka-ruqa and Choroko Sub-locations	36,740	26,628
	Mandera North (New)	041	185,468					
				0200	Ashabito	Quramdhow, Sukela Tifna, As-habito, Ogarwein Sub-locations	26,077	26,628
				0201	Guticha	Comprise of Shir-Shir, Guticha, Olla and Sarman sub-locations	33,658	26,628
				0202	Girissa	Kajaja, Marothile, Jabi-bar and Girissa Sub-locations	25,894	26,628
				0203	Rhamu	Yabicho, Rhamu and Shantoley Sublocations	36,555	26,628
				0204	Rhamu Dimtu	Mado, Kalicha, Rhamu Dimtu and Garsey Sub-Locations	30,119	26,628
	Mandera South	042	231,836					

County	Constituency	Constituency No.	Population Census (2009)	County Assembly Ward No.	County Assembly Ward Name	Description	Approx. Population(2009 Census)	County Assembly Ward Population Quota
	(New)							
				0205	Kutulo	El Ramu, Kutulo, Lehele, Garsesala, Dabacity, Bojigarse and Kutayu Sub-locations	29,830	26,628
				0206	Elwak South	Bore Hole Eleven and Elwak South Sub-locations	30,515	26,628
				0207	Elwak North	Wante, Bulla Afya and Elwak Town Sub-locations	26,600	26,628
				0208	Wargadud	Elele, Wargadud East, Wargadud Town and Dasheng Wante Sub- locations	29,195	26,628
				0209	Shimbir Fatuma	Fincharo, Burmayo North, Bumayo South and Shimbir Fatuma Sub-locations	36,727	26,628
	Mandera East	043	138,728					
				0210	Arabia	Oda/bamboo, Farey/Duhum Durwuay and Saro Hindi/Harare Arabia and Omar Jillow Sub-locations	67,717	26,628
				0211	Libehia	Libehia/Kuradeer, Gumbisu and Hareri Sub-locations	31,934	26,628
				0212	Khalalio	Aresa, Gududiye, Kalaliyo, Gingo, Bella, Karo, Garba Qoley, Bokolo/barwako, Harire Hosley/bida/Kamor Elle, Bur Abor/Sharif and Bula Haji/figho Sub-locations	15,828	26,628
				0213	Shafshafey	Neboi, Shaf Shafey and Bulla Nguvu/Bulla Jamhuria/Bulla Power Sub-Locations	37,862	26,628
				0214	Township	Bulla Mpya, Kamor, Township and Border Point One Sub- locations	31,002	26,628
	Lafey (New)	044	149,959					

County	Constituency	Constituency No.	Population Census (2009)	County Assembly Ward No.	County Assembly Ward Name	Description	Approx. Population(2009 Census)	County Assembly Ward Population Quota
				0215	Sala	Comprise of Sala Sub-Location	5,808	26,628
				0216	Fino	Comprise of Fino/hareri Tur Sublocation	16,632	26,628
				0217	Lafey	Comprise Kamora Liban, Kabo, Damasa and Lafey Sub- Locations	48,659	26,628
				0218	Waranqara	Gari, Waranqara/safo, Bambo and Barmile Sub-Locations	24,619	26,628
				0219	Alungo	Alango Gof Sub-Location	14,138	26,628
Marsabit	Moyale	045	10 3, 799					
				0220	Butiye	Comprised of Butiye, Sesi, Bori, Somare, Godoma and Kate Sublocations of Marsabit County.	22,793	26,628
				0221	Sololo	Anona, Woya Godha, Mado adi, and Sololo Sublocations of Marsabit County.	8,300	26,628
				0222	Heillu/Manyatta	Comprised of Kinisa, Mansile, Manyatta Burji Sublocations of Marsabit County.	21,152	26,628
				0223	Golbo	Comprised of Golla, Dir Digma/Guyo/Timo/Dabel, Odda, Funanyatta, Godoma/Dik O Godoma, Nana, and Yabalolo Sublocations of Marsabit County.	25,834	26,628
				0224	Moyale Township	Comprised of Township and Ngurumesa Sublocations of Marsabit County.	10,167	26,628
	North Horr	046	75,196					

County	Constituency	Constituency No.	Population Census (2009)	County Assembly Ward No.	County Assembly Ward Name	Description	Approx. Population(2009 Census)	County Assembly Ward Population Quota
				0225	Butiye	Comprised of Butiye, Sesi, Bori, Somare, Godoma and Kate Sublocations of Marsabit County.	22,793	26,628
				0226	Sololo	Anona, Woya Godha, Mado adi, and Sololo Sublocations of Marsabit County.	8,300	26,628
				0227	Heillu/Manyatta	Comprised of Kinisa, Mansile, Manyatta Burji Sublocations of Marsabit County.	21,152	26,628
				0228	Golbo	Comprised of Golla, Dir Digma/Guyo/Timo/Dabel, Odda, Funanyatta, Godoma/Dik O Godoma, Nana, and Yabalolo Sublocations of Marsabit County.	25,834	26,628
				0229	Moyale Township	Comprised of Township and Ngurumesa Sublocations of Marsabit County.	10,167	26,628
	Saku	047	46,502					
				0230	Nagayo	Comprised of Jirime, Majengo/Nagayo and Qitta, Dakabaricha and Mata Aiba Sublocations of Marsabit County.	17,992	26,628
				0231	Karare	Comprised of Hula Hula, Ongicho, Karare, Kitururi, songa and Townshi/wabera Sublocations of Marsabit County.	15,975	26,628
				0232	Sagante	Rukesa, Dirib Gombo, Jaldesa, Badasa, Sagante Sublocations of Marsabit County.	12,409	26,628
	Laisamis	048	65,669					26,628
				0233	Loiyangalani	Comprised of Moite, Gas, Elmoro Bay, Loiyangalan, Mt. Kulal, Olturot, Larach, Arapalal Sublocations of Marsabit County.	16,358	26,628
				0234	South Horr	Kurungu, Arge, South Horr, Kurkum, Kargi Sublocations of Marsabit County.	7,474	26,628

County	Constituency	Constituency No.	Population Census (2009)	County Assembly Ward No.	County Assembly Ward Name	Description	Approx. Population(2009 Census)	County Assembly Ward Population Quota
				0235	Ngurunit	Hafare, Illant, Korr, Halisirwa, ngurunit/Lonyor Pediau, Sublocations of Marsabit County.	21,305	26,628
				0236	Logologo	Logologo, Gudas/Soriadi and kambee sublocations of Marsabit County.	5,144	26,628
				0237	Laisamis	Laisamis, Koya, Irir, Lontolio, Ndikir, Merille Sublocations of Marsabit County.	13,109	26,628
Isiolo	Isiolo North	049	100,176					
				0238	WAMBA NORTH	Ngare Narok,Lorrok-Onyokie,Raraiti,Swani,Lmarmaroi, Sub Locations of Samburu County	29,008	26,628
				0239	BULLA PESA	Bulla Pesa,Kiwanjani Sub Locations of Isiolo County	25,718	26,628
				0240	CHARI	Yamicha,Duma,Kom,Goda,Bulesa,Bisan Biliqo, Sub Locations of Isiolo County	5,138	26,628
				0241	CHERAB	Malka Galla ,Korbesa,Bulto Bonsa,Merti North,Merti South Sub Locations of Isiolo County	12,072	26,628
				0242	KIPSING	Lenguruma, Kipsing Sub Locations of Isiolo County	5,560	26,628
				0243	ODHA	Burat, Isiolo West Sub Locations of Isiolo County	12,852	26,628
				0244	OLDO-NYIRO	Oldo-nyiro,Longopito Sub Locations of Isiolo County	9,828	26,628
	Isiolo South	050	43, 118					

County	Constituency	Constituency No.	Population Census (2009)	County Assembly Ward No.	County Assembly Ward Name	Description	Approx. Population(2009 Census)	County Assembly Ward Population Quota
				0245	GARBA TULLA	Garba Tulla, South, Garba Tulla North Malka – Daka, Garfarsa Sub Locations of Isiolo County	22,563	26,628
				0246	KINA	Korbesa,Rapsu,Kinna,Bibi,Kula Mawe,Mado Yaka Sub Locations of Isiolo County	19,434	26,628
				0247	MODOGASHE	Eldera,Modogashe South,Modogashe North,Gubatu,Sericho,Badana Garadida,Eresaboru,Muchuro Sub Locations of Isiolo County	27,267	26,628
Meru	Igembe South	051	89,160					
				0248	Igembe South	Kianda, Nkiene, Ikuu, Antuambui, Amung'enti, Athimba, Antuanthama and Kiunyene	22,261	26,628
				0249	Igembe South East	Lakathi, Thaicu, Antubakiru, Anjaru, Bwethaa, and Thuria.	26,731	26,628
				0250	Igembe South West	Marega, Ugoti, Amunju, Tiira, Nceme, Kirindine, Auki and Amwamba	26,668	26,628
				0251	Maua Town	Anchenge, Giteretu, Amwathi, Kaibu, Burimaria, Makiri and Gitura	30,541	26,628
				0252	Kiegoi	Gitumi, Kinyanka,Ngundune and Mboone	17,275	26,628
	Igembe Central (New)	052	104,297					
				0253	Athuri Runjine	Kathelwa, Machungulu, Thitha and Kaene.	64,782	26,628
				0254	Igembe East	Andiala, Kaurine, Kelingene, Baibariu, Nthambiro , Kitheo,	44,013	

County	Constituency	Constituency No.	Population Census (2009)	County Assembly Ward No.	County Assembly Ward Name	Description	Approx. Population(2009 Census)	County Assembly Ward Population Quota
						Nthare and Kanjoo		26,628
				0255	Kangeta	Nturuba, Liburu, Kangeta, Liliaba, Kilibene and Laikumukumu	30,643	26,628
				0256	Kiengu	Thuuru, Burieruri, Amaku, Antubetwe Njoune location, Kithaene, Kathima and Ankurani	41,412	26,628
				0257	Njai	Ruungu, Burieruri, Kithare, Itulu, Njia Cia Mwendwa and Kiolo Kia Muuti	36,984	26,628
	Igembe North	053	93,055					
				0258	Amuathi	Amuathi I and Amuathi II	44,264	26,628
				0259	Antuambui	Antuambui and Nkanda	15,407	26,628
				0260	Antuabetwe Kiongo	Miriki, Kiromwathi, Anjalu, Kiani, Ndoleli, Ruongo and Karichu	32,204	26,628
				0261	Naathu	Nkandone and Naathu	29,555	26,628
				0262	Ntunene	Ntunene and Kirindara	19,560	26,628
	Tigania West	054	135,980					
				0263	Athwana	Ntulili, Kibiru, Kandebene, Laciathuriu, Matiru and Kauni	18,127	26,628
				0264	Kianjai	Mumui, Thau, Mituntu, Nairiri, Kianjai, Miathene and Kiandiu	18,590	26,628

County	Constituency	Constituency No.	Population Census (2009)	County Assembly Ward No.	County Assembly Ward Name	Description	Approx. Population(2009 Census)	County Assembly Ward Population Quota
				0265	Kitheo	Mweronkanga, Twale, Limbine, Maanthi, Karii, Mwili,Ntiba, Kaliati, Kitheo and Muchune	35,646	26,628
				0266	Mbeu	Mbeu, Kieru, Kimirii, Kibuline, Kiorimba and Machengene	20,160	26,628
				0267	Nkomo	Limaru, Kunene, Kilenchune, Amwari, Kamaroo and Ntombo	24,361	26,628
	Tigania East	055	157,246					26,628
				0268	Ankamia	Igarie, Kunati, Giithu, Ankamia and Amugaa	26,855	26,628
				0269	Karama	Urru, Mbaranga, Ametho and Antuandurru	15,169	26,628
				0270	Kiguchwa	Micii Mukuru, Kiguchwa, Ametho and Abondii	19,172	26,628
				0271	Mikinduri	Anjuki, Athwana, Marega, Akaiga and Kiguru	33,796	26,628
				0272	Muthara	Anthinga, Athanja, Lailuba (lower), Kitharene, Lailuba, Lanyiruu, Maburwa and Tiringwii	27,057	26,628
	North Imenti	056	119,524					
				0273	Municipality	Kaaga, Upper Igoki, Tuntu, Township Sub-Locations	16,171	26,628
				0274	Gakaromone	Mpuri, Nthimbiri, kainginyo, Ngonyi, Kirugua, Nchaure, Gitugu, MuringoMbugi, Lower igoki, Magundu, Gachanka, Gakaromone Sub-locations.	54,749	26,628

County	Constituency	Constituency No.	Population Census (2009)	County Assembly Ward No.	County Assembly Ward Name	Description	Approx. Population(2009 Census)	County Assembly Ward Population Quota
				0275	Chugu	Kithoka, Gankere, Kambiti, Kirimene, Chung'ari and Runogone Sublocations	25,940	26,628
				0276	Giaki	Rwanyange, Mbeu, Kiamwatari, Njoka, Mukua, Kanyuango/Kathita, Kanjagi, Kambereu, Kirimaitune, Ciothirai, Gachua, Mbirikene Sub-Locations	35,962	26,628
	Mbuuri (New)	057	139,423					
				0277	Kibirichia	Mutunyi, Ntumburi, Barrier, Kiamiogo, Mboroga, Mburuguti, Muriinya , Kimbo and Gathuine	26,940	26,628
				0278	Kirimara	Ngare Ndare, Buuri, Ntirimiti, Maritati, Mutarakwa, Kiambogo, Kithithina	41,710	26,628
				0279	Naari	Kithima, Nkando, Kiirua, Michogomone, Gitimine, Runkuru and Maitei.	27,299	26,628
				0280	Ontulili	Kangaita, Katheri, and Antubamwitu	16,980	26,628
				0281	Ruiri	Mugae, Kirwiro, Kithwene, Mutuuma, Nchoroiboro and kamutune	18,425	26,628
	Central Imenti	058	141,768					
				0282	Kiagu	kathwene, Kiamuri, Makandune, Matetu, Kiija, Gitie	21,275	26,628
				0283	Mwangathia	Nkandone, Igane, Gatuune, Kaongo, Gaitu and Mbajone Sub- locations	24,793	26,628
				0284	Abothuguchi Central	Kiria, Kirirwa, Gitauga, Nkuene, Kariene, Nyweri, Ruiga, Baragu, Kirigara and Mariene Sub-Locations	22,885	26,628

County	Constituency	Constituency No.	Population Census (2009)	County Assembly Ward No.	County Assembly Ward Name	Description	Approx. Population(2009 Census)	County Assembly Ward Population Quota
				0285	Kithurune	Muruugi, Kioru, Nduruma, Nkadone and Mbwinjeru Sub- locations	8,292	26,628
				0286	Abothuguchi West	Kibaranyaki, Gikune, Kathiranga West, Kathiranga North, Kathita, Kariri North, kirima Kia Athi, Mwirang'ombe, Kathiringa Central, Kiadhumbi South, Nkiriri South, Kionjo North, kathiringa East, Gakurwene, Kaugu, Marathi, Karugwa, Kinjo South, Sub-Locations	21,460	26,628
	South Imenti	059	179,604					
				0287	Mitunguu	Kirendene and ng'onyi Sub-Locations	20,835	26,628
				0288	Igoji East	Kithatu, Maraa, Kithakanaro, Igokine, Kairaa, Mweru, Mworoga, Gikui, Kiathathi, Miruriiri, Mitume, Kianjogu and Kuiri Sub- locations	33,803	26,628
				0289	Abogeta East	Ntharene, Baranga, Kothine and Mwichiune Sub-locations	17,638	26,628
				0290	Igoji West	Karia, Kiangua, Gakiiri, Kinoro, Kiroone, Kiamweri and Nkunjumu Sub-Locations	18,966	26,628
				0291	Abogeta West	Upper Kiungone, Upper Kithangari and Upper Chure	30,338	26,628
				0292	Uruku/Kathera /Mikumbune	Mikumbune, Kigane, Kathera/taita/marimba, Uruku/ukuu/baitigitu Sub-locations	45,256	26,628
Tharaka - Nithi	Nithi	060	128,134					

County	Constituency	Constituency No.	Population Census (2009)	County Assembly Ward No.	County Assembly Ward Name	Description	Approx. Population(2009 Census)	County Assembly Ward Population Quota
				0293	Kaaringani	mariani,marembo,riamthiga,weru,kathangani,karangoni and rukindu sublocation of Tharaka-Nithi County.	15,977	26,628
				0294	Igamangombe	kathanje,mutino,kamonka,kamaturia,kajuki,makanyanga,kamaindi, igambangombe,kiaritha,kamwimbi,mbogoni and igamatundu sublocation of Tharaka-Nithi County.	30,160	26,628
				0295	Mugumoni	Kinoru,kanthiri,karamani,rabate,mukuuni,kangakini,kathatwa,kab ubeni,Mwonge,kogumo,njuri,nthambo and thuita sub location of Tharaka-Nithi county,	35,765	26,628
				0296	Mugurirwa	kamucii,kaarani,gitareni nkuthika,muiru,mugurirwa and kirage sub location of Tharaka-Nithi County.	24,185	26,628
				0297	Chuka Town	Njaina,ndagani,chukka township,mucwa and kiangondu sub location of Tharaka-Nithi County	20,207	26,628
	Maara (New)	061	107,098					
				0298	Mwimbi	kathingitu,kaare,karii,magutini,kiroo,thigaa and iruma sub location of Tharaka-Nithi County	22,935	26,628
				0299	Ganga	kirumi,mugumagu,kariakomo,nduguru,munga,kiriaini and kithare sublocation of Tharaka Nithii County.	23,689	26,628
				0300	Mitheru/Mutha mbi	kamwangu,ndumbini,kandungu,karimba,chamunga,igamurathi,we ru(muthambi),ruguta/gatua and iriga sub location of Tharaka- Nithi County.	40,250	26,628
				0301	Chogora	gianchuku,gitombani, mukwego,chogoria,kianjagi,gantaraki and kiraro sub location of Tharaka-Nithi County	25,792	26,628
	Tharaka	062	130,098					

County	Constituency	Constituency No.	Population Census (2009)	County Assembly Ward No.	County Assembly Ward Name	Description	Approx. Population(2009 Census)	County Assembly Ward Population Quota
				0302	Chiakariga	uturuni,kamarandi,kamanyaki,kirukuma,matiri,chiakariga,gacereka, mwerera,gakurungu,nkarini,tubui,gakirwe,kathino and tunyai sub location of Tharaka-Nithi County	34,679	26,628
				0303	Turima	Kaguma,gituma,rukenya,kamatungu,kirangare,kithigiri,marimanti, kanyuru,ibote,turima,kathuura and Karocho sub location of Tharaka-Nithi County.	32,609	26,628
				0304	Gatunga	Kamwathu,gatunga,kathangachini,twanthanju and gatunga sub location of Tharaka-Nithi County.	21,421	26,628
				0305	Nkondi	matakiri,kareria,nkondi,rukurini,tumbura and mmwanyani sub location of Tharaka-Nithi County.	15,574	26,628
				0306	Mukothima	kanjoro,mauthini,irundini,ntorini,mukothima,thiiti and Kirundi sublocation of Tharaka-Nithi County.	28,555	26,628
Embu	Manyatta	063	154,632					
				0307	Nginda	Mbuvoni, Nguviu and Kibugu sub-locations of Embu county	17,940	26,628
				0308	Ruguru - Ngandori	Kithunguriri, Kiriari, Kiamwenja, Manyatta, Kairuri, Kirigia and Mukangu sublocations of Embu county	17,657	26,628
				0309	Gaturi South	Nembure, Ena East, Gatunduri and Kiangima sublocations of Embu County	17,889	26,628
				0310	Kithimu	Cmprises Ena West, Kithimu and Kithegi sublocations of Embu County.	18,999	26,628
				0311	Mbeti North	Itabua, Kamiu and Gatituri sublocatios of Embu County	29,123	26,628
				0312	Kirimari	kathangari, Nthambo, Njukiri and Dalas Stadium.	29,559	

County	Constituency	Constituency No.	Population Census (2009)	County Assembly Ward No.	County Assembly Ward Name	Description	Approx. Population(2009 Census)	County Assembly Ward Population Quota
	Runyenjes	064	142,360					,
				0313	Gaturi	Kavutiri, Kianjuki, Makengi and Kevote Sublocations of Embu County.	20,239	26,628
				0314	Gichera	Gichera, Kigaa and Gichiche Sublocation of Embu County.	17,790	26,628
				0315	Kagaari	Mbui-Njeru, Kanja, Kiangungi, Gitare and Rukuriri Sublocations of Embu County.	17,365	26,628
				0316	Karurumo	Karurumo, Nyagari, Kathunguri, Kasafari and Kiringa Sublocations of Embu County.	10,420	26,628
				0317	Kieni-Urban	Mufu, Kathari, Kathanjure and Kigumo Sublocations of Embu County.	18,687	26,628
				0318	Mukuuri	Mukuuri, Kawanjara, Gikuuri, Mbiruri and Nthangaiya Sublocations of Embu County.	19,720	26,628
	Gachoka	065	130,185					
				0319	Mwea	Wacharo, Karaba, Gategi, and Riakanau sub –locations of Embu county	30,117	26,628
				0320	Makima	Mwea, Makima and Mbondoni sub-locations of Embu county	21,265	26,628
				0321	Mbeti South	Kiamuringa, Gachoka, Gachuriri, Mbita and Kirima sub- locations of Embu county	33,175	26,628
				0322	Mavuria	Gikiiro, Gacegethiuri	26,693	26,628
				0323	Kiambere	Kithithiri, Gichiche,Kombomunyiri and Mavuria sublocations of	18,935	

County	Constituency	Constituency No.	Population Census (2009)	County Assembly Ward No.	County Assembly Ward Name	Description	Approx. Population(2009 Census)	County Assembly Ward Population Quota
						Embu county		26,628
	Siakago	066	89,035					26,628
				0324	Nthanwa	Gitiburi, Thura, Siakago and Riandu sub locations of Embu county	26,725	26,628
				0325	Muminji	Karambari Gangara,Nguthi, Mutitu,Karie,Iria-itune and Nthmbu sub-locations of Embu county	27,433	26,628
				0326	Evurore	Kariru, Kathera, Ngura, Nguthi, Evurore and Kamayindi sub locations of Embu County	34,877	26,628
Kitui	Mwingi North	067	129,967					
				0327	Tseikuru	Usueni,Kyenini,Kaningo,Kitoroto,Kathiani,Ngaroni,Ngalenge,Nz iitu and Kavirya sub location of Kitui County	27,308	26,628
				0328	Ngomeni	Ikime,Mataka,Kakiani,Mitamisyi,Kimela,Kalwa,Ndatani,Kamula and Katika sub location of Kitui County	26,724	26,628
				0329	Mumoni	Kamanda,Kathungu, gaturoni,Gacigongo and Gakombe sub location of Kitui County	11,911	26,628
				0330	Kakuyu/Mikoya	Mukonga, Konyo, Mboroni, Ikongo, Ngongoni, Kokuyu, Kyondali and tya Kamuthahe sub location of Kitui County	17,611	26,628
				0331	Kyuso	Gai, Ngarie,Itira-Nzou,Kimu,Kimangao,Masoki,Kisiuni and Twimyua sub location of Kitui County.	30,896	26,628
	Mwingi Central	068	104 , 826					

County	Constituency	Constituency No.	Population Census (2009)	County Assembly Ward No.	County Assembly Ward Name	Description	Approx. Population(2009 Census)	County Assembly Ward Population Quota
	(New)							
				0332	Eastern	Kamuitiu,Mathyakani,Kalanga,Mwalali,Ukasi,Mbuvu,Mwasuma and Kyavuka sub location of Kitui County	29,313	26,628
				0333	Central	Thonoa,Nyanyaa,Katitika,Kathoka,Enziu and Waita sub location of Kitui County.	22,168	26,628
				0334	Southern	Kiomo,Mbondoni,Kavuvwani,Kalisasi,Mwingi,Maithyakani Kyanika, Ithumbi,Kivou,Kanzanzu and Kanzui sub location of Kitui County.	52,412	26,628
				0335	Western	Mwambui,Kairungi,Kyothani,Ikuusya,Karura and Wikithuki sub location of Kitui County.	19,866	26,628
	Mwingi South	069	130,155					26,628
				0336	Kalitini/Mui	Ingoo,Ngiluni,Ngugi,Itiko and Tumbu sub location of Kitui County	16,343	26,628
				0337	North East	Yenzura,Thaana- Nzau,Kyusyami,Kalulini,Kaseri,Thokoa,Musuani, Winzyee and Kavaini sublocation of Kitui County	26,467	26,628
				0338	South West	Kakululo,Nzawa,Nzalae,Ngongoni,Kavoloi,Kikiini,kitulani,kanyaa ,Nzaini and Kasanga sub location of Kitui County	36,077	26,628
				0339	Central	Muivu,Kyome,Itoloni,Kyamboo,Migwani,Nzatani,Nzeluni,Katalw a, Kwanugu and Kisoro sublocations of Kitui County.	34,582	26,628
				0340	Eastern	Malawa,Ngaani,Nyaani,Mwambu,Ngieni,Mwangeni and Kyanguti sub location of Kitui County.	27,988	26,628
	Kitui West	070	135,869					

County	Constituency	Constituency No.	Population Census (2009)	County Assembly Ward No.	County Assembly Ward Name	Description	Approx. Population(2009 Census)	County Assembly Ward Population Quota
				0341	Eastern	Kanyonyi and Mikuyumu sub location of Kitui County	11,326	26,628
				0342	South	Syokithumbi,maselele,kathivo,kalindilo,kwa mulungu,kavuvuu,kalia,nzakame,katheuni,kyoondoni,kasaini,kath uma,maseki,musosya,kauma,and kitumbu sub location of Kitui County.	30,599	26,628
				0343	Central	Kakumuti,mutonga,mithikwani,kiseveni,kithumula,kauwi,mithini, kaimu,musengo and kangii sublocation of Kitui County	47,043	26,628
				0344	North	Kasakini,nzalae,katutu,kivaini,mutanda,kyenge,kisasyani,sangala,ka theka,kangugi and kakeani sub location of Kitui County.	27,151	26,628
	Kitui Rural (New)	071	94,894					
				0345	North East	Ngangani,Kanzau,Kitungati,Ngiluni and Masimbini sub location of Kitui County	21,268	26,628
				0346	East	Kiangwa,Makele, Ilusya,Mukameni,Mosa,katwala and Bitini sub location of Kitui County	27,111	26,628
				0347	Central	Maliku,Nguuni,Karibuni,Ndundune and Busyani sub location of Kitui County	16,404	26,628
				0348	South	Syomonyu, Masimba,Kithiani,Kanyongonyo and Nzambia sub location of Kitui County	20,280	26,628
	Kitui Central	072	135,869					
				0349	MIAMBANI	Kamando/malili,Munganga and Mutula sub locations of Kitui County.	14,151	26,628

County	Constituency	Constituency No.	Population Census (2009)	County Assembly Ward No.	County Assembly Ward Name	Description	Approx. Population(2009 Census)	County Assembly Ward Population Quota
				0350	North East	Tatalani, usiani,nzaaya,ivaiini and muswe sublocations of Kitui County	22,938	26,628
				0351	Central	raveta,mutone,misiwani,mulundi,kyaanika-manyengo,township and kulundu sublocation of Kitui County	48,058	26,628
				0352	South West	kavuta-hooleka, utooni,wii,mbuyani,ndumoni,mulutu,and tungutu sublocation of Kitui County.	23,090	26,628
				0353	South East	Wilikiye,kyangunga,kwa muli,katulani and kathinji sub location of Kitui County.	23,494	26,628
	Mutito	073	126,711					
				0354	Western	kenze, thua, ngungi,ithumila,maluma,kyambati,kaluva and kasunguni sub location of Kitui County	43,668	26,628
				0355	Voo	kasasi,nzunguni,imale,kyango and kyangini sub location of Kitui County.	14,098	26,628
				0356	Malalani/Endau	yiuku, ndetani,kathua, syou,makuka,malalani,twambui and katumbi sub location of Kitui County.	20,847	26,628
				0357	Mutito/Zombe	malatani, kyaimu, itiko,kavutei,kawala,manyoeni,masasini,kitoo and masukini sub location of Kitui County	20,201	26,628
				0358	Kyamatu/Mwiti ka	Compriss of katikoni,kilaa,kavingo,makongo,kikuu,kyamatu,nzanzu and muthongue sub location of Kiyui County	21,406	26,628
	Kitui South	074	166,050					
				0359	Mutha/Ndakain i	Ngaani,kaatene,Isaa,kalambani,kalia katune and Ndakaini sub location of Kitui County	16,173	26,628

County	Constituency	Constituency No.	Population Census (2009)	County Assembly Ward No.	County Assembly Ward Name	Description	Approx. Population(2009 Census)	County Assembly Ward Population Quota
				0360	Mutumo/Kibwe a	Kitoo, Kiatu,Ndilili,Mivune,Kivyuni,Kimani,Mwala,Kwaelu,Kibwea, Kandue and Kengo sub location of Kitui County	31,172	26,628
				0361	Ikaanga/Kyatun e	Vote,Ndatani,Kyatune,Ithumula,Kathungu,Yongela and Ngwani sub location of Kitui County	24,647	26,628
				0362	Kanziko/Simisi	Ekani,Keitunda,Kivandeni,Mwanianga,Kyanyaa Simisi,Ilamba and Kiturwi sub location of Kitui County.	13,952	26,628
				0363	Ikuutha/Kasaala	Kyaani,Nzamba,Kasaala,Ngwate,Ndili,Maaini,Ngawawuni,Kiangu and Uiini sub location of Kitui County	26,176	26,628
				0364	Athi/Muluma/ Kilivu	Kituti,Mwambani,Makaie,Mongoni,KilawaKisilo,Kalivu,Maluma and Katilini sub location of Kitui County	39,835	26,628
Machakos	Masinga	075	125,940					
				0365	Kivaa/Kithyoko	Kaewa, Kivaa, Liani, Kyondoni, Miangeni, Eendei, Thatha, and Kithyoko Sub-Locations of Machakos County.	34,092	26,628
				0366	Masinga/Kango nde	Mukusu, Katulye, Masinga, Musumaa, Musingini, Kang'onde, Mikuyuni, and Kikumini Sub-Locations of Machakos County.	32,963	26,628
				0367	Ekalakala/Ikatin i	Ekalakala, Nzukini, Itunduimuni, and Ikaatini Sub-Locations of Machakos County.	19,013	26,628
				0368	Muthesya	Muthesy, Kikule, Kathukini, and Kivingoni Sub-Locations of Machakos County.	21,698	26,628
				0369	Ndithini/Manan ja	Mananja, Kasuvilo, Ndithini, Milaani, and Kiatineni Sub- Locations of Machakos County.	25,962	26,628
	Yatta	076	147,579					

County	Constituency	Constituency No.	Population Census (2009)	County Assembly Ward No.	County Assembly Ward Name	Description	Approx. Population(2009 Census)	County Assembly Ward Population Quota
				0370	Ndalani/Mavol oni	Kwandolo, Ndalani, Mamba, Mavoloni, Kisiliki Sub-Locations	30,139	26,628
				0371	Katulani/Kalulu ni	Katulani, Kaluluni, Matuu, Kakuumini Sub-locations.	27,145	26,628
				0372	Kakumini	Kambi ya Ndeke, Kithendu, Kithimani Sublocations	26,043	26,628
				0373	Ikombe	Kitheuni, Makutano, Mathingau, Kyasioni and Ikombe Sub- Locations	29,124	26,628
				0374	Katangi	Mekilingi, Kyua, Syokisinga, Katangi and Kinyaata Sublocations	27,340	26,628
	Kangundo	077	110,794					
				0375	Tala	Sengani, Kyaume, Isinga and Katine Sub-locations	32,983	26,628
				0376	Kanzalu	Ndunduni, Mbilini, Kikambuani, Kawauni, Kitwii and Maiuni Sub-Locations	27,117	26,628
				0377	Kangundo East	Miu, Katitu(Kivaani), Ngumuti, Iia-Itune, kathome, Kavilinguni, Muisuni Sub-locations	27,713	26,628
				0378	Kangundo West	Kyevaluki, Kakuyuni, Mbusyani, Kawethei, Matetani, Mukunike, Kathaana Sub-Locations	32,851	26,628
	Matungulu (New)	078	108,309					
				0379	Matungulu North	Uamani, Kiboko, Kayata, Kwa Kumbu, Kianzabe Sub-Location	25,041	26,628
				0380	Matungulu East	Katheka, Matheini, King'oti Kambusu and Mwatati Sub-locations	21,725	26,628

County	Constituency	Constituency No.	Population Census (2009)	County Assembly Ward No.	County Assembly Ward Name	Description	Approx. Population(2009 Census)	County Assembly Ward Population Quota
				0381	Matungulu West	Koma-rock, Kithuani, Nguluni, Kwangii, Kithimani, Kalandini and Mbuni Sub-locations	27,631	26,628
				0382	Kyeleni	Matuu, Mukengesya, Kwale, Kituluni, Nzambani, Kyeleni, Kwosau Sub-Locations	24,042	26,628
	Kathiani	079	104,217					
				0383	Mitaboni/Math unga	Kinyau, Miumbuni, Mathunya, Mitaboni, Ngiini and Thinu	30,055	26,628
				0384	Kathiani	Ngoleni, Kaiani, Kathiani, Mbee and LitaSublocations	24,390	26,628
				0385	Kaewa	Kaewa, Kalunga, Kithia, Kauti and Ithaeni Sublocations	22,346	26,628
				0386	Iveti/Kaani	Kombu, Kaliluni, Iveti, Kitunduni and Kaani Sub-locations	27,426	26,628
	Mavoko (New)	080	139,502					
				0387	Athi River Township	Athi River North and Athi River Town Sub-Locations of Machakos County.	51,293	26,628
				0388	Mlolongo	Ngelani and Katani Sub-Locations of Machakos County.	3,397	26,628
				0389	Syokimau	Syokimau Sub-Location of Machakos County.	42,154	26,628
				0390	Sophia- KMC/KINANI E	Mathatani and Kinanie Sub-Locations of Machakos County.	17,538	26,628
				0391	Muthuwani/Kat	Muthwani and Katani Sub-Locations of Machakos County.	25,120	

County	Constituency	Constituency No.	Population Census (2009)	County Assembly Ward No.	County Assembly Ward Name	Description	Approx. Population(2009 Census)	County Assembly Ward Population Quota
					ani			26,628
	Machakos Town	081	199 ,2 11					
				0392	Kalama/Kyanga l/Kimutua	Konza Sub-Location of Machakos Sub-Location of Machakos County.	1,451	26,628
				0393	Katheka KIA/Eastleigh	Mikuyu, Katelembu, Kitanga, Katheka Kai Sub-Locations of Machakos County.	17,820	26,628
				0394	Ngelani/Mutitu ni/Mua	Kyanda, Mua Hills, Kyaani, Kamuthanga, Nzoweni, Ngelani, Kivutini, Nduu, and Mutituni Sub-Locations of Machakos County	39,135	26,628
				0395	Mumbuni South/Mjini	Upper Kiandani, Mjini, Eastleigh, and Misakwani Sub-Locations of Machakos County.	30,530	26,628
				0396	Mumbuni North	Kasinga, Mung'ala, and Lower Kiandani Sub-Locations of Machakos County.	28,319	26,628
				0397	Muvuti/Kiima Kimwe	Muthini, Mwanyani, Katoloni, Kimwe, Kiima Mbilini, Muvuti, and Kivandini Sub-Locations of Machakos County.	32,413	26,628
				0398	Kalama/Kyanga li/Kimutua	Kimutwa, Kaathi, Kyanzasu, Kilitini, Nziuni, Kakayuni, Kyangala, and Kinoi Sub-Locations of Machakos County.	24,319	26,628
				0399	Muumando/Kol a	Muumandu, Liuni, and Katanga Sub-Locations of Machakos County.	24,585	26,628
	Mwala	082	163,032					
				0400	Kathama/Mbiu ni	Ulaani, Kwamutula, Etikoni, Kabaa, Nyaanyaa, Mumbuni, Makiliva, Mbiuni, Muthwani and Katitu Sub-locations	32,142	26,628
				0401	Mwala/Makutan o/Mango	Kangii, Ngulini, Kyawango, Myanyani, Maweli, Kibau, Kivandani, Kamwala, manthunthini, Kyamutwii, Kyanganga and Wetaa Sub-	32, 127	26,628

County	Constituency	Constituency No.	Population Census (2009)	County Assembly Ward No.	County Assembly Ward Name	Description	Approx. Population(2009 Census)	County Assembly Ward Population Quota
						Locations		
				0402	Masii/Vyulya	Muusini, Uuni, Mithini, Mbaani, Utithini, Kavumbu, Kithangaini and Mithanga Sub-locations	28,472	26,628
				0403	Muthetheni/Mi u	Embui, Kalyambeu, Ngamba, Kyawikyo, Kikulumi, Kalamba, Utithini, Nthaani, Kang'ethe, Kionyweni and Kyethivo Sub- locations	26,700	26,628
				0404	Wamunyu/Yath ui	Kilembwa, Kaitha, Kambiti, Kyangulumi, Kwakala, Kyamatula, Nyaani and Kyawango Sub-locations	25,664	26,628
				0405	Kibauni/Ikalaas a	Kitile, Mukaa, Kamuthwa, matulani, Ndithini, Ngungi, Itumbile, Kiunduani and Kilala Sub-locations	17,927	26,628
Makueni	Mbooni	083	184,624					
				0406	MBOONI	Uthiuni,Mutitu,Nzeveni,Kyuu Sub Location of Makueni County	33,774	26,628
				0407	TULIMANI	Mavindu,Mbanye,Yandue,Kalawani,Iiani,Itetani Sub Location of Makueni County	35,350	26,628
				0408	KISAU / KAKO	Kako(Kako),Kako (Waia),Sakai,Mangani,Ngoni,Muthwani,Ngiluni,MukimwaniUsalal a,Nduluku,Kakuswi,Ndituni,Kiambwa Sub Location of Makueni County	60,141	26,628
				0409	KITHUNGO / KITUNDU	Kaliani,Uvuu,Mataa,Kitundu,Utangwa,Kavumbu,Ngai Sub Location of Makueni County	28,185	26,628
				0410	KALAWA	Mbukoni,Kalawa,Kimeeni,Kinze,Miangeni,Kavumba,Malunda, Sub Locations of Makueni County	13,521	26,628

County	Constituency	Constituency No.	Population Census (2009)	County Assembly Ward No.	County Assembly Ward Name	Description	Approx. Population(2009 Census)	County Assembly Ward Population Quota
				0411	KATANGINI	thwake,ndauni,ititu,kathongo,syotuvali,kathulumbi and kathongo sub location of Makueni County.	13,653	26,628
	Kilome	084	87,864					
				0412	KASIKEU	Sultan Hamud,Muani,Kiou,Kwale,Wathini,Uvaleni,Kasikeu,Mumela Sub Locations of Makueni County	35,408	26,628
				0413	MUKAA/KIM A KIU	Ngaamba,Kiima-Kiu,Mavivye,Kalanzoni Sub Locations of Makueni County	25,941	26,628
				0414	MUKAA/KITA INGO	Kilome,Maini,Kiongwani,Kitaingo Sub Locations of Makueni County	26,525	26,628
	Kaiti	085	120,116					
				0415	UKIA/IUANI	Nthangu,Kaumoni,Kilala,Iuani,Utaati,Kyuasini,Nzuuni , Mukuyuni Sub Locations of Makueni County	38,490	26,628
				0416	KILUNGU	Kyamuoso,Ndolo,Waulu, Musalala Sub Locations of Makueni County	26,649	26,628
				0417	KITHEMBE / KIKOKO	Kalongo,Kithangathini,Kisekini,Nduu,	33,952	26,628
				0418	WATEMA /KEE/KIVAN I	Makongo ,Kivani,Ikalyoni,Kyamwalye,Kitindi,Ngluni,Kasunguni,Mutalani, Sub Locations of Makueni County	21,025	26,628
	Makueni	086	158,61 0					
				0419	KITISE	Mwania,Kitise,Kithuki,Yinthungu,Kimundi , Sub Locations of Makueni County	22,054	26,628

County	Constituency	Constituency No.	Population Census (2009)	County Assembly Ward No.	County Assembly Ward Name	Description	Approx. Population(2009 Census)	County Assembly Ward Population Quota
				0420	KATHONZWE NI	Kiangini ,Kituluni,Kwa Kavisi,Ituka,Thavu,Kavingoni , Sub Locations of Makueni County	31,277	26,628
				0421	MAVINDINI	Yekanga,Kanthuni,Ivinganzia,Mavindini,Muusini , Sub Locations of Makueni County	24,456	26,628
				0422	KIKUMINI	Kambi Mawe Kikumini(Wote) , Sub Locations of Makueni County	8,442	26,628
				0423	MAKUENI	Unoa, Nziu, Kamunyolo, Sub Locations of Makueni County	25,326	26,628
				0424	MUVAU	Muvau,Kitinyoni,Itaa,Mumbunu , Sub Locations of Makueni County	16,035	26,628
	Kibwezi West (New)	087	147,397					
				0425	MTITO ANDEI EAST	Mtito Andei, Mang'elete, Sub Locations of Makueni County	31,692	26,628
				0426	KAMBU	Kathekani, Kitengei, Kambu , Sub Locations of Makueni County	22,212	26,628
				0427	MTITO ANDEI WEST	Muthingiini,Utithi,Thange, Sub Locations of Makueni County	35,220	26,628
				0428	MASONGALE NI / NGWATA	Mukaange,Ulilinzi,Kyanguli,Masongaleni,Masimbani,Kinyambu Sub Locations of Makueni County	42,216	26,628
				0429	KIKUMBULY U	Ngandani,Kathyaka,MikuyuniKalungu,Mbui Nzau,Ndetani,Ngulu Sub Locations of Makueni County	46,206	26,628
	Kibwezi East	088	145,475					

County	Constituency	Constituency No.	Population Census (2009)	County Assembly Ward No.	County Assembly Ward Name	Description	Approx. Population(2009 Census)	County Assembly Ward Population Quota
				0430	NGUUMO /MAKINDU	Kaunguni, ,Kiu,Muuni,Ndovoini,Syumile,Kai,Manyatta,Kisingo Sub Locations of Makueni County	49,648	26,628
				0431	TWAANDU/K IBOKO	Kambo Kaasuvi ,Mitendeu,Kalii,Ngakaa,,Kyale,Mulili Sub Locations of Makueni County	20,654	26,628
				0432	EMALI MULALA	Tutini,Emali,Kwakakulu,Katune,chemundu,, Ngetha,Kaliini,Mwasongombe Matiliku,Masuei Sub Locations of Makueni County	32,739	26,628
				0433	NGUU/MASU MBA	Wolwa,Masamukye,Yekivumbu,Vololo,Mweini,Nguu,Kanyalilya, Thithi,Ndunguni,Makasa,Kikumini Masumba,Kakili,Mii,Mithumoni, Sub Locations of Makueni County	23,764	26,628
				0434	NZAUI / KALAMBA	,Matiliku,Kawala,Kilili, a,Klamba,Ikangavya Sub Locations of Makueni County	42,240	26,628
				0435	MBITINI /KITHUMBA	kithumba,manooni,mwambwani,mungyaani,kavuthu,masue,vulue ni,kataani,mutiswa,muchiambua Sub Locations of Makueni County	27,190	26,628
Nyandarua	Kinangop	089	146,950					
				0436	GATHARA/KI NJA	Gathara Sub Location of Nyandarua County	10,262	26,628
				0437	MURUAKI	Kahuru/Muruaki Sub Location of Nyandarua County	20,803	26,628
				0438	NJABINI	Njabini and mukeu Sub Locations of Nyandarua County	18,298	26,628
				0439	RWANYAMBO	Karangatha, Rwanyambo Sub Locations of Nyandarua County	16,408	26,628

County	Constituency	Constituency No.	Population Census (2009)	County Assembly Ward No.	County Assembly Ward Name	Description	Approx. Population(2009 Census)	County Assembly Ward Population Quota
				0440	KARATI	Karati,Matura, Sub Location of Nyandarua County	15,499	26,628
				0441	MAGUMU	Bamboo, Gitwe Sub Location of Nyandarua County	17,422	26,628
				0442	JABINI / KIBURU	Kiburu and Tulanga Sub Location of Nyandarua County	18,979	26,628
				0443	GITHABAI	Githabai Sub Location of Nyandarua County	22,221	26,628
	Kipipiri	090	140,767					
				0444	WANJOI	Wanjoi,Gatondo,Rironi,Ndemi Sub Location of Nyandarua County	32,051	26,628
				0445	KIPIPIRI	Githioro,Mkungi,Miharati Makumbi Sub Location of Nyandarua County	39,616	26,628
				0446	NANDARASI	North Kinangop, Mikeu ,Kiambogo,Geta,Makumbi Kinja Makumbi Sub Location of Nyandarua County	36,307	26,628
				0447	LERESHWA / MURUNGARU	Murungaru,Kiriko,Lereshwa Makumbi Sub Location of Nyandarua County	27,040	26,628
	Ol Kalou	091	98,316					
				0448	MATINDIRI	Passega, Matura (Rurii) Sub Location of Nyandarua i County	23,952	26,628
				0449	OLKALOU	Munyeki,Mawingo Sub Location of Nyandarua County	25,514	26,628
				0450	KANDUTURA	Kandutura Sub Location of Nyandarua County	6,692	26,628

County	Constituency	Constituency No.	Population Census (2009)	County Assembly Ward No.	County Assembly Ward Name	Description	Approx. Population(2009 Census)	County Assembly Ward Population Quota
	Ol jorok (New)	092	117,609					
				0451	GATHANJI	Gathanji,Ngano,Silibwet Sub Location of Nyandarua County	27,449	26,628
				0452	GATIMU	Gatimu,Gikingi,Kanguu Sub Location of Nyandarua County	26,341	26,628
				0453	OLJORO OROK	Weru,Gatumbiro ,Kirimangai,Nyairoko,Oraimutia,Lesirko Sub Location of Nyandarua County	32,035	26,628
				0454	UPPER GILGIL	Ruiru ,Matindiri,Upper Gilgil,Milangine,Sabugo Sub Location of Nyandarua County	40,616	26,628
				0455	KANJUIRI RIDGE	Ngorika Kanjuiri Sub Location of Nyandarua County	22,092	26,628
	Ndaragwa	093	92,626					
				0456	LESHAU PONDO	Mbuyu,Karagoini,Ndavai,Mairo Inya,Shauri,Leshau Sub Location of Nyandarua i County	39,225	26,628
				0457	MAIRO-INYA	Kihara,Murichu,Uruku,Kianjogu,Kanyagia,Muruai Sub Location of Nyandarua County	23,632	26,628
				0458	SHAMATA / NDARAGWA	Karandi,Kiriogo,Kariki,Pesi,Simbara,Shamata Sub Location of Nyandarua County	25,230	26,628
				0459	RURII	Gichungo Sub Location of Nyandarua County	11,234	26,628
Nyeri	Tetu	094	78,320					26,628

County	Constituency	Constituency No.	Population Census (2009)	County Assembly Ward No.	County Assembly Ward Name	Description	Approx. Population(2009 Census)	County Assembly Ward Population Quota
				0460	MUHOYA	Kiruruni,Ngooru,Karunaini,Kanjora, Thatha,Ihururu,Ichagachiru,Kigogo-ini,Gatumbiro,Karaihu Sub Locations Nyeri County.	20,511	26,628
				0461	KARUNDU	Hubuini,Gathuthi,Ihithe/Tuona,KiamutigaNdugamano,Karangi, Karigu-ini,Mbaa-ini,Kaigu- ini,Kianjogu,Mathakwa,KihoraUnjiru,KaiguriKikwandi Sub locations Nyeri county	31,003	26,628
				0462	GAAKI	Kangaila,Kiawathanji,Mutathi- ini,Gichira,Mung'aria,Gititu,Huhoini,Thage-ini,Ithekahuno sub locations Nyeri County	20,511	26,628
	Kieni	095	175,812					26,628
				0463	MUHOYA	Kiruruni,Ngooru,Karunaini,Kanjora, Thatha,Ihururu,Ichagachiru,Kigogo-ini,Gatumbiro,Karaihu Sub Locations Nyeri County.	20,511	26,628
				0464	KARUNDU	Hubuini,Gathuthi,Ihithe/Tuona,KiamutigaNdugamano,Karangi, Karigu-ini,Mbaa-ini,Kaigu- ini,Kianjogu,Mathakwa,KihoraUnjiru,KaiguriKikwandi Sub locations Nyeri county	31,003	26,628
				0465	NARUMORU/ KIAMATHAG A	Murichu,Tigithi,Kabendera,Narumoru,Ndiriti,Kamburaini,sub location of Nyeri county	26,291	26,628
				0466	MWIYOGO	Kabati, Mwiyogo, Muthuini, Labura sub Location of Nyeri County	11,730	

County	Constituency	Constituency No.	Population Census (2009)	County Assembly Ward No.	County Assembly Ward Name	Description	Approx. Population(2009 Census)	County Assembly Ward Population Quota
								26,628
				0467	GATARAKWA /ENDARASH A	,Watu,Charity,Embaringo,Gakanga,Mitero,Enderesha sub Location of Nyeri County	26,606	26,628
				0468	?GATARAKW A/MUGANDA	Kamariki,Lamuria,Ruirie,Karimeno,Nairutia,Kamiruri,Sub Location of Nyeri County	23,712	26,628
				0469	MAGUTU	Gatei,Gitunduti,Gaikuyu,Gathehu,Gikumbo,Itat Sub Location of Nyeri County	24,114	26,628
	Mathira	096	148,847					26,628
				0470	IRIA-INI	Thigingi,Chehe,Kairia,Kaguyu Kiamwangi,Gatundu,Kiaguthu Sub Location of Nyeri County	27,652	26,628
				0471	MAHIGA	Girugi,Gikoe,Kihome,Kagonye,Kamoko,Rukia,Ugachika,Gaturut uru,Munyange Sub Location of Nyeri County	18,026	26,628
				0472	IRIANI	Ihuriro, Kiandemi, Thuguri, Gitundu, Kiahagu, Kairuthi Sub Location of Nyeri County	24,536	26,628
				0473	GIKONDI/RU TUNE	Kariara,Mutundu,Ngamwa,Karaba Kibutio,Muthithi- ini,Kiirungi,Karindi Sub Location of Nyeri County	24,692	26,628
				0474	GITHI	Mweru,Karundu,Ithanji,Igana,Kaharo,Mihuti,Kirerema,Ichamara	26,018	26,628
				0475	KARUNDU	Kiharo Sub Location of Nyeri County	17,943	26,628
	Othaya	097	87,374					26,628

County	Constituency	Constituency No.	Population Census (2009)	County Assembly Ward No.	County Assembly Ward Name	Description	Approx. Population(2009 Census)	County Assembly Ward Population Quota
				0476	MAHIGA	Girugi,Gikoe,Kihome,Kagonye,Kamoko,Rukia,Ugachika,Gaturut uru,Munyange Sub Location of Nyeri County	18,026	26,628
				0477	IRIANI	Ihuriro,Kiandemi,Thuguri,Gitundu,Kiahagu,Kairuthi Sub Location of Nyeri County	24,536	26,628
				0478	CHIGA	Mucharage,Gathera, Gikigie,Gichiche,Kiaguthu,Karuthi,Kagongo Sub Location of Nyeri County	21,899	26,628
				0479	KARIMA	Gura,Thuti,Witima,Itemeini,Kihugiru, Sub Location of Nyeri County	19,093	26,628
	Mukurweini	098	83,932					26,628
				0480	GIKONDI/RU TUNE	Kariara,Mutundu,Ngamwa,Karaba Kibutio,Muthithi- ini,Kiirungi,Karindi Sub Location of Nyeri County	24,692	26,628
				0481	GITHI	Mweru,Karundu,Ithanji,Igana,Kaharo,Mihuti,Kirerema,Ichamara	26,018	26,628
				0482	KARUNDU	Kiharo Sub Location of Nyeri County	17,943	26,628
				0483	MUHITO	Gaturia,Thiha,Murunduini,Mbiyu- ini,Gakinduini,Thiha,Munyu,Gatura,Njir-ini,Ruthanji,Gaikundo Sub Location of Nyeri County	30,516	26,628
	Nyeri Town	099	119,273					26,628
				0484	MATHARI/KI GANJO	Kihuo,Mathari,nyaribo,Kiganjo,Kirichu,Gachika Sub Location of Nyeri County	23,557	26,628

County	Constituency	Constituency No.	Population Census (2009)	County Assembly Ward No.	County Assembly Ward Name	Description	Approx. Population(2009 Census)	County Assembly Ward Population Quota
				0485	MAJENGO	Majengo Sub Location of Nyeri County	25,018	26,628
				0486	GATITU/MUR UGURU	Thunguma,Riamukure,Gatitu,Githiru,Muruguru,Marua Sub Location of Nyeri County	21,804	26,628
				0487	RURING'U	Ruring'u, Chorongi, Karia Sub Location of Nyeri County	22,160	26,628
				0488	KAMAKWA	Muthuaini,Munungaini,Gitathani,Kamakwa,Kinunga,Kihatha Sub Location of Nyeri County	26,419	26,628
Kirinyaga	Mwea	100	190,512					26,628
				0489	Wamumu	Wamumu Sublocation of Kirinyaga County.	17,881	26,628
				0490	Thiba	Thiba and Nguka Sublocation of Kirinyaga County.	23,219	26,628
				0491	Kangai	Kambuini, Kathiga, Mathingaini and Kithiriti Sublocations of Kirinyaga County.	25,509	26,628
				0492	Nyangati	Kangu, Kamigua (part), Kirimara, Nyangati and Riagicheru Sublocations of Kirinyaga County.	27,439	26,628
				0493	Kangai	Kambuini, Kathiga, Mathingaini and Kithiriti Sublocations of Kirinyaga County.	25,509	26,628
				0494	Nyangati	Kangu, Kamigua (part), Kirimara, Nyangati and Riagicheru Sublocations of Kirinyaga County.	27,439	26,628
				0495	Mahiga-ini	Mahiga-ini and Gathigiriri Sublocations of Kirinyaga County.	13,271	26,628

County	Constituency	Constituency No.	Population Census (2009)	County Assembly Ward No.	County Assembly Ward Name	Description	Approx. Population(2009 Census)	County Assembly Ward Population Quota
				0496	Kiarukungu	Kiarukungu Sublocation of Kirinyaga County.	31,645	26,628
	Gichugu	101	124,672					26,628
				0497	Baragwi	Mikarara, Rukenya, Ruambiti, Gatu, Raimi and Thimu Sublocations of Kirinyaga County.	28,355	26,628
				0498	Kabara	Mutige, Gachigi, Njuku, Ngiroche and Kiritini Sublocations of Kirinyaga County.	30,161	26,628
				0499	Karumandi	Thumaita, Kiaruri, Guama and Kariru Sublocations of Kirinyaga County.	23,902	26,628
				0500	Ngariama	Thirikwa, Nyangeni, Rung'eto and Kabari (Ngariama) Sublocations of Kirinyaga County.	18,064	26,628
				0501	Njukiini	Kanjuu, Ngerwe, Mirichi and Ngirambu Sublocations of Kirinyaga County	24,190	26,628
	Ndia	102	99,515					26,628
				0502	Mkure	Mukure, Kagio-ini, Kanyokora and Gitaku Sublocations of Kirinyaga County.	26,119	26,628
				0503	Kiinec	Kiangai, Ruiru, Nguguini, Kibingoti, Kianjang'a and Maitharui Sublocations of Kirinyaga County.	31,454	26,628
				0504	Sagana	Nyangio, Mukui, Thigirichi, Gacharu and Sagana Sublocations of Kirinyaga County.	27,943	26,628
				0505	Muthithi	Kithumbu, Kinyaga, Kabiriri, Rukanga and Kiandegwa Sublocations of Kirinyaga County.	38,393	26,628

County	Constituency	Constituency No.	Population Census (2009)	County Assembly Ward No.	County Assembly Ward Name	Description	Approx. Population(2009 Census)	County Assembly Ward Population Quota
	Kirinyaga Central	103	113,355					26,628
				0506	Inoi	Ndimi, Kariko, Thaita, and Mbeti Sublocations of Kirinyaga County.	17,387	26,628
				0507	Mutira	Kabar(Mutira), Kaguvu, Kagumo, and Kirunda Sublocations of Kirinyaga County.	23,359	26,628
				0508	Kanyekine	Ndimi,Nduini, Kanyei, Ngaru, Kianjege Kathare and Kiaga Sublocations of Kirinyaga County.	32,333	26,628
				0509	Kerugoya	Kaguyu(Kerugoya), Kimandi, Kaitheri, and Karia Sublocations of Kirinyaga County.	30,336	26,628
Murang'a	Kangema	104	11 2,5 80					26,628
				0510	Kanyenya- ini/Kiruri	Comprise of Wanjerere, Tuthu, Kihoya, Kiambogo, Kanyenyaini, Githiga, Gitugu and Rwathia SubLocations	30,861	26,628
				0511	Muguru/Iyego	Comprise of Kiarathe, Gakira, kanorero, Watuha, Gikui, Githunguri, Gacharaigu and Nyakahura SubLocations	34,524	26,628
				0512	Muraranda/Gat haithi	Comprise of Gatuya, Kaganda, Gathaithi, Theri, Murarandia, Ichichi, Kiruri and Karurumo SubLocations	35,320	26,628
								26,628
	Mathioya	105	108,074					26,628
				0513	Kiru	Kairo, Kiambuthia, Kanjama, Kiriaini, Kanjama, Kagumoini, Kora and Gitugi Sub-locations	30,383	26,628

County	Constituency	Constituency No.	Population Census (2009)	County Assembly Ward No.	County Assembly Ward Name	Description	Approx. Population(2009 Census)	County Assembly Ward Population Quota
				0514	Kamacharia	Runyeki, Kambara, Gakuyu, Geitwa/Mugeka, Gathuku-ini, Thuita, Kairi, Kamune and Kamacharia Sub-locations	46,142	26,628
				0515	Njumbi	Chui, Ngutu, Karung'e, Mihuti, Nyakianga, Gikoe, Gatunguru, Kagongo, Gacharageini and Kiamuturi Sub-locations	31,507	26,628
	Kiharu	106	125,707					26,628
				0516	Wangu	Kahuti, Wangu, Kirogo and Wanjengi Sub-Locations	20,509	26,628
				0517	Gatundu	Kahuro, Gatundu and Gatheru Sub-locations	17,511	26,628
				0518	Mugoiri	Comprise of Kiria and Mirichu Sublocations	16,949	26,628
				0519	Mbiri	Muchungucha, Gikandu and Mukangu Sub-locations	17,252	26,628
				0520	Township	Comprise Njogu-ini, Karuri, Mukuyu and Maragi sub-locations	31,452	26,628
				0521	Rurii	Kigongo, Rurii and Nyakihai Sub-locations	13,533	26,628
				0522	Gikindi	Githuri, Minira, Kambirwa Sublocations	15,072	26,628
	Kigumo	107	123,766					26,628
				0523	Kahumbu	Kandani, Gakuyu, Mugomoini, Githembe, Kahariro and Githima Sub-locations	29,830	26,628
				0524	Muthithi	Kagurumo, Gikarangu, Munguini, Kiahiti, Muthithi and Kirere	30,515	

County	Constituency	Constituency No.	Population Census (2009)	County Assembly Ward No.	County Assembly Ward Name	Description	Approx. Population(2009 Census)	County Assembly Ward Population Quota
						Sub-locations		26,628
				0525	Kigumo/Kibage	Kariua/Githaiti, Mukuria/Gacharage, Marumi, Iriguini and Gachocho Sub-locations	26,600	26,628
				0526	Kangari	Mariira, Makomboki, and Kangare Sub-locations	29,195	26,628
				0527	Kinyona	Kinyona, Gacharage and Kamukabi Sub-locations	20,432	26,628
	Maragwa	108	152,272					26,628
				0528	Wempa	Wempa, Kimorori and Gathungururu Sub-locations	32,365	26,628
				0529	Makuyu	Kirimiri, Gakungu, and Makuyu Sub-locations	26,910	26,628
				0530	Kambiti	Mihang'o, Kariaini, Kambiti, Maragua Ridge, Maranjau and Kamuiru Sub-locations	21,195	26,628
				0531	Kamahuha	Saba Saba, Kaharati, Kamahuha, Iganjo and Samar Sub-Locations	27,088	26,628
				0532	Ichagaki	Kianjiru-ini, Ichageki and Gikomora Sub-locations	20,354	26,628
				0533	Nginda	Comprise of Itaaga, Kaharo, Irembu, Gakoigo, Mbugua and Gathera Sub-Locations	24,360	26,628
	Kandara	109	156,663					26,628
				0534	Ngararia	Comprise of Gakarara, Kawendo, Naroo and Ng'araria Sub- Locations	22,983	26,628

County	Constituency	Constituency No.	Population Census (2009)	County Assembly Ward No.	County Assembly Ward Name	Description	Approx. Population(2009 Census)	County Assembly Ward Population Quota
				0535	Muruka	Comprise of Kiranga/Muruka, Nguthuru and Gatitu Sublocations	23,535	26,628
				0536	Kagundu-ini	Comprise Kariti, Kagunduini, Githunguri, Kabati and Gitura Sub- Locations	28,847	26,628
				0537	Gaichanjiru	Kagumoini, Mariaini, Ngurweini, Gaichanjiru and Kagira Sub- Locations	22,171	26,628
				0538	Ithiru	Kiiri, Karimamwaro/Gakui, Githuya and Kaguthi Sub-Locations	22,204	26,628
				0539	Ruchu	Comprise of Mung'aria/Mukangu, Githumu/Gichagi-ini and Gituru Sublocations	20,927	26,628
	Gatanga	110	163,597					26,628
				0540	Ithanga	Ngelelia, Kaguku and Kiathanini Sub-locations	65,382	26,628
				0541	Kakuzi	Gituamba(kakuzi), Kinyangi, Nanga and Thuthua sublocations	31,144	26,628
				0542	Mugumo-ini	Mwitingiri, Gathambara, Kigio, Ithangarari and Mugumoini Sub- location	17,582	26,628
				0543	Kihumbu-ini	Mukurwe/thuita, Mukarara, Kihumbuini and Kiunyu/Gituamba Sub-locations	10,377	26,628
				0544	Gatanga	Comprise of Gatura, Kiriaini, Chomo, Kirwara and Gatanga Sublocations	19,638	26,628
				0545	Kariara	Kiarutara, Mbugiti, Ndakaini, Kigoro, Gitiri and Ndunyu Chege Sub-Locations	19,474	26,628
Kiambu	Gatundu	111	114,180					

County	Constituency	Constituency No.	Population Census (2009)	County Assembly Ward No.	County Assembly Ward Name	Description	Approx. Population(2009 Census)	County Assembly Ward Population Quota
	South							26,628
				0546	Kiamwangi	Kiamwangi, Kigongo, Nembu,Gathage and Kahunguini Sublocations of Kiambu County.	26,170	26,628
				0547	Kiganjo	Mundoro, Gachika, Ndundu, Handege,Kiganjo, Gatitu and Kiamworia Sublocations of Kiambu County.	30,631	26,628
				0548	Ndarugo	Kirangi, Munyu-ini, Gacharage, Karatu, Gitwe, Karinga and Ritho Sublocations of Kiambu County.	25,282	26,628
				0549	Ngenda	Ituru, Wamwangi, Kirangari, Kimunyu and Githunguchu Sublocations of Kiambu County.	32,097	26,628
	Gatundu North	112	100,611					26,628
				0550	Gituamba	Mataara, Gitumbua Kiriko, Ngorongo and Kanyoni Sublocations of Kiambu County.	22,463	26,628
				0551	Gathaithi	Kieni, Gakoe, Kamunyaka, Njahi Mwimuto, Gathaithe and Gatei Sublocations of Kiambu County.	18,890	26,628
				0552	Kamwangi	Kamwangi, Nguna, Kairi, Karuri, and Muirigo sublocations of Kiambu County.	20,490	26,628
				0553	Mang'u	Nyamangara, Miteero, Mukurwe, Mangu, Gatukuyu and Makwa Sublocations of Kiambu County.	26,785	26,628
	Juja	113	169,655					26,628
				0554	Gitothua	Ruiru Sublocation of Kiambu County.	41,596	26,628
				0555	Murera	Mugutha Sublocation of Kiambu County.	15,886	

County	Constituency	Constituency No.	Population Census (2009)	County Assembly Ward No.	County Assembly Ward Name	Description	Approx. Population(2009 Census)	County Assembly Ward Population Quota
				0556	Theta	These Sould action of Viewbor Country	22.124	26,628
				0556	Ineta	Theta Sublocation of Kiambu County.	23,134	26,628
				0557	Juja	Kiaora Sublocation of Kiambu County.	21,896	26,628
				0558	Witeithie	Komo and Witeithie Sublocations of Kiambu County.	25,777	26,628
				0559	Kalimoni	Kalimoni Sublocation of Kiambu County.	19,861	26,628
	Thika Town (New)	114	136,579					26,628
				0560	Township	Kariminu and Biashara Sublocations of Kiambu County.	29,442	26,628
				0561	Kamenu	Komu sublocation of Kiambu County.	36,672	26,628
				0562	Hospital	Majengo Sublocation of Kiambu County.	17,194	26,628
				0563	Gatuanyaga	Munyu and Gatuanyaga Sublocations of Kiambu County.	11,614	26,628
				0564	Ngoliba	Ngoliba Sublocation of Kiambu County.	11,636	26,628
	Ruiru (New)	115	179,887					26,628
				0565	Biashara	Viwanda/Biashara Sublocation of Kiambu County.	37,580	26,628

County	Constituency	Constituency No.	Population Census (2009)	County Assembly Ward No.	County Assembly Ward Name	Description	Approx. Population(2009 Census)	County Assembly Ward Population Quota
				0566	Gatongora	Gatongora Sublocation of Kiambu County.	13,807	26,628
				0567	Kahawa/Sukari	Kahawa Sukari Sublocation of Kiambu County.	8,744	26,628
				0568	Kahawa Wendani	Kahawa Wendani Sublocation of Kiambu County	16,711	26,628
				0569	Kiuu	Kiuu sublocation of Kiambu County	46,351	26,628
				0570	Mwiki	Mwiki sublocation of Kiambu County	44,760	26,628
				0571	Mwihoko	Mwihoko sublocation of Kiambu County	11,934	26,628
	Githunguri	116	147,763					26,628
				0572	Githunguri	Gathangari and Githunguri Sublocations of Kiambu County.	24,352	26,628
				0573	Githiga	Gitiha, Githiga, and Matuguta Sublocations of Kiambu County.	17,785	26,628
				0574	Ikinu	Ikinu, Kiaibabu, Ngemwa, Rioki, and Giathieko Sublocations of Kiambu County.	28,110	26,628
				0575	Kimothai/Nge mwa Ward	Kaujai, Kiambururu, Kiruathi, Nyaga and Mbari ya Igi Sublocations of Kiambu County.	26,823	26,628
				0576	Karatina	Gathugu, Karatina, Kibichoi and Thuita Sublocations of Kiambu County.	26,777	26,628
	Kiambu	117	116,465					

County	Constituency	Constituency No.	Population Census (2009)	County Assembly Ward No.	County Assembly Ward Name	Description	Approx. Population(2009 Census)	County Assembly Ward Population Quota
	(New)							26,628
				0577	Ting'ang'a	Ting'ang'a, Kagongo, Anmer, Kamiti and Riabai Sublocations of Kiambu County.	34,086	26,628
				0578	Ndumberi	Ndumberi, Kihingo and Karunga Sublocations of Kiambu County.	35,048	26,628
				0579	Township	Kiambu Sublocation of Kiambu County.	7,893	26,628
				0580	Technology	Kiamumbi and Thindigua Sublocations of Kiambu County.	19,346	26,628
	Kiambaa	118	137,286					26,628
				0581	Cianda	Cianda, Kawaida, Kanunga and Ngegu Sublocations of Kiambu County.	28,984	26,628
				0582	Karuri	Njiku, Kiambaa, Karuri and Gathanga Sublocations of Kiambu County.	44,100	26,628
				0583	Ndenderu	Karura, Ndenderu, Wangunyu, Mahindi Sublocations of Kiambu County.	22,365	26,628
				0584	Ruaka	Muchatha, Njoro and Ruaka Sublocations of Kiambu County.	31,502	26,628
				0585	Gachie	, Kihara and gachie Sublocations of Kiambu County.	36,877	26,628
	Kabete	119	116,132					26,628
				0586	Gitaru	Gitaru, Kanyariri, and Chura sublocations of Kiambu County.	29,177	26,628

County	Constituency	Constituency No.	Population Census (2009)	County Assembly Ward No.	County Assembly Ward Name	Description	Approx. Population(2009 Census)	County Assembly Ward Population Quota
				0587	Muguga	Muguga, Kahuho and Ruku Sublocations of Kiambu County.	27,527	26,628
				0588	Nyadhuna	Nyadhuna, Karangari, Karura and Gathiga Sublocations of Kiambu County.	28,771	26,628
				0589	Kabete	Lower Kabete and Kibichiku Sublocations of Kiambu County.	30,657	26,628
	Kikuyu (New)	12 0	149,697					26,628
				0590	Karai	Karai, Gikambura and Gitiba Sublocations of Kiambu County.	20,420	26,628
				0591	Nachu	Nachu, Renguti, Kari aaand Lusigetti Sublocations of Kiambu County.	18,655	26,628
				0592	Sigona	Kerwa, and Sigona Sublocations of Kiambu County.	26,823	26,628
				0593	Kikuyu	Kikuyu and Thogoto Sublocations of Kiambu County.	32,422	26,628
				0594	Kinoo	Kinoo Sublocation of Kiambu County.	27,082	26,628
				0595	Uthiru	Uthiru Sublocation of Kiambu County.	24,295	26,628
	Limuru	121	131,132					26,628
				0596	Bibirioni	Bibirioni Sublocation of Kiambuu County.	21,202	26,628
				0597	Limuru Central	Limuru Town and Kimirithu Sublocations of Kiambu County.	21,676	

County	Constituency	Constituency No.	Population Census (2009)	County Assembly Ward No.	County Assembly Ward Name	Description	Approx. Population(2009 Census)	County Assembly Ward Population Quota
								26,628
				0598	Ndeiya	Nduini, Tieikunu, Nderu and Thigio Sublocations of Kiambu County.	26,387	26,628
				0599	Limuru East	Mabroukie, Kiawaroga, and Karabaini Sublocations of Kiambu County.	28,348	26,628
				0600	Ngecha	Ithanji, Rironi, Gatimu, Ngecha kabuki and Red Hill Sublocation of Kiambu County.	33,509	26,628
	Lari	122	123,895					26,628
				0601	Kinale	Kamae, Kamkombo-ini, Kinale, and Mukeu Sublocations of Kiambu County.	26,007	26,628
				0602	Kijabe	Kijabe, Magina, Mbau-ini, Bathi, and Kambaa Sublocations of Kiambu County.	27,612	26,628
				0603	Nyanduma	Kajare, Nyanduma and Kagwe Sublocations of Kiambu County.	23,454	26,628
				0604	Gatamaiyo	Matimbei, Kagaa, kamburu and Kamchege Sublocations of Kiambu County.	18,951	26,628
				0605	Kirenga	Escarpment, Kirenga, Kigithirioni, Gitwamba, Lari Settlement, Nyambari, and Gitithia Sublocations of Kiambu County.	27,871	26,628
Turkana	Turkana North	123	129,087					26,628
				0606	KAERIS	Kaeris Nadung'a,Nakalale,Kang'akipur,Kanukurdio,Losajait Sub Locations of Turkana County	26,241	26,628

County	Constituency	Constituency No.	Population Census (2009)	County Assembly Ward No.	County Assembly Ward Name	Description	Approx. Population(2009 Census)	County Assembly Ward Population Quota
				0607	LAKEZONE	Kataboi,Lomekui,Katiko,Nachukui,Kokuselei,Riokomor,Lowaren gak,Kanamkuny Sub Locations of Turkana County	28,976	26,628
				0608	LAPUR	Natoo,Lokitaung,Kachoda,Karebur,Nabulukok,Todonyang,Koku ro,Sasame,Napeikar,Liwan, Sub Locations of Turkana County	24,718	26,628
				0609	KAALENG	Milima Tatu,Kakelae,Loitanit,Nalita,Lokolio,Kaalem,Katome, Sub Locations of Turkana County	30,337	26,628
				0610	KIBISH / NAITA	Karach II,Loruth Ezekon,Koyasa,Lokomarinyang,Kibish,Naita,	25,753 -	26,628
						Natapar,Kaitede,Karach I,Loruth Eskon, Sub Locations of Turkana County	20,700	26,628
	Turkana West (New)	124	245,327					26,628
				0611	LORENG	Loito,Katelemot,Tubalany,Loritit,Loreng,Namorukirionok Sub Locations of Turkana County	37,561	26,628
				0612	NADAPAL / KAKUMA	Namorung'ole, Nadapal Sub Locations of Turkana County	15,870	26,628
				0613	NADAPAL / LOPUR	Lopur Sub Locations of Turkana County	38,211	26,628
				0614	KAKUMA / PELEKECH	Namon,Lopusiki,Kobuin,Lokore,Tarach Sub Locations of Turkana County	34,672	26,628
				0615	LOSAU / SONGOT	Lokangae,Lotikipi,Lowarin,Songot,Lokodule Sub Locations of Turkana County	25,030	26,628

County	Constituency	Constituency No.	Population Census (2009)	County Assembly Ward No.	County Assembly Ward Name	Description	Approx. Population(2009 Census)	County Assembly Ward Population Quota
				0616	KALOBEYEI	Kalobeyei, Natiira,Lonyuduk,Nalapatui,Oropi Sub Locations of Turkana County	18,272	26,628
				0617	LOKICHOGIO	Lokichogio, Lokariwon Sub Locations of Turkana County	29,267	26,628
				0618	NANAAM / MOGILA	Nanaam,Lomeyan,Lopiding,Mogila Sub Locations of Turkana County	34,805	26,628
	Turkana Central	125	134,674					26,628
				0619	KERIO/KAN G'IRISAE	Kang'irisae,Nakoret,Nakurio,Kerio,Kakimat,Kang'agetei, Nadoto, Sub Locations of Turkana County	45,798	26,628
				0620	KANG'ATOT HE NAPEPETI	Naoros,Lomopus,,Lochor Ekeny,Namukuse, Napeteti Sub Locations of Turkana County	53,327	26,628
				0621	KOLOKOL /KAPUA NAMADAK	Namadak, Kalokol,Kapua Sub Locations of Turkana County,	42,172	26,628
				0622	KAWALATHE / KENYATTA	Lodwar Town, Sub Location of Turkana County	59,857	26,628
				0623	KANAMKEM ER / NAPUU	Nawoitolog, Loreg'elup Sub Locations of Turkana County	24,957	26,628
	Loima(New)	126	119,932					26,628
				0624	KOTARUK /LOBEI	Kotaruk,Naipa,Lokipetot Areng'an,Kalemunyang Sub Locations of Turkana County	31,629	26,628

County	Constituency	Constituency No.	Population Census (2009)	County Assembly Ward No.	County Assembly Ward Name	Description	Approx. Population(2009 Census)	County Assembly Ward Population Quota
				0625	TURKWEL	Turkwel,Lopei,Napeikar,Tiya,Lorugum,Kapus,Nandapal,Kawalat he,,Lomeyan,Nchuro Sub Locations of Turkana County	47,399	26,628
				0626	LOIMA	Puch,Namoruputh,Lochor-Ekuyen,Lochor Edome Sub Locations of Turkana County	19,848	26,628
				0627	LOKIRIAMA / LORENGIPPI	Loya,Loima,Lodwat,Nakurio,Kaemanik,Atalokamusio,Lokiriama, Lochor –Alomala Sub Locations of Turkana County	27,469	26,628
	Turkana South	127	135,913					26,628
				0628	KALAPATA	Loperot, Kalapata, ,Nakaalei Sub Locations of Turkana County	23,509	26,628
				0629	KAPUTIR	Kainuk,Kakong,Loyapat,Lorokon,Nakwamoru,Kalomwae Sub Locations of Turkana County	23,650	26,628
				0630	KATILU	Kalemngorok,Katilu,Lokapel,Kanaodon Sub Locations of Turkana County	33,393	26,628
				0631	LOBOKAT	Lopii,Kochodin Lochiar Sub Locations of Turkana County	21,948	26,628
				0632	LOKICHAR	,Kapese, ,Lochwangamatak,Napusumoru Sub Locations of Turkana County	33,413	26,628
	Turkana East	128	90,466					26,628
				0633	KAPENDO / NAPEITOM	Ekipor,Silale,Kapendo,Nadome,Lomelo,Katir, Napeitom,Kamuge,Ngilukia Sub Locations of Turkana County	17,966	26,628

County	Constituency	Constituency No.	Population Census (2009)	County Assembly Ward No.	County Assembly Ward Name	Description	Approx. Population(2009 Census)	County Assembly Ward Population Quota
				0634	KATILIA	Elekea, Paragati, Katilia Sub Locations of Turkana County	20,983	26,628
				0635	LOKORI / KOCHODIN	Lokori,Kang'itit,Lotubae,Lopii,Lokwamosing,	11,363	26,628
						Kakulit,Lochakula,Kochodin Sub Locations of Turkana County		26,628
West Pokot	Kapenguria	129	109,584					26,628
				0636	CHEPKIPEGH	Shalpough,Chepkopech,Chesira,Naramach,Cheptung'uny,Korella ch,Senetwo,Ngileyo,Chepkechir,Kochar , Sia Sub Locations of West Pokot County	19,732	26,628
				0637	ENDUGH	Simat,Psapai,Ketiam,Tompul,Cheptram,Ptoyo,Krich,Tunoyo,Ruk ei,Nakwijit,Merur,Tamarukwo,Kesot,Chewarany,Kasitei Sub Locations of West Pokot County	19,530	26,628
				0638	MISKWONY	Miskwony ,Chemakeu,Chesira (Miskwony),Empoasis Sub Locations of West Pokot County	6,817	26,628
				0639	KANYARKWA T	Simatwa,Poole,Mtembur,Chepkram,Serewo,Kamayech,Cheptuya, Mortome,Lokomoi,Kreswo,Katikomor,Adurkoit,Kitelakapal,Kon gelai,Simatwa Sub Locations of West Pokot County	21,978	26,628
				0640	KAPENGURIA	Komoi, Kisiaunet,Suku,Kaprom,Tilak,Chemochoi,Kamatira,Lityei,Tartar, Kamatira,	66,683	26,628

County	Constituency	Constituency No.	Population Census (2009)	County Assembly Ward No.	County Assembly Ward Name	Description	Approx. Population(2009 Census)	County Assembly Ward Population Quota
						Mwotot, Chewoyet, Keringet, Psigirio, Kapsuruni, Talau, Chepkoti , Kaibos, Kapkatet Sub Locations of West Pokot County		
	Sigor	130	115,852					26,628
				0641	TANGASIS	Kamelel,Kapsang'ar,Kaptabuk,Tangasia,Tapach,Kokwopsis,Cheb on,Sina, Kaptabuk Sub Locations of West Pokot County	23,129	26,628
				0642	ORTUM	Nyakulian ,Parua,Pusoi,Chepkoriong,Sebit,Kale,Kerelwa,Nyarpat,Kokwoten dwo,Ortum,Yayaw,Wakorr Sub Locations of West Pokot County	41,799	26,628
				0643	CHEPARTEN	Kapsait,Chesubet,Kapkanyar,Mbayai,Chepartein,Meshau,Mokoyo n,Kabichbich Sub Locations of West Pokot County	16,697	26,628
				0644	KAPSEI / KACHOK	Konyao,Kapyen,Kamketo,Karokou,Korpu,Sirwach, Kasei Sub Locations of West Pokot County	32,696	26,628
				0645	LOKITANYAL A / KALAPATA	Alale,Naruoro,Amakuriat,Kalapata,Mekuyu,Sasak,Lotugum,Nauya pong Sub Locations of West Pokot County	25,627	26,628
	Kacheliba	131	156,011					26,628
				0646	SUAM	Kanyeru,Kopulio,Nakuyan,Karon,Kacheliba,Ng'eng'chwa Sub Locations of West Pokot County	23,223	26,628

County	Constituency	Constituency No.	Population Census (2009)	County Assembly Ward No.	County Assembly Ward Name	Description	Approx. Population(2009 Census)	County Assembly Ward Population Quota
				0647	KODICH	Lochir,Orolwo,Karemongrok,Cherangen,Karameri Sub Locations of West Pokot County	16,956	26,628
				0648	KAPSEI / KACHOK	Konyao,Kapyen,Kamketo,Karokou,Korpu,Sirwach, Kasei Sub Locations of West Pokot County	32,696	26,628
				0649	LOPETI / KIWAWA	Kaptolomwo,Ompollon,Kamunono,Lopet,Mbaru,Chepropogh, Sub Locations of West Pokot County	10,057	26,628
				0650	AKORET/CH EMORONGIT /KASES	Kases,Pcholio,Kamunai,Kopito,Lorsuk,Kola,Kodil,Akoret	14,955	26,628
	Pokot South (New)	132	101,327					26,628
				0651	TANGASIS	Kamelel,Kapsang'ar,Kaptabuk,Tangasia,Tapach,Kokwopsis,Cheb on,Sina, Kaptabuk Sub Locations of West Pokot County	23,129	26,628
				0652	ORTUM	Nyakulian ,Parua,Pusoi,Chepkoriong,Sebit,Kale,Kerelwa,Nyarpat,Kokwoten dwo,Ortum,Yayaw,Wakorr Sub Locations of West Pokot County	41,799	26,628
				0653	CHEPRERIA	Morpus, Sobukwo, Soka Sub Locations of West Pokot County	7,977	26,628
				0654	CHEPARTEN	Kapsait,Chesubet,Kapkanyar,Mbayai,Chepartein,Meshau,Mokoyo n,Kabichbich Sub Locations of West Pokot County	16,697	26,628

County	Constituency	Constituency No.	Population Census (2009)	County Assembly Ward No.	County Assembly Ward Name	Description	Approx. Population(2009 Census)	County Assembly Ward Population Quota
				0655	SOOK	Simotwo,Tonoyon,Chepkono ,Siyoi,Kapchila,Paraywa,Kosulol,Tampatai Sub Locations of West Pokot County	23,907	26,628
Samburu	Samburu West	133	59,801					26,628
Camburu	West	155	57,001	0656	BARGOI /EL- BARTA	Masikita,Suyan,Marti,Ngilai,Bendera,Baragoi,Naling'angor Sub Locations of Samburu County	13,675	26,628
				0657	KAWAP / NACHOLA	Nachola,Nakuparat,Terter Lonyangaten,Losurkoi,Nakweny Sub Locations of Samburu County	10,625	26,628
				0658	NDOTO / ARSIM	Latakweny,Nguronit,Loikumkum,Illaut,Arsim,	12,479	26,628
				0659	NYIRO	Lkotikal,Uaso Rongai,Simale,South Horr,Tuum,Parkati,Ijuk,Loonjorin,Lkayo Sub Locations of Samburu County	17,051	26,628
	Samburu North (New)	134	105,052					26,628
				0660	LODOKEJEK	Mugur,Kirimun,Garma,Lodokejek,Mbarigon,Lonkaitolia,Imisigiy oi Sub Locations of Samburu County	11,917	26,628
				0661	SUGUTAMAR MAR	Logorate,Suguta Marmar,Longewan,Amaiya,Nasur,Limolog Sub Locations of Samburu County	11,905	26,628
				0662	BAAWA / OPIROI	Moru,Baawa,Ikiroriti,Nauneri,Ibukoi,Mabati,Opiroi,Lorrok- Iolmong,o Sub Locations of Samburu County	13,805	26,628

County	Constituency	Constituency No.	Population Census (2009)	County Assembly Ward No.	County Assembly Ward Name	Description	Approx. Population(2009 Census)	County Assembly Ward Population Quota
				0663	MARALAL	Maralal Town,Ledero,Ikoroto,Shabaa,Ng'ari,Milimani, Ipartuk Sub Locations of Samburu County	36,755	26,628
				0664	LOOSUK	Ngejumuny,Sirata Oirobi,Lemisigiyo,Loosuk,Tinga,Malaso,PuraSub Locations of Samburu County	13,732	26,628
				0665	BARSALOI / ANGATA NANYOKIE	Lulu,Morijo,Soit Naibor,Barsoi,Loibashai,Angata Nyokie, Sub Locations of Samburu County	16,938	26,628
				0666	MARTI / PORRO	Seketet ,Mugur,Siambu,Lporowuai / Malaso , Morua – Akiring, Kalele,Lokorkor Sub Locations of Samburu County	7,833	26,628
	Samburu East	135	59,094					26,628
				0667	WASO	Archer's Post,Lerata,Lasesia,Sere-Olipi,Ndonyo Wuasin Sub Locations of Samburu County	15,489	26,628
				0668	WAMBA WEST	Lpus Leluai,Ngutuk Ong'iron,Remot,Sesia,Lengei,Ltrimin,Lpus, Nkaloni, Resim Sub Locations of Samburu County	12,440	26,628
				0669	WAMBA EAST	Lpashe,Koiting,Wamba,Matakwani,Golgoltim,	19,221	26,628
				0670	WAMBA NORTH	Nkare Narok,Lorrok-Onyokie,Raraiti,Swani,Lmarmaroi, Sub Locations of Samburu County	8,364	26,628
Trans Nzoia	Kwanza	136	170 916					26,628
				0671	Kapkoi	Kapkoi,Kolongolo and Keiyo	33,317	26,628

County	Constituency	Constituency No.	Population Census (2009)	County Assembly Ward No.	County Assembly Ward Name	Description	Approx. Population(2009 Census)	County Assembly Ward Population Quota
				0672	Kwanza	Kwanza, Amuka	26,139	26,628
				0673	Kapomboi	Kapomboi,Kobos, Kapsitwet, Namanjalala	26,943	26,628
				0674	Sinyerere	Kaisagat, Karaus, Sinyerere	25,890	26,628
	Endebess (New)	137	91 192					26,628
				0675	Chepchoina	Twiga, Kaptega, Kiptogot	36,485	26,628
				0676	Endebess	Chorlim, Endebes	23,338	26,628
				0677	Matumbei	Matumbei, Mubere	31,369	26,628
	Saboti	138	218 809					26,628
				0678	Kinyoro,	Teldet, Kinyoro, Kipyoiwan	28,909	26,628
				0679	Matisi	Grassland, Kipsongok, Matisi	35,050	26,628
				0680	Tuwani	Tuwani	29,129	26,628
				0681	Saboti	Saboti, Kiboroa	34,988	26,628
				0682	Machewa	Machewa	19,999	*

County	Constituency	Constituency No.	Population Census (2009)	County Assembly Ward No.	County Assembly Ward Name	Description	Approx. Population(2009 Census)	County Assembly Ward Population Quota
				0.000	0.11		24.420	26,628
				0683	Sikhendu	Sikhendu	24,129	26,628
				0684	Nabiswa	Nabiswa	38,731	26,628
	Kiminini (New)	139	168 557					26,628
				0685	Kiminini	Kiminini	33,764	26,628
				0686	Waltaluk	Kapkoi Sisal	40,377	26,628
				0687	Sirende	Sirende	23,677	26,628
				0688	Hospital	Milimani and Naisambu	30,234	26,628
				0689	Kibomet	Bidii	21,498	26,628
	Cherangani	140	169 283					26,628
				0690	Kapsara	Kapsara, Kapolet, Biribiriet	18,362	26,628
				0691	Sitatunga	Sitatunga	26,364	26,628
				069 <mark>2</mark>	Kimoson	Kimoson	25,257	26,628

County	Constituency	Constituency No.	Population Census (2009)	County Assembly Ward No.	County Assembly Ward Name	Description	Approx. Population(2009 Census)	County Assembly Ward Population Quota
				0693	Motosiet	Motosiet, Nzoia	33,185	26,628
				0694	Cherangani	Kaptumbo, Kapkarwa,Geta,Kiptoi,Kachibora	36,556	26,628
				0695	Chepsiro	Kibuswa,Kapsigilai,Milimani,Top Suwerwa	34,818	26,628
Uasin Gishu	Soy	141	234,910					26,628
				0696	KADIWA / KAPSUSWA	Kamukunj (Part),Kuinet sub Location of Uasin Gishu County	30,142	26,628
				0697	SOY	Soy ,Kong'asis sub Location of Uasin Gishu County	19,076	26,628
				0698	KIPSOMBA	Kipsomba Kapsang sub Location of Uasin Gishu County	30,326	26,628
				0699	KOISAGAT	Lolkinyei,Koisagat (Part) sub Location of Uasin Gishu County	23,853	26,628
				0700	ZIWA	Ziwa,Kerotet,Sirikwa,Segero, Sub Location of Uasin Gishu County	19,183	26,628
				0701	MATUNDA	Matunda sub Location of Uasin Gishu County	25,068	26,628
				0702	MOI'S BRIGDE	Moi's Bridge Sub Location of Uasin Gishu County	30,769	26,628
				0703	BARSOMBE	Barsombe,Chepterit,Kapng'etuny, Koisagat (Part) Sub Location of Uasin Gishu County	33,216	26,628
	Turbo	142	156,745					

County	Constituency	Constituency No.	Population Census (2009)	County Assembly Ward No.	County Assembly Ward Name	Description	Approx. Population(2009 Census)	County Assembly Ward Population Quota
	(New)							26,628
				0704	Ngenyilel	chepsaita and osorongai sub locations of Uasin Gishu County	30,805	26,628
				0705	Tapsagoi	tapsagoi,turbo,kaptebee and kapkong sub location of Uasin Gishu County	30,515	26,628
				0706	Kamagut	sosiani and leseru sub locations of Uasin Gishu County	28,330	26,628
				0707	Kamukunji	Kilombe,Kilimani and kamukunji sub location of Uasin Gishu County.	53,194	26,628
				0708	Kapyemit	kapyemit sublocation of Uasin Gishu County	15,090	26,628
	Moiben	143	138,409					26,628
				0709	Karuma/meibek i	meibeki,kapsiliot,cheplaskei,uswo,kaplolo,sosiyo and kapsubere sub location of Uasin Gishu County.	28,722	26,628
				0710	Moiben	moiben,toloita,merewet and torochmoi sub location of Uasin Gishu County	23,100	26,628
				0711	Sergoit	kelji, chepkoilel and sergoit sub location of Uasin Gishu County	16,220	26,628
				0712	Tembelio	cheburbur,kimoning,kamaua,kaptuktuk,tuiyo-luk,elgeyo border and kapkei sub location of Uasin Gishu County.	28,021	26,628
				0713	Kimumu	sigot and kimumu sub location Uasin Gishu County.	42,346	26,628
	Ainabkoi (New)	144	103,042					26,628

County	Constituency	Constituency No.	Population Census (2009)	County Assembly Ward No.	County Assembly Ward Name	Description	Approx. Population(2009 Census)	County Assembly Ward Population Quota
				0714	Kapsoya	kapsoya sub location of Uasin Gishu County.	33,438	26,628
				0715	Kaptagat	lotonyok,tendwo,kipsinende,kongasis,kileges,cheptigit,kapsundei,s ongich,chepkongony and chesogor sub locations of Uasin Gishu County.	43,132	26,628
				0716	Ainabkoi/Olare	tilol,kaplelach,chepngoror,koiluget,kapkeno,burnt forest,tingwa,ndanai,kapsengwet,kapngetuny and siliboi sub location of Uasin Gishu County.	33,431	26,628
	Kapseret (New)	145	141,813					26,628
				0717	Simat/Kapseret	simat,lemook and chepkatet sub locations of Uasin Gishu County.	31,030	26,628
				0718	Kipkenyo	langas sub location of Uasin Gishu County	93,436	26,628
				0719	Ngeria	kabongo,songoliet and kaplelach sub location of UasinGishu County	17,437	26,628
				0720	Megun	megun and ndubeneti sub locations of Uasin Gishu County.	9,328	26,628
	Tarakwa	146	119,2 60					26,628
				0721	Racecourse	langas sublocation of Uasin Gishu County	25,556	26,628
				0722	Cheptiret/Kipch amo	saroiyot,lungut,mugondoi,kaptumo,cheptiret and emekwen sublocation of Uasin Gishu County.	27,657	26,628
				0723	Tulwet/Chiyat	kesses,tulwet,koisagat,lingwai and tarakwa sub location of Uasin	44,668	

County	Constituency	Constituency No.	Population Census (2009)	County Assembly Ward No.	County Assembly Ward Name	Description	Approx. Population(2009 Census)	County Assembly Ward Population Quota
						Gishu County.		26,628
				0724	Tarakwa	kipkurere, lainguse and kesses sub location of Uasin Gishu County	21,379	26,628
Elgeyo- Marakwet	Marakwet East	147	78 749					26,628
				0725	Kapyego	Kesom, Kapyego, Kararia, Segut, kamasia, Cheptobot, Chemworor	19,864	26,628
				0726	Sambirir	Kapkuto, Nyirar, Maina, Metipsoo, Chesoi, kipyebo, Mogil, Chukor, Chesetan, Lukuket, Kombases, Muruber,Kisoka, Enou, Rocho, Kimuren, Tuturung, Chesio	18,778	26,628
				07 2 7	Endo	Kaben, Marich, barkelat, Talai, Kisiwei, Kasemoi, Sagat, Sibow, Kakiptul, Olot, Ketut, Kapkondot	18,181	26,628
	Marakwet West	148	108 374					26,628
				0728	Lelan	Chemosong, Chorwo, kaptalamwa, kapkochur, Kimnai, Kapchepsar	13,822	26,628
				0729	Sengwer	Kapterit, Kipsambach, Korongoi, Kapcherop, Kipsiro,Kakisonga, kamoi, Kibuga	17,415	26,628
				0730	Cherang'any	Chebai, Kibigos, Tenden, Koitugum, kaptiony, kokwongi	16,304	26,628
				0731	Chebororwa	Yemit, Busieso, kabelio, Kamanin, Kondabilet, Jemunada, Cheptongei	17,351	26,628
				0732	Moiben/kapsow ar	Kilima, Nerkwo, Chebiemit, Sumbeiywet, Kapsumai, Kapsowar	22,632	26,628

County	Constituency	Constituency No.	Population Census (2009)	County Assembly Ward No.	County Assembly Ward Name	Description	Approx. Population(2009 Census)	County Assembly Ward Population Quota
				0733	Arror	Kipsaiya, Sisiya, Resim, Chepkum, Kapchemuta, Arror, Niwai, Kobuswo, Sangurur, Tuiyobei, Koitilial.	17,490	26,628
	Keiyo North	149	73 715					26,628
				0734	Kamariny	Kaplamai,Kapkessum,Sergoit,Kiptabus,Katalel,Kipsoen,Cheling wa,Kapteren and Kapkoi.	18,760	26,628
				0735	Tambach	Kapchelal,Chgilet,Kaptum,Kobulwo,Kibendo,Kamoingon,Siroch and Anin.	19,591	26,628
				0736	Rimoi	Rimoi,Kessup,Setek,Kapterik and,Kipka	15,930	26,628
				0737	Kapchemutwa	Kapkatui,Bugar,Kapkonga,Sing'ore,Chebokokwa,Mindililwo and Iten Township	21,003	26,628
	Keiyo South	150	109 160					26,628
				0738	Kaptarakwa	Chebior, Kitany, Kaptarakwa, Mokwo, Kaptagat	14,230	26,628
				0739	Marichor	Kiptulos, Kapkenda, Flax, Cherota, Chepkorio, Lelboinet, Kamelil, Samich	19,400	26,628
				0740	Soy	Kabito, Chebinyiny, Chepsigot, Epke, Cheptebo, Rokocho, Emsea, Changach, Sego, Muskut, Morop, Chop, turesia	20,886	26,628
				0741	Chepkorio	Kapcheptek, Kipsaina, Mwen, Kapchebelel, Kabiemit, Cheboen, Kipriria	15,710	26,628
				0742	Tumeiyo	Chepsirei, Koimur, Tumeiyo, Ketigoi, Tambul, Kapkitony, Kipkomwo, Tumeiyo, Chepkosom, Chepkumum	17,399	26,628

County	Constituency	Constituency No.	Population Census (2009)	County Assembly Ward No.	County Assembly Ward Name	Description	Approx. Population(2009 Census)	County Assembly Ward Population Quota
				0743	Metkei	Kapchorua, Kamwosor, Kombatich, Kimamet, Kiptengwer, Kipsaos, Enego, Kocholwo, Tugumoi, Kabirirsus, Salawa, Molol, Kapsokom	21,535	26,628
Nandi	Tinderet	151	77 055					26,628
				0744	Chemase	Chemursoi,Kibisem,Kibgong and Kapkuong	8,711	26,628
				0745	Kapsimatwo	Tumbul, Chemelil, Kimwani, Chepsire, Barasendu, Kibwareng, Kaps imatwo, Chematich, Matema, Chepsangor and Kiptegat.	17,535	26,628
				0746	Songhor/Soba	Taunet,Songhor,Sokosik,Kibukwo,Cherendo,Kabirer,Matambach ,Kabutiei,Kaplelach,Gotnelel,Kimatkei,Tebeson,Senetwo,Sigoria, Kamilet,Kapkitany,Mombwo,Cheptonon,Soba River and Mbogovale.	39,247	26,628
				0747	Tinderet	Tinderet, Chemamul, Chebangang, Kipyaor, Kabikwen, Kipsiwo, Chepkemel, Toroton, Tereno, Kapsokio, Kapkoros, Kisoga, Anaipngetuny, Ngatipkong, Kapsoen, Meteitei and Setek.	37,166	26,628
				0748	Kapbwareng	Koibarak,chebara,kereri,kenyor,chepkuny,kapkeben	27,905	26,628
	Aldai	152	157 967					
		102	137 707	0750	Kapbwareng	Koibarak,chebara,kereri,kenyor,chepkuny,kapkeben	27,905	26,628
				0750	Terik	Kapsenger,kapkerer, kesengei, kapsamoch, chepkurgung	20,465	26,628

County	Constituency	Constituency No.	Population Census (2009)	County Assembly Ward No.	County Assembly Ward Name	Description	Approx. Population(2009 Census)	County Assembly Ward Population Quota
				0751	Kemeloi- maraba	Tibing'ot, kapkemich,mugen,kamimei,chebugundi,kaptumek,tirikwo, kongoro,mogoiywo,chepsiria	33,989	26,628
				0752	Kabwareng/che bilat/ndurio	Kapsagawat,kiptaruswo,chebilat,chepketemon,kibwareng,eboi,sa mitui,chepketemon,kesogon	22,522	26,628
				0753	Kaptumo-kaboi	Chepkong'ony, ibanja,kamarich,kaboi,mugundoi,kapsoo,mosombor	24,464	26,628
				0754	Koyo	Keburo,koyo,toret moi,kapsoiyo,ndurio,sarma,kapkolei,uruogoi,kimolwo,kabuson,ka borogin,kapsaos	23,922	26,628
	Nandi Hills (New)	153	122 459					26,628
				0755	Nandi Hills	Kirondio,Chemomi,Soiyet,Keteng,Kaplelmet,Kimolonik,Chebar us,Ketbarak,Samoei,Kapngetuny,Sinendet,Kipsamoo,Kosoiywo,T ururo,Kipsebwo,Kalel,Kbote,Kapkoros,Kaptien,Cheptililik and Cheboin.	35,444	26,628
				0756	Chepkunyuk	Kipkeigei,Mogobich,Kipkoimet,Tartar,Kapchuryai,Choimim,Siw o,ChebilatKipsergech,Nduroto,Chepkunyuk,Kibabet,Kipkoror,Ki ibiok,Lelwak,Oldoldol,Tigityo,	24,760	26,628
				0757	Ollessos	Keben,Koilot,Sochoi,Lolduga,Kapkorio,Ollessos,Mogoon,Chepn getuny and Cheptuingeny	30,742	26,628
				0758	Kapchorua	Serengonik,Kapkembur,Chepkoiyo,Temso,Siret,Taito,Kipchamo, Cheptabach,Kipkorom,Kapchorua,Sirwa and Kelbui.	22,551	26,628
				0759	Sangalo-Kaptel	Kamwega, sangalo,kipsamoite,kaptel,kombe	30,364	26,628

County	Constituency	Constituency No.	Population Census (2009)	County Assembly Ward No.	County Assembly Ward Name	Description	Approx. Population(2009 Census)	County Assembly Ward Population Quota
	Emgwen North	154	167 117					26,628
				0760	Chemundu/Ka ptildil	Kamoiywo,talai,saniak,chepkober,sironoi,kimngeru,baraton,kaptil dil	33,247	26,628
				0761	Kosirai	Kapkongorwo,lelmokwo,ainamoi,itigo,kiboswa,ndonyo ngatia,mutwot,tebeson,cheptarit,kokwet,ndaptabwa,mosoriot,mat eget,kosirai,belekenya,segut,chepterit,kamonjil,lelboinet,ngechek,k ipchunu	24,879	26,628
				0762	Kapsabet	Kapng'etuny, kapsabet town	20,468	26,628
				0763	Kiptuiya	Kiptuiya, kaptobongen,kapchorwa	24,879	26,628
	Emgwen South (New)	155	63 937					26,628
				0764	Chepkumia	Chepkumia and Cheboite	21,283	26,628
				0765	Kapkangani	Chepsonoi, Tindinyo and Kiborgok	23,994	26,628
				0766	Kamobo	Kiminda,Meswo,Kamobo and Kamurguiywo	33,347	26,628
				0767	Kilibwoni	Kipsotoi,Kipsigak,Kapkeruge,ChesuweKabirirsang,Underit,Kima am,Kipture,Irimis,Kaplamai,Kapsumbeiywo,Kapchemoiywo,Kapt agunyoTiryo,Arwos,KaptendonKilibwoni,Kaplonyo,Kapchepsir, Kapchumba,Kiptenden,Tulon,Kapnyeberai,Emdin,Terige,Songoli	26,946	26,628

County	Constituency	Constituency No.	Population Census (2009)	County Assembly Ward No.	County Assembly Ward Name	Description	Approx. Population(2009 Census)	County Assembly Ward Population Quota
						et,Kiplorok,Lolminingai,Kabore and Ndubeneti.		
	Mosop	156	164 430					26,628
				0768	Chepterwai	Kamasai,Soimining,ChepterwaiCheptonon,Teresia and Cheptilil.	13,849	26,628
				0769	Surungai	Surungai,Koiban,Kipng'oror,Ngoroin,Kapkoimur, and Kapkenyoloi	20,651	26,628
				0770	Kipkaren	Sarora,Kapserton,Laboret,Ngenilel,Kipkaren Salient,Chepkemel.	19,991	26,628
				0771	Kebulonik/Kur gung	Cheplelaibei,Kebulonik,Rubet,Kurgung,Kamungei,Kaptich and Kapsabaot	20,188	26,628
				0772	Kabiyet	Chemnoet,Kapkagaron,Kamasia,Lolkeringet,Cheptuiyet,Kabiyet Township,Ndulele,Kaiboi and Koisolik	22,697	26,628
				0773	Ndalat	Kabiemit,Kapkatet and Kaplemur	16,736	26,628
Baringo	Baringo East	157	133,189					26,628
				0774	Tiriko Ward	Comprised of Ng'aina, Mirgisi, Ng'oron, Angoritiang, Kulol, Akoret and Kapedo North Sublocations of Baringo County.	16,271	26,628
				0775	Kolowa ward	Comprised of Kolowa, Barbello, Chepkererat, Tilingwo, Loiwat, and Kipnai Sublocations of baringo County.	19,499	26,628

County	Constituency	Constituency No.	Population Census (2009)	County Assembly Ward No.	County Assembly Ward Name	Description	Approx. Population(2009 Census)	County Assembly Ward Population Quota
				0776	Ribkwo Ward	Comprised of Maron, Nginyang West, Kositei, Sereton, and Chesakam Sublocations of Baringo County.	12,929	26,628
				0777	Silale Ward	Comprised of Kapedo East, Nakoko, and Losikiriamoi Sublocations of baringo County.	13,649	26,628
				0778	Loiyamorok Ward	Comprised of Nginyang East, Paka, Kokore, Loruk-Kongasis Sublocations of Baringo County.	15,024	26,628
				0779	Tangulbei Ward	Comprised of Orus, Tangulbei, Nakorete, Kechii, Chemoigut and Korosi Sublocations of Baringo County.	17,251	26,628
				0780	Churo ward	Comprised of Putere, Amaya, Churo, Tebelekwo, and Kaptuya Sublocations of Baringo County.	21,227	26,628
	Baringo North	158	93,789					26,628
				0781	Lawan	Ayatya, Marigut, Kuikui, Kaptiyomwa, Balwesa, Konoo, Kasaka and Kapkoiwa Sublocations of Baringo County.	17,056	26,628
				0782	Kabar Tonjo	Keturwo, Katibei, Muchukwo, Kapluk, Tiloi, Kaptum, Sumeiyon, Kaimugul Lelian and Tiriondonin Sublocations of Baringo County.	22,640	26,628
				0783	Baratum	Taimon, Akorian, Koroto, Kasisit, Kipcherere, Kapchepkor, Kaptere, Mosop, Kapkiamo and Tirmionin Sublocations of Baringo County.	20,488	26,628
				0784	Kipsaramani	Loruk,Sibilo,Rondimin, Barkatei Sublocations of Baringo County.	10,768	26,628
				0785	Ngoroba	Kinyachi, Kapturo, Kalabata, Baratabwa, Kesumet, Atiar, Terik, and Tuluk Sublocations of Baringo County.	11,851	26,628

County	Constituency	Constituency No.	Population Census (2009)	County Assembly Ward No.	County Assembly Ward Name	Description	Approx. Population(2009 Census)	County Assembly Ward Population Quota
	Baringo Central	159	89,174					26,628
				0786	Kabarnet Soi Ward	Comprised of Lelmen, Kapyemit, Salawa, Kimoso, Sironoi, Kiboino, Moloi, Segutin, Kewanoi and Kapchepterit Sublocations of Baringo County.	23,430	26,628
				0787	Sacho Ward	Comprised of Kaptunoi, Saimet, Kapkelewa, Kaptrioni, Koibarak, Ochi, Kibei, Kaplel, Kisitani, Kabarak, Tiboiwa, Kapcherebet, Kapronya, Karurumbompsoo, and Sagasaki Sublocations of Baringo County.	19,340	26,628
				0788	Tenges Ward	Comprised of Euti, Kisonei, Tuluongoi, tebei, Tenges, Timunoi, and Bekibon Sublocations of Baringo County.	11,983	26,628
				0789	Kabarnet East Ward	Comprised of Koriema, Kimalel, Sabor, Kibingori, Kabusa, Koitilioni, Chebunyur, Kapkiai, Tiriony, Kaptich, Sosioni and Sirwet Sublocations of Baringo County.	12,237	26,628
				0790	Kabarnet West Ward	Comprised of Kaptumo, Sogon, Moigutiwo, Riwo, Seretunin, Morop, Chebano, Kinyo, Kapsolo/Borowonin and Kituro Sublocations of Baringo County.	23,817	26,628
	Mochongoi	160	73,177					26,628
				0791	Margat ward	Comprised of Perkerra, yatoi, Endao, Salabani, and Meisoi Sublocations of Baringo County.	24,739	26,628
				0792	Ng'ambo Ward	Comprised of Ng'ambo, Sintaani, Ilng'arua, Longewan, Kailer, Eldume, Kaptombes, Mbechot, Maji Ndege, Chelaba, Kapkuikui Sublocations of Baringo County.	17,041	26,628

County	Constituency	Constituency No.	Population Census (2009)	County Assembly Ward No.	County Assembly Ward Name	Description	Approx. Population(2009 Census)	County Assembly Ward Population Quota
				0793	Mochongoi Ward	Comprised of Chebinyiny, Kasiela, Mochongoi, Kamnarok, Kamailel, Kimoriot and Kapkecher Sublocations of Baringo County	21,894	26,628
				0794	Mukutani Ward	Comprised of Rugus, Mukutani, Ngeleche, Arabal, Logumgum and Kiserian Sublocations of Baringo County.	9,503	26,628
	Mogotio	161	60,959					26,628
				0795	Mogotio Ward	Comprised of Sore, Sirwa, Kaburgei, Kapterit, Koitebes, Rosoga, Nguberet, Chemongoch, Kipsogon and Mogotio Sublocations of Baringo County.	23,547	26,628
				0796	Kamar Ward	Comprised of Kaplelwo, Radad, Molos, Kamar, Molo Sirwe, Kimose, Cheberen, Kabogor, Emining, Oterit, and Chemoinoi Sublocations of Baringo County.	19,437	26,628
				0797	Ol Lokwe Ward	Comprised of Maji Moto, Chebirebei, Waseges, Kiribot, Nyalibuch, kabuswo, kamasi, Kabargei, Ng'endalel, Kisanana, Koisaran, Oldebes, Chomiek, Mugurin, Mukuyuni, Turkulu Sublocations of Baringo County.	17,975	26,628
	Eldama Ravine	162	105,273					26,628
				0798	Mogotio Ward	Comprised of Sore, Sirwa, Kaburgei, Kapterit, Koitebes, Rosoga, Nguberet, Chemongoch, Kipsogon and Mogotio Sublocations of Baringo County.	23,547	26,628
				0799	Kamar Ward	Comprised of Kaplelwo, Radad, Molos, Kamar, Molo Sirwe, Kimose, Cheberen, Kabogor, Emining, Oterit, and Chemoinoi Sublocations of Baringo County.	19,437	26,628

County	Constituency	Constituency No.	Population Census (2009)	County Assembly Ward No.	County Assembly Ward Name	Description	Approx. Population(2009 Census)	County Assembly Ward Population Quota
				0800	Ol Lokwe Ward	Comprised of Maji Moto, Chebirebei, Waseges, Kiribot, Nyalibuch, kabuswo, kamasi, Kabargei, Ng'endalel, Kisanana, Koisaran, Oldebes, Chomiek, Mugurin, Mukuyuni, Turkulu Sublocations of Baringo County.	62,289	26,628
Laikipia	Laikipia West	163	100,361					26,628
1				0801	Ol moran	Ol Moran,Ndonyoloip,Dimkom,Mwenje,Mithiga and mwenje sublocations	49,207	26,628
				0802	Rumuruti Township	Maundu Meri,Ndurumo,and Rumuruti Township sublocations	20,543	26,628
				0803	Kinamba	Mweje, Mithiga,	28,102	26,628
				0804	Muhotetu	Muhotetu,Karaba,Kabage,Melwa,Thigio and Kiambogo sublocations	30,738	26,628
				0805	Oljabet	Kaiti,Oljabet,Siron sublocations	23,916	26,628
				0806	Ngoru	Ngoru,Shamanei,Losogwa,Maina,Ndunyu and manguo sublocations	15,466	26,628
	Laikipia East	164	200,056					26,628
				0807	Ngobit	Withare, Wiyumire, Kariguni and Muhonia sublocations	13,795	26,628
				0808	Lamuria	Comprise Lamuria sublocation	12,214	26,628
				0809	Tigithi	Matanya,and Marura sublocations	21,549	

County	Constituency	Constituency No.	Population Census (2009)	County Assembly Ward No.	County Assembly Ward Name	Description	Approx. Population(2009 Census)	County Assembly Ward Population Quota
								26,628
				0810	Majengo	Thingithu,Ntukuruma and Majengo sublocations	42,620	26,628
	Laikipia North	165	98,81 0					26,628
				0811	Ol Moran	Lonyiek,Magadi,Kirimon and Sisian (Ol Maisor)	12,966	26,628
				0812	Segera	Impala,Segena,Rugutu,and Ngareng'iro sublocations	10,794	26,628
				0813	Naibor	Naibor,Umande and Ethi sublocations	8,499	26,628
				0814	Ewaso	Ewaso,Ilimotiok,Tura,Lipolei,Mumonyot,Seek,Kurikuri,Makurian, Aljijo,Sieku,Ngarendare,and Sang'a sublocations	27,437	26,628
Nakuru	Molo	166	124,438					26,628
				0815	Mariashoni	kiptunga,kitiro and ndosua sub location of Nakuru County	12,454	26,628
				0816	Elburgon	arimi,elburgon amd mutamaiyu sub locations of Nakuru County	43,438	26,628
				0817	Turi	turi south,turi north and kiambiriria sub location of Nakuru County	25,448	26,628
				0818	Molo	matumaini,molo town and kabianga sub location of Nakuru County	37,844	26,628
	Njoro (New)	167	178,180					26,628

County	Constituency	Constituency No.	Population Census (2009)	County Assembly Ward No.	County Assembly Ward Name	Description	Approx. Population(2009 Census)	County Assembly Ward Population Quota
				0819	Mau Narok	siapei and kianjoya sub locations of Nakuru County	35,429	26,628
				0820	Mauche	chebitet,kipkembu,kiptulel,lelechwet,loitopes,mauche,siriat,tachasi s and teret sub locations of Nakuru County.	34,044	26,628
				0821	Kihingo	bagaria,lusiru,milimani and naishi sub locations of Nakuru County.	14,404	26,628
				0822	nesuit	misipei, nesuit and sigotic sub location of Nakuru County.	13,488	26,628
				0823	Lare	sinendet,pwani,nduleve,lare and gichobo sub location of Nakuru County.	17,862	26,628
				0824	Njoro	Mukungugu and Njoro	47,750	26,628
	Naivasha	168	246,056					26,628
				0825	Biashara	karati sub location of Nkuru County.	8,302	26,628
				0826	Hellsgate	Mirera sub location of Nakuru County	39,209	26,628
				0827	Lake View	Lakeview sub location of Nakuru County.	20,082	26,628
				0828	Mai mahiu	satelight,mahi mahiu and longonetsub location of Nakuru County.	29,796	26,628
				0829	Kongoni	satelight,mahi mahiu and longonetsub location of Nakuru County.	45,672	26,628
				0830	Maeilla	of kongoni and maeilla sub location of Nakuru County	13,324	

County	Constituency	Constituency No.	Population Census (2009)	County Assembly Ward No.	County Assembly Ward Name	Description	Approx. Population(2009 Census)	County Assembly Ward Population Quota
								26,628
				0831	Olkaria	o f Olkaria sub location of Nakuru County.	25,437	26,628
				0832	Naivasha East	muninga and maraingishu sub location of Nakuru County.	18,691	26,628
				0833	Viwanda	sokoni sub location of Nakuru County.	45,543	26,628
	Gilgil (New)	169	130,187					26,628
				0834	Gil Gil	Gilgil sub location of Nakuru County	47,603	26,628
				0835	Kiambogo	kiambogo and elementaita sub location of Nakuru County.	27,504	26,628
				0836	Mbaruk	maruk,kongasis and eburo sub location of Nakuru County	33,395	26,628
				0837	Malewa West	karati,tarambete,kipkonyo,mndabibi and moidabi	31,175	26,628
				0838	Murindat	langalanga,gitare and kanunga sub location of Nakuru County.	21,685	26,628
	Kuresoi South	170	115,435					26,628
				0839	Amalo	chepakundi,kaplamai,kiptaragon,sinendet and amalo sub locations of Nakuru County.	21,086	26,628
				0840	Kapsimbeiywo	barget,chebaraa,kapsimbeiywo,keringet,milimet,ribot,silibwet and siwot sub locations of Nakuru County	20,628	26,628

County	Constituency	Constituency No.	Population Census (2009)	County Assembly Ward No.	County Assembly Ward Name	Description	Approx. Population(2009 Census)	County Assembly Ward Population Quota
				0841	Kiptagit	ainamoi,arurwet,cheboti,chepwet,emitik,irongo,kapugunot,kiptagi chi and koiseguth sub locations of Nakuru County.	35,073	26,628
				0842	Tinet	chemaner,chepalungu,kapnanda,kipsonoi,tegat and tinet sub locations of Nakuru County.	51,218	26,628
	Kuresoi North (New)	171	124,050					26,628
				0843	Kiptororo	kuresoi,kongoi,onemare,chemtach,tulwet and kikewa sub location of Nakuru North County.	41,668	26,628
				0844	Nyota	nyota,langwenda,mawingo,sollat,mungweny,ikumbi,cheptagun and obumbu sub locations of Nakuru Town	35,377	26,628
				0845	Sirikwa	sectotes and sirikwa sub location of Nakuru County.K	17,042	26,628
				0846	Kamara	mau samit,kamara,sarambei,koige,mau and sinendet sub location of Nakuru County	29,963	26,628
	Subukia	172	95,322					26,628
				0847	Munanda	subukia East and munanda sub locations of Nakuru County.	17,598	26,628
				0848	Subukia	subukia west and wei sub location of Nakuru County.	10,926	26,628
				0849	Kabazi/mogama no	Nyadundo,rugongo and kabazi sub location of Nakuru County.	43,049	26,628
	Rongai	173	142,499					

County	Constituency	Constituency No.	Population Census (2009)	County Assembly Ward No.	County Assembly Ward Name	Description	Approx. Population(2009 Census)	County Assembly Ward Population Quota
								26,628
				0850	Kiamunyi	rongai,kamungeyi and menengai sub locations of Nakuru County.	28,628	26,628
				0851	Makongeni	arutani,adhinai,banita,lomolo and makutano sub locations of Nakuru County.	21,438	26,628
				0852	Rongai	kampi ya moto west ,langinet, moricho and visoi sub locations of Nakuru County	24,905	26,628
				0853	Ngata/bororo	ngata ,borr and sumeek sub location of Nakuru County.	35,450	26,628
				0854	Solai	solai,chemasis, and nyamamidhi sub location of Nakuru County.	32,078	26,628
	Bahati (New)	174	137,784					26,628
				0855	Dundori	lanet/dondori sub location of Nakuru County.	24,316	26,628
				0856	Kabatini	wendo and kabatini sub location of Nakuru County	29,629	26,628
				0857	Kiamaina	kirima and kiamaina sub locations of Nakuru County.	31,345	26,628
				0858	Lanet/Umoja	Lanet /Umoja sub locations of Nakuru County.	28,011	26,628
				0859	Bahati	ndugira,chania and bahati sub locations of Nakuru County.	24,483	26,628
	Nakuru Town West	175	168,602					26,628

County	Constituency	Constituency No.	Population Census (2009)	County Assembly Ward No.	County Assembly Ward Name	Description	Approx. Population(2009 Census)	County Assembly Ward Population Quota
				0860	Barut	baruti west and baruti east sub location of Nakuru County.	15,737	26,628
				0861	London	afraha and vianda sub location of Nakuru County	12,955	26,628
				0862	Kaptembwa East	kaptembwa sub location of Nakuru County	82,699	26,628
				0863	Kaptembwa West	viwanda sub location of Nakuru County	16,239	26,628
				0864	Rhoda	Rhoda sub location of Nakuru County	23,821	26,628
				0865	Shaabab	viwanda sub location of Nakuru County.	17,151	26,628
	Nakuru Town East	176	140,822					
				0866	Bondeni	afraha and baharini sub location Nakuru County	18,833	26,628
				0867	Kivunbini	baharini and lanet sub location of Nakuru County.	20,574	26,628
				0868	Langalanga	baharini sub location of Nakuru County.	31,723	26,628
				0869	Menengai	Lanet and afraha sub location of Nakuru County.	25,426	26,628
				0870	Nakuru East	Lanet sub location of Nakuru County.	19,276	26,628
Narok	Kilgoris	177	178,895					

County	Constituency	Constituency No.	Population Census (2009)	County Assembly Ward No.	County Assembly Ward Name	Description	Approx. Population(2009 Census)	County Assembly Ward Population Quota
				0871	Kilgoris Central	nakuyana,naronyo,olbosoito,olomismis,olesentu,oltanki,osupuko and poroko sub location of Narok County.	23,281	26,628
				0872	Kilgoris East	abosse,kapkoros,njipiship and olo masani sub location of Narok County	24,821	26,628
				0873	Kilgoris South	angat barikoi,enkoperiai,longorian,mashangwa,oldonyorok and olkiloriti sub location of Narok County.	18,998	26,628
				0874	Kilgoris West	langata osain,enoosaen,ildolisho,ilpashire,isampin,mapashi,masurura,mooi ta,narolong,inkarau,oldanyati oluntare and sikawa sub locations of Narok County.	31,998	26,628
				0875	Lepolosi	endoinyonkopit,ilmashuki,lepolosi,olalui,olreko,olo chani,osinoni and shankoye	19,122	26,628
				0876	Megwara	kapune,nimegwara,oronkai,romosha and shartuka sub locations of Narok County	18,201	26,628
	Emurua Dikirr (New)	178	95,637					
				0877	Pussangi	pussangi,uloololo and sitoka sub location of Narok County.	5,290	26,628
				0878	Ilkerin	emuru adikiir,soit naibua,ilkerin	26,357	26,628
				0879	Ololmongo	ololmongi and kerinkani sub locations of Narok County	8,068	26,628
				0880	Emarti	emarti,kapsasien and ntulele sub location of Narokk County.	22,576	26,628

County	Constituency	Constituency No.	Population Census (2009)	County Assembly Ward No.	County Assembly Ward Name	Description	Approx. Population(2009 Census)	County Assembly Ward Population Quota
	Narok North	179	153,147					
				0881	Narok Town	narok town and oleleshwa sub locations of Narok County	47,517	26,628
				0882	Olposimuru	entiani,ilkiani,ilkeremisho,ilmoleliani,iltuati,kamurar,naituyupaki,n kokolani,olengape,olmariko,olokurtho,olongoi and olpusimur sub locations of Narok County.	33,972	26,628
				0883	Olokurto	sub locations of Narok County.	41,080	26,628
				0884	Olorropil	empatipat,enengetia,isonkoro,kisiriri,olchoro,oloropil,palkarara and topoti sub locations of Narok County.	40,717	26,628
				0885	Sakutiek	enaibor ajijik,eleiser,ilekaiki,olkinyei,sakutie and siapei sub locations of Narok County.	29,817	26,628
								26,628
	Narok East (New)	180	97,863					26,628
				0886	Sagamian	mogoyuet, sagamien and tendewet sub locations of Narok County	21,057	26,628
				0887	Sagoo	enkaroni and sago sub location of Narok County.	28,743	26,628
				0888	Mulot	mulot and kuto sub locations of Narok County.	21,850	26,628
				0889	llmotiok	ochoro-oirua,ngiito and iilmotiok sub locations of Narok County	17,813	26,628

County	Constituency	Constituency No.	Population Census (2009)	County Assembly Ward No.	County Assembly Ward Name	Description	Approx. Population(2009 Census)	County Assembly Ward Population Quota
				0890	Enelrai	rongema and enelrai sub locations of Narok County	12,209	26,628
	Narok South	181	219,981					26,628
				0891	Naroosura	oloiroua,olenkulo,oldonyo-rash,ntuka,nkimpa,naroosura,maji moto,enturoto,enkutoto,enkiu elengata-enterit sub locations of Narok County	33,372	26,628
				0892	Naikara	esoit,leshota,naikarra,olderkesi osarara sub locations of Narok County.	22,508	26,628
				0893	Entesekera	entersekera,imarrai,imartin,mausa,morijo,nkopon,olmesutie,olngar ua, and olote sub locations of Narok County	22,873	26,628
				0894	Mara	aitong,koiyaki,lemekmararainda and sekenani sub locations of Narok County	19,433	26,628
				0895	Siana	eldonyo narashi,nkineji,nkoilale,olkinyei and siana sub locations of Narok County	25,353	26,628
				0896	Melelo	Oloolunga, Melelo, endonyo Ngiro sublocations of Narokk county	35,069	26,628
				0897	Olashapani	erereti,melelo,nkoben,nkor korri,olashapani,olkeriane and ololulunga sub location of Narok County.	20,246	26,628
				0898	Nkarreta	nkareta and isoya sub location of Narok County.	41,127	26,628
	Narok West (New)	182	105,397				11,696	26,628
				0899	Suswa	kilongisa,mosiro,nkoiraroi, ,nturumeti,angat naado ,sosianolesharo,oloikarare and olulturot sub locations of Narok	16,451	26,628

County	Constituency	Constituency No.	Population Census (2009)	County Assembly Ward No.	County Assembly Ward Name	Description	Approx. Population(2009 Census)	County Assembly Ward Population Quota
						County		
				0900	Ololpironito	enaramatisshorereki,enkorika,enooseiyia,oloombokishi and olopikidongoe sub locations of Narok County	8,295	26,628
				0901	Enoosupukia	enoosupukia and keekonyoike sub locations of Narok County.	29,185	26,628
				0902	Ntulele	ntulele sub location of Narok County	16,968	26,628
Kajiado	Kajiado North	183	164,741					26,628
				0903	Kiserian	of upper matasia and olteyani sub locations of Kajiado County.	12,716	26,628
				0904	Lemolopo	lemolopo sub location of Kajiado County.	12,597	26,628
				0905	Ongata Rongai	ongata rongai sublocation of Kajiado County.	40,178	26,628
				0906	Nkaimuranya	olkeri,empakasi and kandis sub location of Kajiado County	16,006	26,628
				0907	Oloolua	kerarapon, bulbul and oloolua sub location of Kajiado County	25,190	26,628
				0908	Ngong	kibiko and township sub location of Kajiado County.	25,724	26,628
	Kajiado Central	184	123,988					26,628
				0909	Lorngosua	ruanche and lorngosua sub location of Kajiado County.	5,885	

County	Constituency	Constituency No.	Population Census (2009)	County Assembly Ward No.	County Assembly Ward Name	Description	Approx. Population(2009 Census)	County Assembly Ward Population Quota
								26,628
				0910	Matapato	olkeriai,emotoroki,llbissil,iipartimaro,olepolos and olmoleliani sub location of Kajiado County.	30,419	26,628
				0911	Oloopurupurana	iseuri,majengo and inkewachani sublocation of Kajiado County	4,101	26,628
				0912	Dalalekutuk	olgirra,pelewa,olemurkat,kikurro,orinie,enkorika,malilima,orinie,i mpiro and isaijiloni sub location of Kajiado County.	14,945	26,628
				0913	Esukuta	oloiyakalani,esukuta,market,hospitalolkiloriti,kumpa,nkoile,enkaro ni,isiait and nalepo sub location of Kajiado County.	18,352	26,628
	Kajiado	105						
	East (New)	185	147,085			· · · · · · · · · · · · · · · · · · ·		26,628
				0914	Mosiro	olgumi,inkiushin,enkorika,ewuaso kedong,mosiro,emparbal,kimuka,saikeri and oloshoibor	49,972	26,628
				0915	Keekonyokie	eremit,esonorua,oltepesi,kisamis,kipeto,kisaju,lloodariak and oloyiankalani sub location of Kajiado County	24,380	26,628
				0916	Shompole	oldokko,musenke/lorngosua,entasopia,nkurman,olkiramatian,lenk obei,pakase,shompole and oloika sub location of Kajiado County.	14,766	26,628
				0917	Oldoinyonyokie	kilonito,kora,elangata waus,singiraine,emukatan,toresei and toroka sub location of Kajiado County.	15,332	26,628
				0918	Magadi	magadi and olkeri/magadi sub locations of Kajiado County	4,280	26,628
	Kajiado West (New)	186	114,002					26,628

County	Constituency	Constituency No.	Population Census (2009)	County Assembly Ward No.	County Assembly Ward Name	Description	Approx. Population(2009 Census)	County Assembly Ward Population Quota
				0919	Kenyawa	nkama,imbilin,imbuko,merrueshi,kiboko,masimba,email and sultan hamud sub locations of Kajiado County.	26,226	26,628
				0920	llmaroro	mashuuru,arroi,lesonkoyo,kiloh,erankau andemarti sub location of Kajiado County.	17,096	26,628
				0921	Kaputei North	enkirgiri,iiposolat,olturoto and kisaju/isinya sub location of Kajiado County.	22,171	26,628
				0922	Kitengela	kitengela,sholinke and oloosirkon sub locations of Kajiado County.	34,175	26,628
	Kajiado South	187	137,496					26,628
				0923	Namanga	meto,namanga and mailua sub locations of Kajiado County	22,295	26,628
				0924	Entonet	lenkisim and entonet sub locations of Kajiado County	6,274	26,628
				0925	Kimana	mbirikani and kimana sub location of Kajiado County	24,402	26,628
				0926	Olorika	olorika/kuku and mitito andei west sub location of Kajiado County.	30,898	26,628
				0927	Entarara/Olool opon	oloolopon,entarara and rombo/njukini sub location of Kajiado County.	46,973	26,628
Kericho	Kipkelion East	188	117 148					26,628
				0928	Londiani,	Jagoror, Kipsirichet, Chepkongony, Tegunot Kalyet and Saramek.	30,762	26,628
				0929	Kedowa	Kedowa,Kibiemit,Kisabo,Kimasian,Kimugul, and Kibiemit	27,459	

County	Constituency	Constituency No.	Population Census (2009)	County Assembly Ward No.	County Assembly Ward Name	Description	Approx. Population(2009 Census)	County Assembly Ward Population Quota
						Character Character Karden area Character de and		26,628
				0930	Chesinende	Chagaik,Chepsir,Cheymen,Kapkugerwet,Chesinende and Momoniat	29,705	26,628
				0931	Tendeno	Tendeno,Subukia,Sorget,Kongoni,Tuiyobei and Masaita.	22,643	26,628
	Kipkelion West (New)	189	89 442					26,628
				0932	Kokwet	Chemogoch,Kapkwen,Chesonoi,Timbilil,Kokwet and Tulwoapmoi.	30,834	26,628
				0933	Kimasian	Chepkechei,Mutaragon,Kutung,Song'onyet,Bartera,Tuiyobei(Kip segi),Leldet,Lelu and Kapkures.	26,940	26,628
				0934	Barsiele	Barsiele,Segetet,Ting'oro,Macheisok,Tombo,Kipkelion Town, and Lesirwa.	20,185	26,628
				0935	Momoniat	Siwot,Koisagat,Siret,Chepcholiet and Tugunon.	25,783	26,628
	Ainamoi	190	144 313					26,628
				0936	Kapsoit	Kenegut, Chepsoo, Chepkoinik, Sitotwet, Kapsoit and Ketitui.	24554	26,628
				0937	Ainamoi	Poiywek,Ainamoi and Kipchimchim	24,037	26,628
				0938	Kapkugerwet	Kapkugerwet and Taiywet	26,605	26,628
				0939	Chelimo	Kapsuser(Part),Kakiptui(part), and Motobo.	18713	26,628

County	Constituency	Constituency No.	Population Census (2009)	County Assembly Ward No.	County Assembly Ward Name	Description	Approx. Population(2009 Census)	County Assembly Ward Population Quota
				0940	Township	Township	36705	26,628
	Bureti	191	167 649					26,628
				0941	Roret/Kisiara .	Mabasi,Roret,Mosore,Kelelwaand Kaproret,	21,402	26,628
				0942	Tebesonik.	Ngoina,Kelunet,,Kibugat,Siongi, Tebesonik,Kitome and Kapkisara.	20,912	26,628
				0943	Cheborge/Cheb oin.	Cheborge,Kabarus,Cheboin,Ng'ororga,Kimagit,Korongoi,Kaptele and Kapsogut.	22,834	26,628
				0944	Chemosot	Chemosot,Kusumek,Lalagin,Kapkarin,Getarwet,Chemoiywa,Kab artegan,Kipkerieny and Kaminnjeiwet.	32,944	26,628
				0945	Litein	Rungun,Litein,Roronya,Chemoiben,Ngesumin,Kamanamsim,Ch ebwagan,Cheribo,Kibwastuiyo,Kaminjeiwa and Arokyet.	35,151	26,628
				0946	Cheplanget	Butuik , Tiriitab Moita and Cheplanget.	17,300	26,628
				0947	Kapkatet	Sosit and Itoik.	17,106	26,628
	Belgut	192	109 950					26,628
				0948	WALDAI	waldai Location of Bomet county	17,983	26,628
				0949	Kabianga	Chemalul, Kabianga and Mobego sublocations of Bomet county	24,260	26,628

County	Constituency	Constituency No.	Population Census (2009)	County Assembly Ward No.	County Assembly Ward Name	Description	Approx. Population(2009 Census)	County Assembly Ward Population Quota
				0950	KAPBOIT	Kaboraok and Kapkokokwon , Kaptoboit and Cheronget sublocations of Bomet county	15,691	26,628
				0951	CHALK	Kiptatan, Kipcheme and Chamogonde sublocations of Belgut County	25,894	26,628
				0952	Kipkoyan	kipkoyan, Borborwat sublocations of Bomet county	12,499	26,628
	Sigowet	193	129 837					26,628
				0953	Sigowet	Sigowet,Kebeneti and Cheptuiyet.	31,818	26,628
				0954	Kiptere	Kiptere,Kalyangwet and Iraa	23,652	26,628
				0955	Kaplelartet	Kaplelartet, Tabaita, Chepkemel and Kapsomboch.	23,652	26,628
				0956	Soliat	Kaplelach,Kipsitet,Simbi,Lekwenyi,Kapkara,Kapsorok,Motero,S oliatKamasega and Kongeren.	19470	26,628
Bomet	Sotik	194	156 589					26,628
				0957	Rongena	Rongena,Manaret,Mabwaita,Kipajit,Emityot,Tembwo,Burgei and Kipng'osos,	30,473	26,628
				0958	Chemagel	Chebilat,Monire,Chebongi,Sotik,Kapchepkoro,Kaplong and Yaganek	33,709	26,628
				0959	Kipsonoi	Kinyelwet,Kapkures,Kipsonoi,Chebole,Kinyelwet,Kapkelei,Motir et and Sigorian.	31,070	26,628

County	Constituency	Constituency No.	Population Census (2009)	County Assembly Ward No.	County Assembly Ward Name	Description	Approx. Population(2009 Census)	County Assembly Ward Population Quota
				0960	Kapletundo	Chebilat,Togomin,Chesilyot,Chebirbelek,Kapkoitim,Siroin,Kene ne,Kamungei,Balek,Kimolwet,Keronjo and Kimawit.	34,653	26,628
				0961	Abosi	Gelegele,Abosi,Kaplombol,Cheplelwa,Chepkeigei,Ndanai,Kipsin gei,Kaplomboi and Koiyet.	34,629	26,628
	Chepalungu	<i>195</i>	163 833					26,628
				096 <mark>2</mark>	Makimeny/Ko ng'asis	Kiboson, Makimeny, Koimeret, Kiriba, Segemik, Meng'wet, Kimaya	29,458	26,628
				0963	Itembe/Tulwet abmosonik	Itembe, Kabisoge, Kyogong, Kiminderit, Kapkesosio, Goitabsilibwet	31,583	26,628
				0964	Sigor	Tumoi, Nyambugo, Cheptagum, Sugumerga, Sigor, Lelaitich, Areiyet, Kapkeigei, Chepkosa, Kapsabul, Nogirwet, Lugumek	33,395	26,628
				0965	Chebunyo	Chebunyo, Kamogiboi, Tilang'ok, Kaboson, Kataret, Cheboyo, Mogor , Riborwo	38,182	26,628
				0966	Singiroi	Chepwastuiyet, Kapoleseroi, Bing'wa, Kapsuter, Kapsimba	31,215	26,628
	Bomet East (New)	196	145 412					26,628
				0967	Mugango	Merigi,Menet,Kiromwok,Nyongores,Mugango,Chepkolon,Kapsi mbiri and Chepng'aina(part)	31,123	26,628
				0968	Kembu-Tegat	Kongotik,Kaporuso,Tegat and Chepkitwal	26,992	26,628
				0969	Longisa	Kapkimolwa,Koibeyon,Samituk,Emitiot,Cheboin and Kiptulwa .	28,365	26,628

County	Constituency	Constituency No.	Population Census (2009)	County Assembly Ward No.	County Assembly Ward Name	Description	Approx. Population(2009 Census)	County Assembly Ward Population Quota
				0970	Kipreres	Olokyin,Kipreres,Ndubai,Kiplabotwa and Kapliyo.	23,272	26,628
				0971	Chemaner	Kapsigiryo,Sitotwet,Lelkatet,Chemaner Kichutmo and Chambori.	19,233	26,628
	Bomet Central (New)	<i>197</i>	155 074					26,628
				0972	Emkwen Township	Chepng'aina(part),Kapsimbiri,Motigo,Kapsimotwa,Motigo and Silibwet	28,321	26,628
				0973	Ndaraweta	Teganda,Nyongores,Kabusareand Ngainet	22,059	26,628
				0974	Singorwet	Aisaik,Kabungut,Singorwet and Sibaiyan	18,496	26,628
				0975	Chesoen	Kapkoros, Kamogoso,Kiplelji, Chesoen	28,321	26,628
				0976	Mutarakwa	Leldaet, Tarakwa, Kanusin, Solyot, Kapsang'aru	20,679	26,628
	Konoin	<i>198</i>	<i>139 114</i>					26,628
				0977	Chepchabas	Chepchabas and Chemosit	19,761	26,628
				0978	Kimulot	Chebang'ang ,Kapset,Chemalal,Kapsinendet andKapsengere	22,735	26,628
				0979	Mogogosiek/Ko iwo	Saseta,Simoti,Cheptingting,NgereritChepkochun,Mogone and Chongenwo	30,734	26,628
				0980	Kaptebeng'wet	Besiobei,Kamagomon,Kaptien,Boito,Kabiangek,Kaptembwo and	31,964	

County	Constituency	Constituency No.	Population Census (2009)	County Assembly Ward No.	County Assembly Ward Name	Description	Approx. Population(2009 Census)	County Assembly Ward Population Quota
						Chemelet.		26,628
				0981	Cheptalal/Emb omos	Kimarwandi,Siomo,Embomos,Kirimose,Terek,Kiptenden,Satiet, Kugerwet,Bosto.	33,920	26,628
KAKAME GA	Lugari	199	167,014					26,628
				0982	Mautuma	Consists of Makuyu and Mbagara Sublocations of Mautuma Location	25,082	26,628
				0983	Lugari-Marakusi	Consists of Lugari and Marakusi Sublocations of Lugari Location	31,381	26,628
				0984	Mwamba- Munyuki	Consists of Mwamba and Munyuki Sub locations of Lumakanda Location	29,955	26,628
				0985	Chekalini	Koromaiti and Musembe sublocations of Chekalini Location	19,705	26,628
				0986	Chevaywa	Kivaywa, Kiliboti and Kulumbeni sub-locations of Chevaywa Location	33,145	26,628
				0987	Lwandeti	Luandeti, Maturu, Mabuye and Mahanga Sub-locations of Luandeti Location	27,746	26,628
	Likuyani	200	125,137					26,628
				0988	Likuyani	Soy and Seregeya sub-locations of Likuyani Location	27,243	26,628
				0989	Sango	Sango and Mawe tatu sub-locations of Kongoni Location	22,853	26,628
				0990	Kongoni	Kongoni Sublocation of Kongoni Location	23,701	26,628

County	Constituency	Constituency No.	Population Census (2009)	County Assembly Ward No.	County Assembly Ward Name	Description	Approx. Population(2009 Census)	County Assembly Ward Population Quota
				0991	Moi's Bridge/Musem wa	Vinyenya, Musemwa, Moi's Bridge and Matunda Sub-locations of Nzoia Location	30,321	26,628
				0992	Sinoko	Nzoia, Mwiba, Namunyiri and Milimani sub-locations of Sinoko Location	21,019	26,628
	Malava	201	205,166					26,628
				0993	West Kabras	Shamoni, Ifwetere, Lunyinya, Burundu, Mutsuma, Sawawa, Shimuli, Lukume, Shikutse and West Lukala Sublocations	39,752	26,628
				0994	Chemuche	Musingu, Tumbeni, Masungutsa, Chimoroni, Lukhokho and Kimang'eti Sub-locations	17,737	26,628
				0995	East Kabras	Ikoli, Lwanda, Fuvale, Kakunga Sub-locations	22,659	26,628
				0996	Butali/Chegulo	Tande, Mukavakava, Butali, Shipala, Namushiya, Mahusi, Matsakha and Chebwai Sub-locations	31,876	26,628
				0997	Manda-Shivanga	Teresia, Fuvuye, Muriola, Cheptuli, Tombo, Manda and Shandiche Sub-locations	32,194	26,628
				0998	Shirugu-Mugai	Lukala, Samitsi, Malekha, Sheywe, Sundulo, Musungu, Malanga and Shivikhwa Sub-locations	31,213	26,628
				0999	South Kabras	Shamberere, Sasala, Shilongo, Chevoso, Mting'ong'o, Mukhonje, and Mwera Sub-locations	29,735	26,628
	Lurambi	202	160,229					26,628
				1000	East Butsotso	Indangalasia, Shirakalu and Murumba Sublocations	23,227	26,628

County	Constituency	Constituency No.	Population Census (2009)	County Assembly Ward No.	County Assembly Ward Name	Description	Approx. Population(2009 Census)	County Assembly Ward Population Quota
				1001	South Butsotso	Bukura, Matioli, Emukaya and Eshibeye Sublocations	17,377	26,628
				1002	Central Butsotso	Shibuli, Eshisiru and Shiyunzu Sub-locations	25,744	26,628
				1003	Sheywe	Sichirayi and Township sublocations	38,249	26,628
				1004	Mahiakalo	Mahiakalo Sub-location of Bukhungu Location	22,122	26,628
				1005	Shirere	Shirere Sub-location of Bukhungu Location	33,510	26,628
	Navakholo	203	137,165					26,628
				1006	Shinoyi – Shikomari – Esumeyia	Esumeyia, Shinoyi and Shikomari Sub-locations	25,352	26,628
				1007	Ingotse – Matiha	Matiha and Ingotse Sub-locations	22,091	26,628
				1008	Bunyala Central	Mukhweso, sirigoi, Navakholo and Buchangu Sub-locations	29,193	26,628
				1009	Bunyala East	Sivilie and Namirama Sub-locations	22,122	26,628
				1010	Bunyala West	Sidikho, Kochwa, Budonga and Lusumu Sublocations	38,407	26,628
	Mumias	204	123,094					26,628

County	Constituency	Constituency No.	Population Census (2009)	County Assembly Ward No.	County Assembly Ward Name	Description	Approx. Population(2009 Census)	County Assembly Ward Population Quota
				1011	Mumias Central Ward	Township, Lureko and Matawa Sublocations	37,214	26,628
				1012	Mumias North Ward	Ekero and Nucleus Sublocations	26,997	26,628
				1013	Etenje	Buchifwi, Emasinjira, Bukeya and Shikalame Sub-locations	35,333	26,628
				1014	Musanda	Musanda, Bungasi, Eshihaka Sublocations	23,550	26,628
	Mumias East	205	89,724					26,628
				1015	Lusheya- Lubinu- Makunga Ward	Lusheya-Lubinu-Makunga Sublocations	37,111	26,628
				1016	Khaunga- Malaha-Isongo ward	Khaunga-Malaha-Isongo ward Sublocations	28,042	26,628
				1017	East Wanga ward	Eluche and Mung'ang'a Sublocations	24,571	26,628
	Matungu	206	146,563					26,628
				1018	Koyonzo	Koyonzo, Indangalasia and Nanyeni Sublocation	35,812	26,628
				1019	Kholera	Kholera and Namulungu sublocation	28,821	26,628
				1020	Khalaba	Musamba and Khalaba Sublocation	19,778	

County	Constituency	Constituency No.	Population Census (2009)	County Assembly Ward No.	County Assembly Ward Name	Description	Approx. Population(2009 Census)	County Assembly Ward Population Quota
								26,628
				1021	Mayoni	Mayoni and Matungu Sublocation	30,584	26,628
				1022	Namamali	Namamali, Lung'anyiro, Mirere and Munami Sublocation	31,568	26,628
	Butere	207	139 , 780					26,628
				1023	MARAMA WEST	Buchenya, Lunza, Bumamu and Shitari Sublocations	31,250	26,628
				1024	MARAMA CENTRAL	Shirotsa, Shirembe, Shinamwinyuli, Ibokolo, Mutoma, Imanga and Bulafu Sub-Locations	44,717	26,628
				1025	MARENYO- SHIANDA	Muyundi, Shikunga, Buboko, Mabole, Bubala and Shianda Sub- locations	23,065	26,628
				1026	MARAMA North	Shiraha, Lukoye, Inaya, and Bushitinji Sub-locations	20,796	26,628
				1027	MARAMA SOUTH	Shiatsala, Bushieni, Masaba, Bukuti, Eshihenjera and Shibembe	19,952	26,628
	Khwisero	208	102,635					26,628
				1028	Kisa Central- Kisa North	Wambulishe, Mundeku, Emutsasa, Mundobelewa, Mwikalikha Sub-locations	36,026	26,628
				10 2 9	Mulwanda	Mulwanda, Khusiku, Mushiangubu, Shirali Sub-locations	22,457	26,628
				1030	Kisa South-Kisa East	Emalindi, Eshibinga, Mundaha, Emasatsi, Emuruba and Munjiti Sub-locations	22,292	26,628

County	Constituency	Constituency No.	Population Census (2009)	County Assembly Ward No.	County Assembly Ward Name	Description	Approx. Population(2009 Census)	County Assembly Ward Population Quota
				1031	Kisa West	Dudi, Muhaka Doho, Ebuhala, Ekomero Sub-locations	21,230	26,628
	Shinyalu	209	159,475					26,628
				1032	Kambiri	Comprise of Lubao, Bulovi, Buyangu and Ivakale Sub-locations	23,496	26,628
				1033	Murhanda	Mukulusu, Shisembe, Shiswa, Itenyi Sub-locations	28,285	26,628
				1034	Shibuye- Shing'oto	Shing'oto, Mukhango, Shiasava, Virhembe Sub-Locations	34,545	26,628
				1035	Khayega-Lugose	Shitochi, Museno, Shirulu, Lugose Sub-locations	25,003	26,628
				1036	Ilesi-Shidodo	Mukhonje, Malimili, Mugomari and Shidodo Sub-locations	30,216	26,628
				1037	Ivihiga	Kakamega Forest, Lunyu, Lukusi and Ikuywa Sublocations.	17,930	26,628
	Ikolomani	210	104,669					26,628
				1038	IDAKHO NORTH	Mutaho, Shikulu, Shiseso, Shimanyiro, Shivagala Sublocations	33,161	26,628
				1039	IDAKHO WEST	Musoli, Shibuname, Lunenere, Mukongolo and Malinya Sub- locations	23,834	26,628
				1040	IDAKHO EAST	Lirhembe, Savane, Makhokho, Shiveye, Ivonda and Shitoli sublocations	26,757	26,628
				1041	IDAKHO	Shabwali, Madivini, Kaluni, Shisejeri, Shanjetso and Lukose	20,917	

County	Constituency	Constituency No.	Population Census (2009)	County Assembly Ward No.	County Assembly Ward Name	Description	Approx. Population(2009 Census)	County Assembly Ward Population Quota
					SOUTH			26,628
VIHIGA	Vihiga	211	91,616					26,628
				1042	LUGAGA - WAMULUMA	Muhanda, Vunandi, Magui, Mbihi, Kegoye and Chambiti Sublocations	29,153	26,628
				1043	SOUTH MARAGOLI	Chageda, Ideleri, Masana and Lusiola Sub-locations	19,293	26,628
				1044	CENTRAL MARAGOLI	Emanda, Chango, Ikumba and Kidundu Sub-locations	23,370	26,628
				1045	MUNGOMA	Vigulu, Mahanga, Madzuu and Kisienye Sub-locations	19,800	26,628
	Sabatia	212	129,678					26,628
				1046	Lyaduywa/Izava	Comprise of Bukulunya Mbale, Munoywa, Demesi Lyaduywa and Mukingi Sublocations of Sabatia Constituency	25,605	26,628
				1047	West SABATIA	Comprise of Hamuyundi, Kegondi, Wanondi, Viyalo and Igunga Sublocations	20,138	26,628
				1048	CHAVAKALI	Comprise of Solongo, Walodeya, Kisatiru and Evojo Sub- locations	19,815	26,628
				1049	NORTH Maragoli	Comprise of Kigama, Kivagala, Digula, Mudete and Mulundu Sublocations	18,487	26,628
				1050	WODANGA	Comprise of Vokoli, Lusengeli, Gavudia, Gaigedi and Mambai Sub-locations	21,940	26,628
				1051	BUSALI	Comprise of Budaywa, Chamakanga, Chavogere, Kedoli, Itegero and Bugina Sub-locations	23,693	26,628

County	Constituency	Constituency No.	Population Census (2009)	County Assembly Ward No.	County Assembly Ward Name	Description	Approx. Population(2009 Census)	County Assembly Ward Population Quota
	Hamisi	213	148,259					26,628
				1052	Shiru	Jeptulu, Makuchi and Shiru Sublocations of Hamisi Constituency	22,334	26,628
				1053	GISAMBAI	Galona, Gamoi, Gavudunyi and Gimomoi Sub-locations	21,452	26,628
				1054	SHAMAKHOK HO	Jivovoli, Kisasi, Serem, Senende and Kalwani Sub-Locations	27,535	26,628
				1055	BANJA	Gasianga, Givogi, Kapsotik and Kipchekwen Sub-locations	22,535	26,628
				1056	Muhudu	Kaptech, Mulundu and Muhudu Sub-locations	16,659	26,628
				1057	TAMBUA	Gimarakwa, Ivola, Kiptaimes, Mwembe and Gamalenga Sub- Locations	18,689	26,628
				1058	JEPKOYAI	Kitagwa, Gitagwa, Givole, Kapchemugun and Tigoi Sub-locations	19,055	26,628
	Emuhaya	214	76,394					26,628
				1059	WEST BUNYORE	Comprise of Emmukola, Ebusiekwe, Embali, Emmabwi and Ebukanga Sub-Locations	24,539	26,628
				1060	CENTRAL BUNYORE	Comprise of Essunza, Emusire, Esirulo, Essaba, Ebukhaya and Em'mukhunzi Sub-locations	27,316	26,628
				1061	EAST BUNYORE	Comprise of Ebusiroli, Ebusamia, Ebunangwe, Ebukhunza, Emusutswi and Ebusiratsi Sub-Locations	29,991	26,628

County	Constituency	Constituency No.	Population Census (2009)	County Assembly Ward No.	County Assembly Ward Name	Description	Approx. Population(2009 Census)	County Assembly Ward Population Quota
	Luanda	215	108 , 675					26,628
				1062	Luanda	Comprise of Ebusikhale, Ebusiralo and Itumbu Sub-Locations	21,704	26,628
				1063	WEMILABI	Comprise of Ebulonga, Esianda, Ematsalwa, Ebukhubi, Esirabe and Ebubayi Sub-Locations	23,046	26,628
				1064	Mwibona	Comprise of Mwitubwi, Esiandumba, and Ebutanyi Sub-locations	17,360	26,628
				1065	Luanda South	Comprise of Esabalu, Maseno, Ekwanda, Ebwiranyi and Emaloba Sub-locations	19,994	26,628
				1066	Emabungo	Comprise of Ebuhando, Ebusindi, Ebusakami and Iboona Sub- Locations	21,119	26,628
BUNGO MA	Mt. Elgon	216	172 , 377					26,628
				1067	Cheptais	Chebwek, Chepkube, Cheptais and Ngachi Sublocations	28,788	26,628
				1068	Chesikaki	Chemondi, Chesikaki, Sasur and Toroso Sub-Locations	24,062	26,628
				1069	Kopsiro	Chepkurkur, Chepyuk, Emmia, Kaimugul, Korng'utuny and Kubura Sub-Locations	25,442	26,628
				1070	Kapkateny	Cheptonon, Chengeywo, Kamneru, Kapkurongo Masaek, Sacho, Terem and Toywondent	31,132	26,628
				1071	Kogit	Kogit and Kaptareiea	12,005	26,628

County	Constituency	Constituency No.	Population Census (2009)	County Assembly Ward No.	County Assembly Ward Name	Description	Approx. Population(2009 Census)	County Assembly Ward Population Quota
				1072	Kapsokwony	Bugaa, Chemses, Chemweisus, Kapsokwony, Kibuk, Kamutiong', Kibyeto, Kimobo, Koshok, Nomorio and Sambocho Sub- Locations	31,862	26,628
				1073	Kaptama	Chemoge, Chesito, Kaborom, Kaboywo, Kongit, Kaptalelio and kaptama Sublocations	31,091	26,628
	Sirisia	217	102,422					26,628
				1074	NAMWELA	Central Namwela, Menu and South Namwela	27,553	26,628
				1075	MALAKISI/So uth Kulisiru	South Kulisiru, Bukokholo, Butonge, Mwalie, Sitabicha and Tamlega Sub-locations	30,056	26,628
				1076	LWANDANYI /North Kulisiru	Machakha, North Kulisiru, Chebukuyi, Mayekwe And Wamono Sub-locations	44,813	26,628
	Kabuchai	218	141,113					26,628
				1077	Kabuchai	Kabuchai and Kisiwa Sub-locations	23,710	26,628
				1078	LUUYA	West Nalondo and Luuya Sublocations	33,523	26,628
				1079	Bwake	Comprise of North Nalondo, Bwake and Mukhweya Sub-location	27,187	26,628
				1080	CHWELE	Chwele, Sichei and Sikulu Sub-locations	32,983	26,628
				1081	MUKUYUNI	Kibichori, Kuywa and Mukuyuni	23,710	26,628

County	Constituency	Constituency No.	Population Census (2009)	County Assembly Ward No.	County Assembly Ward Name	Description	Approx. Population(2009 Census)	County Assembly Ward Population Quota
	Bumula	219	178 , 897					26,628
				1082	South Bukusu	Lunao, Bumula, Lumboka, Mateka and Muanda Sublocations	35,724	26,628
				1083	Khasoko	Kimatuni, Mabusi, Khasoko, Mungore and Namatotoa Sub- locations	33,369	26,628
				1084	Kabula	Kabula and Watoya Sub-locations	20,756	26,628
				1085	West Bukusu	Kibuke, Lwanja, Mayanja, Ng'oli and Nakhwana Sub-Locations	28,119	26,628
				1086	Kimaeti/Napara	Bitobo, Khasolo and Siyombe Sub-location	28,422	26,628
				1087	Mukwa	Kisawayi, Mukwa	14,297	26,628
				1088	Siboti	East Siboti, and Musakasa Sub-Locations	18,210	26,628
	Kanduyi	220	229, 701					26,628
				1089	Bukembe West	Ndengelwa and Namirembe Sub-Locations	20,311	26,628
				1090	Bukembe East	Comprise of North Sang'alo and Kongoli sublocation	26,749	26,628
				1091	Township	Comprise of Township Ward	19,017	26,628
				1092	Khalaba	Comprise of Khalaba Sublocation	24,499	-

County	Constituency	Constituency No.	Population Census (2009)	County Assembly Ward No.	County Assembly Ward Name	Description	Approx. Population(2009 Census)	County Assembly Ward Population Quota
				1002	Nyamasanda/T		20.070	26,628
				1093	uti	Tuti and Namasanda Sublocation of Bungoma County	29,069	26,628
				1094	Musikoma	Namasanda and South Kanduyi Sub-Location	37,933	26,628
				1095	East Sangalo	East Sang'alo and Mwikhupo Sub-Locations	32,288	26,628
				1096	Tuuti Marakaru	Tuuti and Marakaru Sub-Locations	35,781	26,628
				1097	West Sangalo	West Sang'alo and Namwacha Sublocations	33,123	26,628
	Webuye	221	113,073					26,628
				1098	Chetambe	Comprise of Mihuu and Mitikuyu sub-Locations	23,620	26,628
				1099	Ndivisi/Lugusi	Comprise of Misimo, Lutacho, Magemo and Sitabicha/Sinoko Sub-locations	33,257	26,628
				1100	Namarambi	Wabukonyi, Marinda, Misemwa and Makuselwa Sub-Locations	20,722	26,628
				1101	Webuye Township	Matulo(part), Webuye Township and Maraka Sub-Locations	35,474	26,628
	Bokoli	222	117 , 180					26,628
				110 2	Sitikho	Sitikho, Milo and Khalumuli Sublocation	30,055	26,628

County	Constituency	Constituency No.	Population Census (2009)	County Assembly Ward No.	County Assembly Ward Name	Description	Approx. Population(2009 Census)	County Assembly Ward Population Quota
				1103	Matisi/Malaha/ Matulo	Malaha, Matisi, Matulo(part) and Webuye Township(part) Sub- locations	30,367	26,628
				1104	Misikhu	Misikhu and Kituni Sublocations	31,382	26,628
				1105	Miendo/Bokoli	Bokoli, Mahanga and Miendo Sublocations	25,376	26,628
	Kimilili	223	132,822					26,628
				1106	Chebukwabi	Chebukwabi and Kibingei Sublocation	34,458	26,628
				1107	Kimili	Kimilili rural and Township Sublocations	36,267	26,628
				1108	Maeni	Nasusi and Sikhendu Sub-locations	24,209	26,628
				1109	Kamukuywa	Makhonge and Nabikoto Sub-location	37,888	26,628
	Tongaren	224	187,478					26,628
				1110	Milima	Comprise of Milima Sub-Location	33,352	26,628
				1111	Mbakalo	Kibisi and Mbakalo Sub-location	32,229	26,628
				1112	Naitiri/Kabuyef we	Kabuyefwe, Naitiri and Sirakalu Sub-location	38,023	26,628
				1113	Soysambu	Soysambu sub-location of Bungomma county	17,704	

County	Constituency	Constituency No.	Population Census (2009)	County Assembly Ward No.	County Assembly Ward Name	Description	Approx. Population(2009 Census)	County Assembly Ward Population Quota
				1111	T		24.070	26,628
				1114	Tongaren	Comprise of Tongaren Soysambu sub-location	24,970	26,628
				1115	Kimini	Comprise of Tabani and Kiminini Sublocation	16,455	26,628
				1116	Ndalu	Comprise of Ndalu and Mitua Sub-location	24,745	26,628
BUSIA	Teso North	225	117,947					26,628
				1117	Malaba Central	Akiriamasit, Amagoro, Ikapolok, Kajei, Komirai, Olobai and Township	25,192	26,628
				1118	Malaba North	Kakoli, Korisai, Koruruma, Okuleu, Onyurnyur (of Osajai Location) and Osasame Sub-Locations	13,765	26,628
				1119	Ang'urai South	Aedomoru, Akachachat, Akolong', Kakapel, Katelepai, Kakalet and Rwatama Sub-Locations	20,791	26,628
				1120	Ang'urai North	Adumai, Apokor, Chelelemuk, Kakurkit, Katotoi, Kolait, Moding Sublocations	19,008	26,628
				1121	Ang'urai East	Akobwait, Aloete, Aterait, Changara, Kakamer and Kolanya Sub- locations	13,699	26,628
				1122	Malaba South	Kamolo, Keng'atuny, Kiriko, Kocholia, Kodedema, Kokare, Koteko, Onyurnyur (of Kamolo Location) Sub-Locations	19,250	26,628
	Teso South	226	137,924					26,628
				1123	Busia Township	Comprise of Agolot, Alupe and Amerikwai Sub-Locations	26,162	

County	Constituency	Constituency No.	Population Census (2009)	County Assembly Ward No.	County Assembly Ward Name	Description	Approx. Population(2009 Census)	County Assembly Ward Population Quota
								26,628
				1124	Chakol South	Comprise of Adungosi, Alumodoi, Amaase, Obuchun, Ong'ariama, Okiludu, Olepito, Ong'aroi and Otimong' Sub- locations	31,571	26,628
				1125	Chakol North	Comprise of Achit, Akites, Aludeka. Aterait, Moru Karisa and Ng'elechom Sub-Locations	18,655	26,628
				1126	Amukura West	Comprise of Aderema, Akiriamas, Akoret, Odiyoi, Okook and Osuret Sub-Locations	17,423	26,628
				1127	Amukura East	Comprise of Akobwait, Amukura, Aturet, Kidera, Kochek, Kotur, Kwalamor and Okisimo Sub- Locations	19,571	26,628
				1128	Amukura Central	Comprise of Apatit, Apokor, Kaliwa, Katelenyang' and Okatekok Sub-Locations	24,542	26,628
	Nambale	227	94,637					26,628
				1129	NAMBALE TOWNSHIP	Nambale, Kisoko and Siekunya Sub-Locations	32,293	26,628
				1130	BUKHAYO NORTH/WAL ATSI	Kapina, Khwilare, Lupida and Musokoto Sub-Locations	22,459	26,628
				1131	BUKHAYO EAST	Buyofu, Madibo, Mungatsi and Sikinga Sub-Locations	21,696	26,628
				1132	Bukhayo Central/Lwanya nge	Lwanyange, Malanga and Sidende Sub-Locations	18,189	26,628

County	Constituency	Constituency No.	Population Census (2009)	County Assembly Ward No.	County Assembly Ward Name	Description	Approx. Population(2009 Census)	County Assembly Ward Population Quota
	Matayos	228	111,345					26,628
				1133	BUKHAYO WEST	Bugengi and Esikulu Sub-Locations	23,514	26,628
				1134	Mayenye	Comprise of Mayenje and Mundika Sublocation	19,136	26,628
				1135	MATAYOS SOUTH	Buyama, Lung'a, Mabunge, Busende, Igero, Luliba, Murende, Munyafwa, and Nang'oma	30,874	26,628
				1136	BUSIBWABO	Nakhakina, Alung'oli and Nasira	11,328	26,628
				1137	Burumba	Comprised of Mjini Sub-Location	26,493	26,628
	Butula	229	121, 870					26,628
				1138	MARACHI WEST	Bujumba, Bukhakhala, Bumala 'a', Burinda, Busire, Ikonzo and Namwitsula	28,231	26,628
				1139	MARACHI CENTRAL	Bulemia, Bukati, Kanjala and Sikarira Sub-Locations	16,764	26,628
				1140	Bukhalalire	Bukhalalire and Kingandole Sub-locations	19,209	26,628
				1141	MARACHI EAST	Tingolo, Bumala'B' and Elukongo Sublocations	31,669	26,628
				1142	Elugulu	Comprise of Bulwani, Bwaliro and Emukhweso Sub-Locations	11,463	26,628
				1143	Marachi	Esikoma and Namusala Sub-Locations	14,534	

County	Constituency	Constituency No.	Population Census (2009)	County Assembly Ward No.	County Assembly Ward Name	Description	Approx. Population(2009 Census)	County Assembly Ward Population Quota
					North/Esikoma			26,628
	Funyula	230	93 , 500					26,628
				1144	Bwiri	Busembe, Busijo, Hakati and Namuduru Sub-Locations	19,786	26,628
				1145	Funyula South	Ageng'a, Bujwang'a Bukiri, Nanderema, Ojibo, Rumbiye and Sigalame Sublocations	25,378	26,628
				1146	Nangina	Comprise of Wakhungu, Budalanga, Sigulu, Bukhulungu, Sirekeresi, Luchumilo, Luanda and Buloma Sublocations	23,519	26,628
				1147	Funyula North	Comprise of Ganjala, Kabwodo, Ludacho, Lugala, Mango, Mudoma, Namboboto, Nyakhobi, Odiado and Sibinga Sub- Locations	24,817	26,628
	Budalangi	231	66,723					26,628
				1148	BUNYALA NORTH	Comprise of Budalangi, Mudembi, Mundere, Ruambwa and Sisenye Sublocations	20,948	26,628
				1149	BUKANI	Comprise of Bukani, Bukoma, Bulemia and Siginga Sub- Locations	21,237	26,628
				1150	BUNYALA SOUTH	Ebulwani, Lugale, Mabinju-Mabusu, Magombe Central, Magombe East, Magombe West, Obaro, Rugunga and Rukala	24,538	26,628
SIAYA	Ugenya	232	95,382					26,628
				1151	North East Ugenya	yiro east, yiro west, simenya and rangala sub locations of Siaya County	20,499	26,628

County	Constituency	Constituency No.	Population Census (2009)	County Assembly Ward No.	County Assembly Ward Name	Description	Approx. Population(2009 Census)	County Assembly Ward Population Quota
				1152	North Alego	nyamula,nyalgunga and hono sublocation of Siaya County	15,363	26,628
				1153	Ugunja	ugunja,ngunya,ambira,umala,rambula south,north rambula and magoya sub location of Siaya County	14,299	26,628
				1154	Uholo	got osimbo,mungao,sigomre,madungu,asango east,asango west,tingare west and tingare east sub location of siaya county	19,632	26,628
				1155	Ambira	Ambira, Umala, Ngunya, Ugunja, Rambula North, Rambula South and Mugoya Sublocations of Siaya County	25,589	26,628
	Ugunja	233	121,379					26,628
				1156	North Ugenya	Nyalenya, Kagonya, Uyundo, Ndenga, Karadolo East and Karadolo West Sublocations of Siaya County	32,953	26,628
				1157	North Uholo	Tingare West, Asango West, Asango East, North Rambula, South Rambula and Mageyo Sublocations of Siaya County	19,221	26,628
				1158	Ukwala	Yenga. Siranga, Simur, Simur Kondiek, Doho East, Doho West, Masat East, Masat West, Sifuyo West and Sifuyo East Sublocations of Siaya County.	30,626	26,628
				1159	North East Ugenya	Jera, Ramunde, Sihayi, Anyiko, Ligega, Kathieno 'a', Kathieno 'b' and Kathieno 'c' Sublocations of Siaya County	25,355	26,628
	Alego Usonga	234	187,243					26,628
				1160	Usonga	Sumba, Nyadorera 'a' and Nyadorera 'b' Sublocations of Siaya County	13,601	26,628

County	Constituency	Constituency No.	Population Census (2009)	County Assembly Ward No.	County Assembly Ward Name	Description	Approx. Population(2009 Census)	County Assembly Ward Population Quota
				1161	West Alego	Kalkada Uradi, Komenya Kalaka, Komenya Kowala, Kodiere and Mahola Ulawe Sublocations of Siaya County	1 4,3 70	26,628
				1162	South West Alego	Gangu, Kaugagi Hawinga, Kaugagi Udenda, Sigoma Uraga and Kabura Uhuyi Sublocations of Siaya County	17,864	26,628
				1163	Central Alego	Ojuando 'a' Ojuando 'b', Kochieng 'a' Kochieng 'a', Koyeyo, Kakumu Kombewa, Kadenge and Obambo.	30,993	26,628
				1164	Siaya Township	Holo, Komolo, Mulaha, Nyandiwa and Karapul Sublocations of Siaya County	45,583	26,628
				1165	East Alego	Nyang'oma, Masumbi, Mur-ng'iya, Olwa, Umala, Ulafu and Bar- agulu Sublocations of Siaya County	31,090	26,628
				1166	South Alego	Randago, Bar- olengo, Mur-malanga, Bar- osimbo, Nyajuok, Bar- ding and Pap-oriang Sublocations of Siaya County	25,363	26,628
	Gem	235	160,675					26,628
				1167	North Gem	Malanga, Got Regea, Ndere, Nyabeda, Lundha and Maliera Sublocations of Siaya County	26,593	26,628
				1168	West Gem	Asayi, Sirembe, Malunga West, Malunga Central, Malunga East, Wagai West, Wagai East and Uriri Sublocations of Siaya County.	25,318	26,628
				1169	Central Gem	Gongo, Nyandiwa, Nyawara, Siriwo and Kagilo Sublocations of Siaya County.	23,854	26,628
				1170	North East Gem	Anyiko, Sauri, Nyamninia and Jina Sublocations pf Siaya County.	23,151	26,628
				1171	East Gem	Marenyo, Uranga, Lihanga and Ramula Sublocations of Siaya County.	24,764	26,628

County	Constituency	Constituency No.	Population Census (2009)	County Assembly Ward No.	County Assembly Ward Name	Description	Approx. Population(2009 Census)	County Assembly Ward Population Quota
				1172	South Gem	Dienya East, Dienya West, Nguge, Rera, Kambare, Ndori, Kanyadet, Kaudha East, Kaudha West, Onyinyore and Gombe Sublocations of Siaya County.	36,995	26,628
	Bondo	236	157,522					26,628
				1173	Got Agulu	usennge,got agulu,mahanga, and mitundu sub location of Siaya County	28,503	26,628
				1174	Ndeda/Oyamo	ndeda/oyamo and uyawi sub location of siaya county.	11,097	26,628
				1175	Nyaguda	nyaguda,got abiero,East Migwena,West migwena and nyangoma sub location of siaya county.	27,729	26,628
				1176	Bar-Kanyango	usigu,got ramogi,bar-kanyango,nyamonye,othach and pala sub locations of Siaya County	27,189	26,628
				1177	Kapiyo	utonga,kapiyo,maranda,usire and nyawita sub location of siaya county.	25,313	26,628
				1178	Abom	bar kowino,ajigo,bar chando and abom sub location of siaya county	33,164	26,628
	Rarieda	237	134,558					26,628
				1179	North Ramba	omia mwalo,omia diere,omia malo,south ramba and north ramba sub locations of Siaya County.	32,486	26,628
				1180	Akom	nyagoko,siger,mahaya,akom, and mamba sub location of Siaya County.	33,072	26,628
				1181	East Katwenga	masala,rachar,kobong,west katwenga,,ochienga,east katwenga and ragegni sub location of Siaya County.	29,111	26,628

County	Constituency	Constituency No.	Population Census (2009)	County Assembly Ward No.	County Assembly Ward Name	Description	Approx. Population(2009 Census)	County Assembly Ward Population Quota
				1182	Lieta	lieta,ndigwa and naya sub location of Siaya County.	19,536	26,628
				1183	Kagwa	nyabera,kokwiri and kagwa sub location of Siaya County.	19,953	26,628
KISUMU	Kisumu East	238	150,124					26,628
				1184	Mkendwa/Kajul u	Mkendwa, Konya, Okok, Got Nyabondo, Kadero_K, and Wathorego Sub-Locations of Kisumu County.	41,908	26,628
				1185	Chiga	Chiga Sub-Location of Kisumu County.	9,876	26,628
				1186	East Kolwa	Nyalunya and Mayenya Sub-Locations of Kisumu County	10,000	26,628
				1187	Buoye	Buoye Sub-Location of Kisumu County	5,789	26,628
				1188	Manyatta/Centr al Kolwa	Manyatta B and Kasule Sub-Locations of Kisumu County.	37,204	26,628
	Kisumu West	239	143,800					26,628
				1189	South West	Ojolla, Osiri and Kanyawegi sub locations of Kisumu County	22,126	26,628
				1190	Central Kisumu	Korando 'a', korando 'b' and Kogony sublocation of Kisumu County	38,128	26,628
				1191	Kisumu North	dago,bar 'a', bar 'b' and Nyahera sub location of Kisumu County	23,858	26,628

County	Constituency	Constituency No.	Population Census (2009)	County Assembly Ward No.	County Assembly Ward Name	Description	Approx. Population(2009 Census)	County Assembly Ward Population Quota
				1192	West Kisumu	Newa,upper kadongo, lower kadongo,south kapuonja nad north kapuonja sublocation of Kisumu county	23,955	26,628
				1193	North West Kisumu	West karateng, east karateng, sunga and marera sub location of Kisumu County	22,147	26,628
	Kisumu Central	240	123,908					26,628
				1194	Kanyakwar	Kanyakwar Sub-Location of Kisumu County	12,554	26,628
				1195	Aerodrome/Ny awita	Bandari and Nyawita Sub-Locations of Kisumu County	22,370	26,628
				1196	Manyatta/Migos i	Manyatta and Migosi Sub-Locations of Kisumu County	47,778	26,628
				1197	Kaloleni/Shauri Moyo	Kaloleni Sub-Location of Kisumu County	14,806	26,628
				1198	Milimani/Marke t	Northern and Southern Sub-Locations of Kisumu County	38,527	26,628
				1199	NyalendaA	Nyalenda B of Kisumu County	32,430	26,628
				1200	Nyalenda B	Nyalenda A sublocation of Kisumu County	28,269	26,628
	Seme	241	98,805					26,628
				1201	West Seme	West Reru, East Reru, West Ngere, East Ngere, Ang'oga, Alwala, Kadinga West, East Kadinga, North Alungo, South Alungo, and West Othany Sub-Locations of Kisumu County.	32,473	26,628

County	Constituency	Constituency No.	Population Census (2009)	County Assembly Ward No.	County Assembly Ward Name	Description	Approx. Population(2009 Census)	County Assembly Ward Population Quota
				1202	Central Seme	West Kanyadwera, East Kanyadwera, East Katieno, Upper Kombewa, East Othany and Lower Kombewa Sub-Locations of Kisumu County	22,578	26,628
				1203	North Seme	Kadero, West Katieno, North Kowe, South Kowe, North Rata, and South Rata	22,066	26,628
				1204	East Seme	West Kolunje, East Kolunje, Kaila, Kit Mikayi, and Koker/Kajulu Sub-locations of Kisumu County.	21,688	26,628
	Nyando	242	141,037					26,628
				1205	Kikolo/Wawidh i	Katolo, Achego and Ayweyo Sub-Locations of Kisumu County.	13,078	26,628
				1206	Awasi	Kakmie, Nyakongo, Border I, Ayucha, Border II, and Wang'ang'a Sub-Locations of Kisumu County.	27,589	26,628
				1207	Kakola/Kochog o	South Kochogo, Magina, Kakola Ahero, Tura, Kobongo, Kakola/Kochogo, Kakola Ombaka, Kochogo Central, and Kochogo North Sub-Locations of Kisumu County.	25,635	26,628
				1208	Kawino	Kwa Kungu, Central Bwanda, Kokal, Anyuro, Ogenya, Ugwe, Nduru, and Kadhiambo Sub-Locations of Kisumu County.	21,872	26,628
				1209	Kochieng'	Irrigation Scheme, Kapiyo, Upper Bwanda, Kotieno, Kamayoga, Lela, Masogo, Nyamware North, Rabuor (Kochieng') and Okana Sub-Locations of Kisumu County.	25,762	26,628
	Muhoroni	243	145,764					26,628

County	Constituency	Constituency No.	Population Census (2009)	County Assembly Ward No.	County Assembly Ward Name	Description	Approx. Population(2009 Census)	County Assembly Ward Population Quota
				1210	MIWANI	Kibigori,Miwani North,Miwani East,Miwani East,Miwani Cetral,Miwani West, East Kabar, Central Kabar,Sidho East II, Sidho I, West Kabar,Sub Locations of Kisumu County	35,608	26,628
				1211	OMBEYI	Obumba,Kang'o,Ramula,Kore, Ahero Irrigation Scheme Sub Locations of Kisumu County	26,307	26,628
				1212	MASOGO	Wang,aya I, ,Wang'aya II ,Kamswa South,Wang'anya I Sub Locations of Kisumu County	21,654	26,628
				1213	CHEMELIL	Chemelil ,Nyangore,West Songhor,East Songhor,God Abuoro,Upper Tamu, Lower Tamu Sub Locations of Kisumu County	27,738	26,628
				1214	MUHORONI TOWNSHIP	Orrgo,Tonde,Owaga,Koru,Nyando,Ochoria,Fort-Ternan Muhoroni East ,Homa Line Sub Locations of Kisumu County	34,457	26,628
	Nyakach	244	133,041					26,628
				1215	SOUTH WEST NYAKACH	East Koguta,Ramogi, Gari,West Kadiang'a Sub Locations of Kisumu County	27,554	26,628
				1216	NORTH – EAST NYAKACH	Agoro East,Jimo East,Awach,Agoro West ,Kandaria Sub Locations of Kisumu County	20,321	26,628
				1217	EAST NYAKACH	Rarieda,Lisana,KasayeJimo Middle Gem Rae Gem Nam Sub Locations of Kisumu County	13,186	26,628
				1218	NYALUNYA	Moro,Kabodho, East,Olwalo,Jimo West,Kabodho West Sub Locations of Kisumu County	25,282	26,628

County	Constituency	Constituency No.	Population Census (2009)	County Assembly Ward No.	County Assembly Ward Name	Description	Approx. Population(2009 Census)	County Assembly Ward Population Quota
				1219	THURDIBUO RO	Upper Kadiang'a,Anding'o Opanga,West Koguta,Nyong'onga,Lower Kadiang'a Sub Locations of Kisumu County	26,403	26,628
				1220	Ramogi	East Kaguta, West Kadiang'a and Gari Sublocations of Kisumu County.	20,522	26,628
HOMABA Y	Kasipul	245	87,310					26,628
				1221	West Kasipul	Kadel Kamidigo, Kodera Kamyawa, Kotieno Kochich, Kotieno Konuong'a and Kadel Karabach sublocations of Homa bay county	25,807	26,628
				1222	Kokech/Kowidi	Kanyango, Kasimba, Kawino and Kokal sublocations of Homa bay county	25,691	26,628
				1223	Central Kasipul	Kawere East, Kawere West, North Kachien, Nyalenda and South Kachien sublocations of Homa bay county	26,016	26,628
				1224	East Kamagak	Kachieng' and Sino Kagola sublocations of Homa bay county	15,588	26,628
				1225	West Kamagak	Kamuma and Obisa sublocations of Homa bay county	21,015	26,628
	Kabondo	246	106,050					26,628
				1226	Kabondo East	Kakang'utu East, Kodhoch East, Kodumo East, Kowidi, Miriu and Rongo/pala sublocations of Homa bay county	26,601	26,628
				1227	Kabondo West	Kakang'utu West, Kakumu, Kasewe, Kasewe 'b', Kilusi, Kodumo West, Lower Kodhoch West and Upper Kodhoch West sublocations of Homa bay county	31,131	26,628

County	Constituency	Constituency No.	Population Census (2009)	County Assembly Ward No.	County Assembly Ward Name	Description	Approx. Population(2009 Census)	County Assembly Ward Population Quota
				1228	Kokwanyo/Ka kelo	Kakelo Dudi, Kakelo Kamroth, Kokwanyo East and Kokwanyo West sublocations of Homa bay county	26,532	26,628
				1229	Kojwach	Kojwach Kamiyoro, Kojwach Kamuga andKojwach Kawere sublocations of Homa bay county	17,924	26,628
	Karachuony o	247	162,045					26,628
				1230	West Karachuonyo	Kanyango(Kanam 'B'), Rabuor, Kanyadenda, Kowour and Koguta sublocations of Homa bay county	14,925	26,628
				1231	North West Karachuonyo	Kokoth 'B', Koyumbre,Kakoko, Kochola, Kokidi, Kamwania, South Wagwe, North Wagwe, Kadik, and Koredo sublocations of Homa bay county	23,614	26,628
				1232	Kamser Nyakongo	Kamser 'a', Kamser 'b', Kodondi, Kogembo, Kogweno and Kawour sublocations of Homa bay county	20,475	26,628
				1233	Kanyaluo	East Kowour, Kamenya Central,	21,098	26,628
				1234	Kabiri	Kanyadhiang', Konyango, Konyango Majieri, Kotieno Kowour, Lower Kakwajuok and Upper Kakwajuok of Homa bay county	23,419	26,628
				1235	Wang'chieng	Kagwa, Kajiei, Kamser Seka, Kamwala, Karabondi, Kobala, Kobuya East, Kobuya West, Rakwaro of Homa bay county	33,336	26,628
				1236	Kakdhimu	Kalwal, Kamuga, Kamuga, Kanyong'o, Katonde, Kawadhgone, Kawiti, Kayoo Central, Kayoo East, Kayoo West, Kodero, Kojwang, Kowili, Kowili 2, Ouko Ondeng'e Sublocations of Homa bay county	28,196	26,628
	Rangwe	248	194,408					

County	Constituency	Constituency No.	Population Census (2009)	County Assembly Ward No.	County Assembly Ward Name	Description	Approx. Population(2009 Census)	County Assembly Ward Population Quota
								26,628
				1237	Gem West	Genga, Kamagawi, Kanyanjwa and Komolo Sublocations of Homa bay county	23,929	26,628
				1238	East Gem	Kotieno, Kajulu and Koyolo Sublocations of Homa bay county	22,930	26,628
				1239	Kagan	Gongo, Kanyaruanda, Kanyiriema, Kokoko and Komenya sublocations of Homa bay county	25,633	26,628
				1240	Kochia	Kaura, Kobuola Kogwang, Kanyach Kachar, Kothidha, Kowili, Korayo, Kamenya, Korayo and Kanam sublocations of Homa bay county	29,787	26,628
	Homa Bay Town	249	113,875					26,628
				1241	Kalanya/Konya ngo	Asego and Kanyango/Kalanya sublocations of Homa bay county	23,641	26,628
				1242	Arujo	Homa bay Township and Arujo sublocations of Homa bay county	35,816	26,628
				1243	Kanyabala	North Kanyabala and South Kanyabala sublocations of Homa bay county	9,989	26,628
				1244	West Kanyada	Katuma and Kotieno sublocations of Homa bay county	6,737	26,628
	Ndhiwa	250	172,212					26,628
				1245	Kwabwai	Kamdar Rachar, Kamdar Kawanga, Kasirime, Kawanga, Kadhola, Kamdar Kodondo and Kamdar Kanyolo and Kachuth sublocations of Homa bay county	31,596	26,628

County	Constituency	Constituency No.	Population Census (2009)	County Assembly Ward No.	County Assembly Ward Name	Description	Approx. Population(2009 Census)	County Assembly Ward Population Quota
				1246	Kanyidoto	Kabura North, Kaganda North, Kaganda South and Kabura South sublocations of Homa bay county	16,331	26,628
				1247	Kanyikela	North Kanyikela and South Kanyikela sublocations of Homa bay county	6,283	26,628
				1248	Riana West	Koguta, West Kachieng, East Kachieg, Konyango and Kachwanya sublocations of Homa bay county	23,904	26,628
				1249	Kabuoch	Konyango, Karading, Kawour/Kawere Kobita and Kamenya/ kaguria sublocations of Homa bay county	38,018	26,628
				1250	North Kanyamwa	Kadwet, Kajwang, Kachola, West Kachieng, Komungu, Kakaeta and East Kochieng sublocations of Homa bay county	14,512	26,628
				1251	West Kanyamwa	Kwamo, Kayambo, Kabonyo and Kwandiko sublocations of Homa bay county	32,958	26,628
	Mbita	251	111,409					26,628
				1252	Mafangano	Wakula North, Wakula South, Soklo South Soklo North Wakinga and Waware sublocations of Homa bay county	26,120	26,628
				1253	Rusinga	of Kamasangre West, Kamasangre East, Waware South, Kaswanga, Wanyama and Waware North sublocations of Homa bay county	22,075	26,628
				1254	Kasgunga	of Kasgunga West, Kasgunga Central and Kasgunga East sublocations of Homa bay county	21,783	26,628
				1255	Gembe	of Kamreri West, Kamreri East, Waondo, Kayanja, Ngodhe and Usao 1 sublocations of Homa bay county	19,046	26,628
				1256	Lambwe	of God Jope, Ruri West, Ruri East and Ogongo sublocations	16,446	

County	Constituency	Constituency No.	Population Census (2009)	County Assembly Ward No.	County Assembly Ward Name	Description	Approx. Population(2009 Census)	County Assembly Ward Population Quota
						of Homa bay county		26,628
	Gwasi	252	103,054					26,628
				1257	Gwassi Central	Nyandiwa and Tonga sublocations of Homa bay county	15,042	26,628
				1258	Gwassi North	of Nyangwethe, Uterere, Kitawa, Kisaku and Malongo sublocations of Homa bay county	11,668	26,628
				1259	Gwassi South	of Owich, Lwana, Kiabuya, Nyancha, Magunga and Samba sublocations of Homa bay county	28,419	26,628
				1 26 0	Kakisingiri	of Nyamrisra, Rang'wa West, Rang'wa East, Nyamarandi, Sindo, Sumba West, Sumba East, Kibwer , Seka, Nyadenda and Nyatoto sublocations of Homa bay county	36,237	26,628
MIGORI	Rongo	253	100,547					26,628
				1261	North Kamagambo	kameji,north kamwango,south kamwango,koluoch,kambija,kanyadieto,kongudi and kongoma sub location of Migori County.	34,914	26,628
				1262	Central Kamagambo	kabuoro,kodero bara and kabuoro sub location of Migori County.	27,756	26,628
				1263	East Kamagambo	East Kamagambo and kanyamamba sublocation of Migori County.	10,698	26,628
				1264	South Kamagambo	North kanyajuok,south kanyajuok,kanyawanga,kemreri and kanyimach sub location of Migori County.	27,179	26,628
	Awendo	254	108,913					

County	Constituency	Constituency No.	Population Census (2009)	County Assembly Ward No.	County Assembly Ward Name	Description	Approx. Population(2009 Census)	County Assembly Ward Population Quota
								26,628
				1265	East Sakwa	East sakwa, North sakwa-kadera and Kanyasrega sub location of Migori County	28,574	26,628
				1266	South Sakwa	S.sakwa,E.sakwa,kogalo south and west sublocation of Migori County	19,176	26,628
				1267	West Sakwa	West Sakwa,North Sakwa and kakmasia sublocation of Migori County	27,010	26,628
				1268	Central Sakwa	Central Sakwa,North Sakwa and Kodera Kuoyo sub location of Migori County.	34,153	26,628
	Migori East	255	99,014					26,628
				1269	Kadika	wasweta sublocation of Migori County	20,522	26,628
				1270	Suna Central	Nyasere, milimani and Ngege sub location of Migori County	27,645	26,628
				1271	Kakrao	Otacho and Kakrao sublocations of Migori County	23,198	26,628
				1272	Suna East	suna East	27,649	26,628
	Migori West	256	62,694					26,628
				1273	Mukuru	Nyamanga and Kirengo sub location of Migori County	24,096	26,628
				1274	Nyabisawa	Wasweta 2 and Kagero sub location of Migori County	10,444	26,628

County	Constituency	Constituency No.	Population Census (2009)	County Assembly Ward No.	County Assembly Ward Name	Description	Approx. Population(2009 Census)	County Assembly Ward Population Quota
				1275	Suna town	God Jope and Kwa sub location of Migori County	17,952	26,628
				1276	Giribe	Giribe, Nyamaranga, Mubachi, Kopanga and Giribesub location of Migori County	19,232	26,628
	Uriri	257	115,751					26,628
				1277	West Kanyamkago	Kajulu II, Kajulu B and Kajulu I sub location of Migori County	26,786	26,628
				1278	Uriri	Komenya Masoge, Katieno II, Kamgudho I, Kotieno I and Kamgudho II sub location of Migori County	30,396	26,628
				1279	Central Kanyamkago	Kawere, Rateng Central, Nyaobe, Kawere Rateng East and Kawere II sub location of Migori County.	16,147	26,628
				1280	South Kanyamkago	Kamsaki, Bware, Got Uriri and Lwala sub location of Migori County	27,719	26,628
				1281	East Kanyamkago	Thim Jope and Arambe sub location of Migori County	13,036	26,628
	Nyatike	258	144,625					26,628
				1282	Karungu	Gunga, Otati, Alendo, Misiwi, Raga, Okayo, Ng'ira and Sori sublocations of Migori County.	36,106	26,628
				1283	Ndiwa/Nyakwe re	Magungu, Bala,Kiwiro, Okenge, Kanyuor East, Karapolo and Kakelo/Kakoth sublocations of Migori County.	28,460	26,628
				1284	Macalder/Kanya rwanda	Owich, Nyatike, Mikei, East Kanyarwanda, Central Kanyarwanda and West Kanyarwanda sublocations of Migori County.	22,691	26,628

County	Constituency	Constituency No.	Population Census (2009)	County Assembly Ward No.	County Assembly Ward Name	Description	Approx. Population(2009 Census)	County Assembly Ward Population Quota
				1285	Kaler	Kiasa and Olasi sublocations of Migori County.	9,775	26,628
				1286	Got Kochola/East Kadem	Nyandago, Bande, Amoyo, Winam and Aneko sublocations of Migori County.	22,338	26,628
				1287	Muhuru	Ibencho, Winjo, Tagache, Nyankondo, Nyabomo, Sumba,Nyancha and Kithi sublocations of Migori County.	23,018	26,628
	Kuria East	259	150,846					26,628
				1288	Gokeharaka/Ge tambwega	Comprise of Gokeharaka and Getambwega SubLocations	30,544	26,628
				1289	Bukura East	Comprise of Kehancha and Tarang'anya Sub-Locations	19,476	26,628
				1290	Bukura Central/Ikerege	Comprise of Ikerege and Bukira Central SubLocations	10,657	26,628
				1291	Nyamaharaga	Comprise of Nyamaharaga, Nyabikaye and Nyametaburo Sub- Locations	39,943	26,628
				1292	Masaba	Kombe, Masaba and Getong'anya Sub-locations	11,465	26,628
				1293	Tagare/Getonga nya	Tagare and Nyankore	19,375	26,628
				1294	Nyamosonge/K omosoko	Komosoko and Nyamusense Sub-locations	30,355	26,628
	Kuria West	260	7 2, 740					26,628

County	Constituency	Constituency No.	Population Census (2009)	County Assembly Ward No.	County Assembly Ward Name	Description	Approx. Population(2009 Census)	County Assembly Ward Population Quota
				1295	Ntimaru West	Ntimaru and Kebaroti Sub-Locations	9,921	26,628
				1296	Ntimaru East	Wangirabose, Siabai and Gitwembe Sub-locations	14,380	26,628
				1297	Nyabasi East	Nyabasi North and Kegonga	12,279	26,628
				1298	Nyabasi West	Maeta and Nyabasi West Sub-locations	18,278	26,628
KISII	Bonchari	261	114,615					26,628
				1299	Bomariba/Bogi akumu	Comprise of Keboye, Bomariba, Boroko, Bonyando and Bomwanda SubLocations	38696	26,628
				1300	Nyamokenye/N yang'iti	Consists of Bogiakumu, Bomwancha and Bonyaoro Sub- Location	19,509	26,628
				1301	Bokeira/Insaria	Consists of Bokeire, Bomakombi and Bonyanchare Sub-Location	22,059	26,628
				1302	Riana/Iyabe	Consists of Bogitaa, Nyamwari and Bomokora Sub-Location	34,351	26,628
	South Mugirango	261	159,048					
				1303	North	Bosinange, Bomonyara, Tabaka, Nyansore and Bomonyama Sub- locations	47,309	26,628
				1304	Bomonyama	Nyansore and Bomonyama Sublocations of Kisii County.	15,194	26,628
				1305	Nyakembene	Ikoro, Bogetenga and Boikanga	27,502	

County	Constituency	Constituency No.	Population Census (2009)	County Assembly Ward No.	County Assembly Ward Name	Description	Approx. Population(2009 Census)	County Assembly Ward Population Quota
					Chitago/Nyake			26,628
				1306	mbene	Nyakorere, Kiangware, Amakara and Boige Sub-locations	20,408	26,628
				1307	Otendo/Nyans akia	Ndonyo, Nyabera, Eburi and Nyatario Sub-Locations	26,611	26,628
				1308	Getenga	Muma, Bosaga and Nyaramba Sub-Locations	14,905	26,628
				1309	Mugirango/Mo nianku	Moniaku, Nyamondo and Botabori	22,314	26,628
				1310	Borabu/Masaba	Comprise of Kenyenya and Igorera Sublocation	33,755	26,628
	Bomachoge	263	106 , 717					
				1311	Boochi Borabu	Emesa, Kiango and Ritembu Sub-locations	24,675	26,628
				1312	Bokimonge	Comprise Nyabitunwa and Bokimonge sub-locations	15,066	26,628
				1313	Magenche	Magenche, Mokubo and Nyamecheo Sub-locations	33,703	26,628
	Bobasi	264	126,362					
				1314	Bassi Masige	Mosora, Orogare, Omusaria, Turwa, Omokonge, Nyanchenge and Nyabiswa Sublocations	24,620	26,628
				1315	Nyamache	Kegochi, Emenwa, Masisi/Igoma Sub-locations	19,762	26,628
				1316	West	Kiobegi, Nyantira, Rogongo, Nyachogochogo, Gionseri and	22,961	

County	Constituency	Constituency No.	Population Census (2009)	County Assembly Ward No.	County Assembly Ward Name	Description	Approx. Population(2009 Census)	County Assembly Ward Population Quota
						Kiobegi Sub-locations		26,628
				1317	South Eastern	Maji Mazuri, Bosansa, Riosuga, Borangi, Nyoera Sub-locations	29,933	26,628
				1318	Southern	Isena, Riomoro, Riotweka, Ritube and Nyangusu Sub-locations	28,986	26,628
	Gucha	265	157,241					
				1319	Misesi /Egetuki	Misesi and Kanyimbo Sub-locations	23,482	26,628
				1320	Bobasi Chache	Getenga, Gesure, Giasaiga and Bogetairo II Sub-locations	22,004	26,628
				1321	Sameta/Mokwer ero	Etora, Sameta, Kanyerere, Kiong'ongi	27,575	26,628
				1322	Bobasi/Boitang are	Nyamagwa and Igare	14,233	26,628
				1323	Getare/Tendere	Keragia, Nyansakia, Mang'ere and Boochi	33,197	26,628
				1324	Nyaisero/Bosoti	Nyaisero and Bosoti	36,851	26,628
	Nyaribari Masaba	266	1 22, 070					
				1325	Amabuko/Boge che	Amabuko and Bogeche Sub-Locations	12,935	26,628
				1326	Ichuni	Ichuni, Ekware, Nyamisibi, Nyankononi, Gesabakwa and Giensembe	32,116	26,628

County	Constituency	Constituency No.	Population Census (2009)	County Assembly Ward No.	County Assembly Ward Name	Description	Approx. Population(2009 Census)	County Assembly Ward Population Quota
				1327	Kerema/Gekon ge	Comprise of Metembe, Riamichoki, Bong'onta, Sosera, Nyasike, Engorwa, Riuri and Ibanchore	26,685	26,628
				1328	Gesusu	Chibwobi, Getacho, Kerema, Suguta, Nyamesocho, Geteri and Ikenye Sub-Locations	22,063	26,628
				1329	Mobamba/Kia mokama	Comprise of Masaba, Mogweko, Chironge, Getare, Kegogi,Mobamba, Emeroka and Ibacho	25,354	26,628
	Nyaribari Chache	267	142,389					
				1330	Bosongo/Kiogo ro	Comprise of Nyamemiso, Bobaracho Nyaura, Nyanchwa Sublocations	36,374	26,628
				1331	Kiogoro	Masongo, Boronyi and Nyaguta Sub-Locations	18,615	26,628
				1332	Kegati/Ichuni	Ichuni (Nyanguru) and Kegati Sub-Locations	16,135	26,628
				1333	Bomwagi/Nyam ware	Nyamware and Bomwagi Sub-Locations	15,024	26,628
				1334	Keumbu	Comprise of Keumbu (Taracha) and Birongo Sublocations	19,368	26,628
				1335	Ibeno	Kerera, Kirwa, Kabosi, Chirichiro, Nyamagwa and Matumwa Sublocations	24,229	26,628
	Marani	268	10 3, 869					
				1336	Kegogi	Mutembe and Ngokoro Sub-locations	20,558	26,628
				1337	Ngenyi	Ikuruma, Matongo and Gesangero sublocations	27,611	

County	Constituency	Constituency No.	Population Census (2009)	County Assembly Ward No.	County Assembly Ward Name	Description	Approx. Population(2009 Census)	County Assembly Ward Population Quota
								26,628
				1338	Sensi	Sensi and Kiong'anyo Sub-location	10,522	26,628
				1339	Marani	Igemo, Onywere, Nyamage and Kiomoncha Sub-location	28,161	26,628
				1340	Mwamonari	Comprise of Rioma and Nyakeiri Sublocations	17,017	26,628
	Mosocho	269	119,487					
				1341	Mosocho	Bigege, Raganga, Matieko and Santa	24,872	26,628
				1342	Bogeka	Gesoni and Mogusi Sub-locations	13,254	26,628
				1343	Nyakoe	Bonyagatanyi, Iranda, Rieteba and Nyagisasi	23,096	26,628
				1344	Township	Nyanchwa, Township/Mwamosioma	25,282	26,628
				1345	Darajambili	Daraja Mbili Part of Township Sublocation of Kisii County.	25,181	26,628
				1346	Mwamanwa/M wamosioma	Mwamanwa and Mwamosioma Sub-Locations	20,546	26,628
NYAMIR A	KITUTU MASABA		199,136					
				1347	Nyankoba	nyankoba and bitich asub locations of Nyamira County	15,986	26,628
				1348	Gachuba	girongo and rigena sub locations of Nyamira County.	23,067	

County	Constituency	Constituency No.	Population Census (2009)	County Assembly Ward No.	County Assembly Ward Name	Description	Approx. Population(2009 Census)	County Assembly Ward Population Quota
								26,628
				1349	Omogoncho/M oitunya	nyangena,moitunya,kiabiraa and nyachichi sub locations of Nyamira County.	26,129	26,628
				1350	Gekano	gekano, miriri and nyambaria sub location of Nyamira County.	17,905	26,628
				1351	Bogwendo	bogwendo, sirate and nyakongo sub locations of Nyamira County.	17,712	26,628
	West Mugirango	271	159,673					
				1352	North East	bomanyanga,bomabacho,bokiambori and township sublocations of Nyamira County	40,390	26,628
				1353	North West	miruka,bonyaiguba,charachani,nyameru and timi sub location of Nyamira County	32,686	26,628
				1354	South West	bondo, ikobe ibucha,bigiye and kegogi sub locations of Nyamira County.	37,231	26,628
				1355	South East	siamini,kedirigo and nyabisimba sub location of Nyamira County.	25,836	26,628
				1356	South ern	enchoro and mongoridi sub locations of Nyamira County.	23,030	26,628
	North Mugirango	272	170,431					
				1357	South West	omonono,mokomoninyangoge and nyaramba sub location of Nyamira County.	43,664	26,628
				1358	North East	boisanga,mageri,nyagwekoa,nyambiri,nyekenimo A and egetonto sub location of Nyamira County	51,757	26,628

County	Constituency	Constituency No.	Population Census (2009)	County Assembly Ward No.	County Assembly Ward Name	Description	Approx. Population(2009 Census)	County Assembly Ward Population Quota
				1359	Northern	nyokenimo,matongo,magwagwa,bonyongwe A and bonyongwe B sub locations of Nyamira County.	46,794	26,628
				1360	Central	bokurati,ikonge,bonyakoni, and nyankono sublocation of nyamira county.	24,322	26,628
	Borabu	273	133,217					
				1361	North East	Kitaru, Mogusii, Mwongori and Riamoni sublocations of Nyamira County.	28,812	26,628
				1362	Bocharia	Embaro and Bocharia sublocations of Nyamira County.	27,314	26,628
				1363	North West	Nyatieno, Nyamakoroto, Karantini, Nyabiosi, Embaro and Bocharia sublocations of Nyamira County.	48,736	26,628
				1364	Central	Nyansiongo/Gesima and Matutu of Nyamira County.	27,495	26,628
				1365	South	Isoge/Kineni, Manga/Lietego and Ekerubo of Nyamira County.	26,955	26,628
Nairobi	Westlands	274	203,891					
				1366	KITUSURU	Kitusuru,Loresho and Kyuna Sublocation of Nairobi County	31,242	26,628
				1367	HIGHRIDGE	Karura, Highridge and Mauthaiga Sublocations of Nairobi County	53,720	26,628
				1368	KANGEMI	Kangemi Sublocations of Nairobi County	44,564	26,628
				1369	KILELESHWA /PARKLANDS	Muthangari, Spring Valley and Upper Parklands and Kileleshwa Sublocations of Nairobi County	27,202	26,628

County	Constituency	Constituency No.	Population Census (2009)	County Assembly Ward No.	County Assembly Ward Name	Description	Approx. Population(2009 Census)	County Assembly Ward Population Quota
				1370	Parklands	Muthangari, Spring Valley and Upper Parklands Sublocations of Nairobi County	11,117	26,628
				1371	Mountain View	Mountain View and Gichagi Sublocations of Nairobi County	38,319	26,628
	Kawangwar e (New)	275	156,417					
				1372	KATINA	Katina Sublocation of Nairobi County	45,872	26,628
				1373	KAWANGWA RE	Kawagrware Part of Kawangware Sublocation of Nairobi County	33,707	26,628
				1374	KILIMANI	Kilimani and Maziwa Sublocation of Nairobi County	43,122	26,628
				1375	MUSLIM	Kawagrware Part of Kawangware Sublocation of Nairobi County	33,707	26,628
	Dagoretti	276	180,747					
				1376	MUTUINI	Kirigo and Mutuini Sublocation of Nairobi County	17,973	26,628
				1377	NGANDO	Ngando Sublocation of Nairobi County	34,014	26,628
				1378	RIRUTA	Riruta Sublocation of Nairobi County	65,320	26,628
				1379	UTHIRU/RUT HIMITU	Uthiru and Ruthimitu Sublocation of Nairobi County	32,575	26,628
				1380	WAITHAKA	Waithaka and Kabiria Sublocations of Nairobi County	31,054	26,628

County	Constituency	Constituency No.	Population Census (2009)	County Assembly Ward No.	County Assembly Ward Name	Description	Approx. Population(2009 Census)	County Assembly Ward Population Quota
	Karen- Langata	277	196,29 0					
				1381	Karengata	Karen, Langata, Hardy and Lenana Sublocation of Nairobi County	33,303	26,628
				1382	Nairobi West	Nairobi West Sublocation of Nairobi County	47,202	26,628
				1383	MUGUMO-INI	Mugumoini and Bomas Sublocation of Nairobi County	47,037	26,628
				1384	South C	South C Sublocation of Nairobi County	33,377	26,628
				1385	WOODLEY- KENYATTA GOLF COURSE	Kenyatta/Golfdourse and Woodley Sublocations of Nairobi County	35,355	26,628
	Kibra (New)	278	194,281					
				1386	LAINI SABA	Liani Shabba Sublocation of Nairobi County	28,182	26,628
				1387	LINDI	Lindi Sublocation of Nairobi County	44,944	26,628
				1388	MAKINA	Makina Sublocation of Nairobi County	25,242	26,628
				1389	NYAYO HIGHRISE	Highrise Sublocation of Nairobi County	41,554	26,628
				1390	SARANG'OMB	Gatwikira/Olympic Sublocation of Nairobi County	54,347	

County	Constituency	Constituency No.	Population Census (2009)	County Assembly Ward No.	County Assembly Ward Name	Description	Approx. Population(2009 Census)	County Assembly Ward Population Quota
					Е			26,628
	Kasarani	279	185,897					
				1391	KASARANI	Kasarani (part)of Kasarani Sublocation of Nairobi County	30,658	26,628
				1392	MWIKI	Mwiki sublocation sublocation of Nairobi County	39,156	26,628
				1393	NGUMBA	Gumba (part) of Kasarani Sublocation of Nairobi County	30,658	26,628
				1394	NJIRU	Saika and Njiru sublocation sublocation of Nairobi County	49,453	26,628
				1395	RUAI	Ng'undu and Ruai sublocation of Nairobi County	35,961	26,628
	Roysambu(new)	280	191,701					
				1396	GARDEN	Garden Estate sublocation sublocation of Nairobi County	12,324	26,628
				1397	GITHURAI	Githurai sublocation of Nairobi County	51,610	26,628
				1398	KAHAWA	Ruaraka sublocation of Nairobi County	16,956	26,628
				1399	KAHAWA WEST	Ruaraka sublocation of Nairobi County	39,481	26,628
				1400	ROYSAMBU	Roysambu and Njathaini sublocation of Nairobi County	35,354	26,628
	Ruaraka	281	194,132					

County	Constituency	Constituency No.	Population Census (2009)	County Assembly Ward No.	County Assembly Ward Name	Description	Approx. Population(2009 Census)	County Assembly Ward Population Quota
	(New)							
				1401	RUARAKA	Part of Ruaraka of Ruaraka sublocation	30,000	26,628
				140 <mark>2</mark>	BABADOGO	Ruaraka sublocation of Nairobi County	30,741	26,628
				1403	KOROGOCH O	Korogocho and Nyanyo sublocations of Nairobi County	41,946	26,628
				1404	MATHARE 4'A	Mathare 4 A sublocation of Nairobi County	18,776	26,628
				1405	MATHARE NORTH	Korogocho and Nyanyo sublocations of Nairobi County	55,158	26,628
				1406	UTALII	Korogocho and Nyanyo sublocations of Nairobi County	17,499	26,628
	Embakasi	282	181,499					
				1407	IMARA DAIMA	(Part) Imara Daima sublocations of Nairobi County	40,208	26,628
				1408	KWA NJENGA	Kwa Njenga (part) of Kwa Njenga Sublocation of Nairobi County	40,208	26,628
				1409	KWA REUBEN	Kwa Reuben (part) of Kwa Njenga Sublocation of Nairobi County	40,208	26,628
				1410	PIPELINE	Kwa Njenga (part) of Kwa Njenga Sublocation of Nairobi County	40,208	26,628
				1411	PLOT 10	Plot 10 (part) of Kwa Njenga Sublocation of Nairobi County	40,208	26,628
	Kariobangi	283	175,959					

County	Constituency	Constituency No.	Population Census (2009)	County Assembly Ward No.	County Assembly Ward Name	Description	Approx. Population(2009 Census)	County Assembly Ward Population Quota
	(New)							
				1412	KARIOBANGI NORTH 1	Kariobangi North sublocations of Nairobi County	36,278	26,628
				1413	KARIOBANGI NORTH 2	Kariobangi North and (Part) of Dandora A sublocations of Nairobi County	36,278	26,628
				1414	DANDORA AREA 1	Dandora A sublocations of Nairobi County	36,278	26,628
				1415	DANDORA AREA 2	Dandora B and Danbora A parts of sublocations of Nairobi County	36,278	26,628
				1416	DANDORA AREA 3	Dnadora B sublocations of Nairobi County	36,278	26,628
	Kayole(Ne w)	284	171,517					
				1417	NJIRU	Njiru and Saika sublocations of Nairobi County	49,453	26,628
				1418	KAYOLE 1	Kayole 1 (Part) of Kayole Sublocation of Nairobi County	43,987	26,628
				1419	KAYOLE 2	Kayole 2 (Part) of Kayole Sublocation of Nairobi County	43,987	26,628
				14 2 0	KOMAROCK 1	Komarock 1 (part) of Komarock sublocation of Nairobi County	43,987	26,628
				1421	KOMAROCK 2	Komarock 2 (part) of Komarock sublocation of Nairobi County	43,987	26,628
	Mihango (New)	285	183,736					

County	Constituency	Constituency No.	Population Census (2009)	County Assembly Ward No.	County Assembly Ward Name	Description	Approx. Population(2009 Census)	County Assembly Ward Population Quota
				1422	SAVANNA	Savanna (part) of Savanna sublocation of Nairobi County	37,944	26,628
				1423	DONHOLM	Donholm (part) of Savanna sublocation of Nairobi County	37,944	26,628
				1424	EMBAKASI	Embakasi sublocation of Nairobi County	32,517	26,628
				1425	UTAWALA	Utawala (part)of Embakasi sublocation of Nairobi County	32,517	26,628
				14 2 6	MIHANGO	Mihango sublocation of Nairobi County	22,936	26,628
	Umoja (New)	286	192,393					
				1427	HARAMBEE	Harambee sublocation of Nairobi County sublocations of Nairobi County	26,259	26,628
				1428	UMOJA 'A'	UmojaII (part) sublocation (starting from)of Nairobi County	50,738	26,628
				1429	UMOJA 'B'	Umoja I (part) sublocation (starting from)of Nairobi County	50,739	26,628
				1430	MOWLEM	Mbotela , Ofafa, Lumumba abd Hamza sublocation of Nairobi COunty sublocations of Nairobi County	22,953	26,628
				1431	KARIOBANGI SOUTH	Mbotela, Ofafa, Lumumba abd Hamza sublocation of Nairobi COunty sublocations of Nairobi County	33,036	26,628
	Makadara	287	151,795					
				1432	LANDMAWE- MAKONGENI	Airbase sublocations of Nairobi County	38,911	26,628

County	Constituency	Constituency No.	Population Census (2009)	County Assembly Ward No.	County Assembly Ward Name	Description	Approx. Population(2009 Census)	County Assembly Ward Population Quota
				1433	MARINGO- HAMZA	Mbotela , Ofafa, Lumumba abd Hamza sublocation of Nairobi COunty sublocations of Nairobi County	31,375	26,628
				1434	NAIROBI SOUTH	Nairobi South and Hazina sublocations of Nairobi COunty sublocations of Nairobi County	26,026	26,628
				1435	VIWANDANI	Viwandani sublocation of Nairobi COunty sublocations of Nairobi County	44,881	26,628
	Kamukunji	288	191,271					
				1436	AIRBASE	Airbase sublocations of Nairobi County	43,168	26,628
				1437	CALIFONIA	California sublocations of Nairobi County	21,699	26,628
				1438	EASTLEIGH NORTH	Eistleigh North sublocation of Nairobi County	43,258	26,628
				1439	EASTLEIGH SOUTH	Eistleigh South sublocation of Nairobi County	66,264	26,628
				1440	KAMUKUNJI/ SHAURI MOYO/MUTH URWA	Muthurwa, Kamkunji and Shauri Moyo sublocations of Nairobi County	19,591	26,628
	Starehe	289	193,427					
				1441	CENTRAL	city square,River Road and Nairobi Central sublocations of Nairobi County	9,857	26,628
				1442	NGARA EAST	Ngara East Sublocation of Nairobi County	15,583	26,628

County	Constituency	Constituency No.	Population Census (2009)	County Assembly Ward No.	County Assembly Ward Name	Description	Approx. Population(2009 Census)	County Assembly Ward Population Quota
				1443	NGARA WEST	Ngara West sublocation of Nairobi County	9,771	26,628
				1444	PANGANI	Pangani sublocation of Nairobi County	37,062	26,628
				1445	ZIWANI/KAR IOKOR	Ziwani/Kariokor, Ngolofani/Bondeni and Majengo sublocation of Nairobi County	8,918	26,628
	Mathare (New)	290	193,416					
				1446	Mlango Kubwa	Mlango Kubwa sublocation of Nairobi County	20,463	26,628
				1447	Mabitini	Mabatini (4B and Githaturu)and mathare sublocations of Nairobi County	48,723	26,628
				1448	Huruma A	Huruma A (part) Sublocation of Nairobi county	36,248	26,628
				1449	Huruma B	Huruma B (part) Sublocation of Nairobi county	36,247	26,628
				1450	Kiamaiko	kiamiko sublocation of Nairobi County	33,824	26,628

CHAPTER SIX

PROPOSALS & WAYFORWARD

6.1 Introduction

The Independence Constitution of Kenya provided key criteria to guide the boundary delimitation process. These criteria guided all the boundary reviews that were done prior to the promulgation of the Constitution of Kenya 2010. The Current constitution in Article 89 puts in place the criteria supposed to be used in the delimitation of boundaries – from the first review and other delimitations that will follow later. Notably, the authority and criteria for delimitation of local authority electoral areas is the same as that of Constituencies.²

6.2 Methodology and criteria for boundary delimitation

In reviewing constituency and ward boundaries, the Constitution of Kenya 2010 requires the Commission to consult all interested parties.³ It is noted that in the first review of boundaries, as documented by IIBRC eight provincial visits were held with a total number of 106 public hearings where of 20,726 people attended. The objective of the public consultations was to collect views regarding to electoral and administrative boundaries. All stakeholders were requested to present to the Commission oral submissions or written submissions either as individuals or groups and the public invited to give presentations through scheduled public hearings in existing constituencies.

While recognizing the above task done by IIBRC, it is prudent to note that IEBC's role in the resolution of all issues arising from the first review will be limited to the provisions of Section 36 of IEBC Act, 2011, and Paragraph 3(2) and (3) of the Fifth Schedule of the Act. The IEBC through the presentation of the proposals herein, invites all stakeholders to present oral submissions either as individuals or groups. Further, the public is invited to give presentations through scheduled public hearings in existing constituencies.

6.3 Applicable Framework

In the first review done by IIBRC many of the submissions received offered suggestions on delimitation of both administrative and electoral boundaries. Whereas IEBC appreciates that administrative and electoral units were within the initial mandate of IIBRC, the emphasis in the

² As provided under the Local Government Act

³ Article 89(7) of the Constitution

consultations as a result of the first review will be on constitutional criterion. This will be in consideration of the criteria under Article 89 (5) of the Constitution. Thus, public submissions and petitions should be presented within three key limits;

- a) Geographical Features: For purposes of resolving issues arising from the first review focus is on patterns of human settlement; land use and road networks and land cover for communications (TV; mobile telephony). Also inclusive of equities in resource allocation, natural and water resources and national security.
- b) Community Interests: This is relating to the historical, political, economic and cultural ties existing in various parts of the country. As such areas of economic interest to the community and the existence of a favorable economic infrastructure (schools; hospitals; market centers); presence of harmonious co-existence between communities and political stability that also protects the rights of minorities and marginalized communities posit as boundary concerns.
- c) Means of Communication: Means of communication also considers roads networks, telecommunications (mobile and radio telephony) and postal and courier services.

All submissions should focus thereof on access to these services and infrastructure and the Commission in retrospect shall take into account views of the communities affected.

6.4 Work Plan

The work plan for the delimitation exercise is developed on the basis of the mandate provided under the fifth schedule to the IEBC Act 2011.

i. Collection, Analysis and presentation of data

Information and data collected having been interpreted and legally analyzed informs the delimitation exercise. This involves collection and analysis of population data based on the constitutional provisions. Literature review undertaken not only covers the relevant documents cited under the IEBC Act but also covers maps and archival data on boundaries and boundary delimitation in Kenya, including best practices.

ii. Field Visits

Public hearings provide a tool for gathering and compiling relevant information from the general public on matters of concern in delimitation. This will also offer immediate feedback on emerging issues on suggestions for boundary variations.

Field visits are organized to sensitise the general public and stakeholders on the mandate and responsibility of the IEBC and providing Kenyans and opportunity to contribute their views. These will be structured to clusters of a minimum of 6 to a maximum of 12 constituencies per public hearing based on vicinity of selected constituencies per county and conducted for a consecutive period that will be stipulated by the commission.

iii. Memorandum

Written submissions-memoranda will be presented to the IEBC by all interested parties, either individuals or groups seeking to have their views equally taken into consideration. These will be strictly based on the mandate of the IEBC and Constitutional criteria for resolution of issues arising from the first review.

iv. Analysis of data collected

Data from field visits and public hearings will be analysed against the constitutional provisions and in relation to constituency and community groupings on community interest, geographical features and means of communication. Analytical tools-ICT and GIS and qualitative methods will be used for the purposes of developing a just and considerate decision for all the electorates.

6.5 Communications to the public

The most appropriate medium for communication will be identified and employed by the Commission to reach the stakeholders and general public. And to achieve optimum results, it is expected, through voter education; that the general public will be equipped with the requisite knowledge on the process of resolving issues arising from the first review to enable them submit their views against the constitutional provisions. Stakeholder, consultation will focus on key principles in the public and private sector and the strategy may be further supplemented by interactive media briefings.